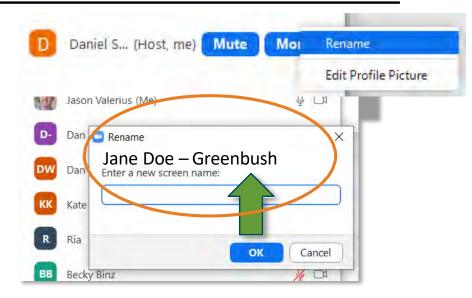

WHILE YOU ARE WAITING FOR THE MEETING TO START

- Check to see your name is correct.
 - The name must match the name you used to register for this meeting.
 - You can edit it if needed



Meeting Logistics

- All participants should remain muted during the presentation. Please only unmute if called on.
- Please use the "Raise Hand" button if you have a question. We will take questions during discussion sessions.
- This meeting will be recorded and available online to view later.



DISCLAIMER

This meeting is being recorded.

It is a public record subject to disclosure.

By continuing to be in the meeting, you are consenting to being recorded and consenting to this record being released to public record requestors.



SYCAMORE PARK MASTER PLANNING UPDATE EFFORT



Public Meeting #2 Zoom Meeting 02/27/2023

INTRODUCTION

Adam Kaniewski, City of Madison Parks Division Landscape Architect Corey Stelljes, City of Madison Parks Division Civil Engineer



WELCOME

Thanks for coming, we're looking forward to working with you to update the Master Plan for Sycamore Park! We want to hear your thoughts and ideas, so to make sure everyone has an equal chance to speak...

- We address all comments/questions during discussion periods and at the end of the presentation.
- No disparaging remarks about others' comments.
- If you are not comfortable speaking tonight, please call or email



TONIGHT'S GOALS

What are we talking about?
Park Classifications
Introduction to master planning process

What is there now?
Review of existing park uses and history

Draft Master Plan Presentation Public Input

Now what?
Gathering public input/comments, preparing draft plan(s), follow-up public information meeting





PARK CLASSIFICATIONS

Community Park (Sycamore Park)

Typically greater than 20 acres, these parks serve a broader purpose than a neighborhood park. They focus on meeting community-based recreation needs, as well as preserving unique landscapes and open spaces.

Neighborhood Park

Greater than 5 acres, neighborhood parks remain the basic unit of the park system. These parks serve as the recreational and social focus of the neighborhood.

Mini Park

Fewer than 5 acres and used to address limited, isolated, or unique recreational needs.



MASTER PLANNING

What is it?

- •Dynamic long-term planning document that provides a framework for future park development and improvements.
- •Establish the general location recommendations for desired amenities and resource protection.
- •The identified improvements are often implemented in phases, with each phase requiring further design development and public engagement before construction.

Questions answered by a master plan: What is going to happen, where-ish, when-ish, and about how much will it cost?

A 10,000 foot view!





MASTER PLANNING

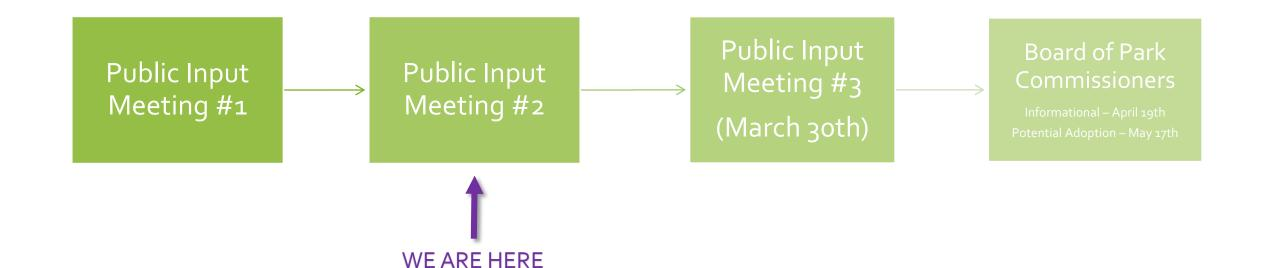
A master plan does NOT:

- Specify specific materials or finishes
- Designate exact locations
- Include a planting plan or tree management plan
- Contain construction drawings (which include information like dimensions, colors, products, quality requirements, etc.)

Questions NOT answered by a master plan: Who is going to build it, when (exact date), and how much will it really cost?



MASTER PLAN PROCESS







Landfill History

1961

City of Madison acquires property

1972-1977 Landfill Operations

1990-1991

Expansion via park land dedication from Prentice Prairie Plat and Ridgewood Plat

1991-Present Park development

1972-1977 Landfill operations (1,100,000 cubic yards of waste)

1977 Landfill capped and groundwater monitoring network installed

1990-1998 Expansion of remediation systems

1998 Rebuilt cap Dog park fencing installed



THROUGH THE YEARS...

1937 1955 1968



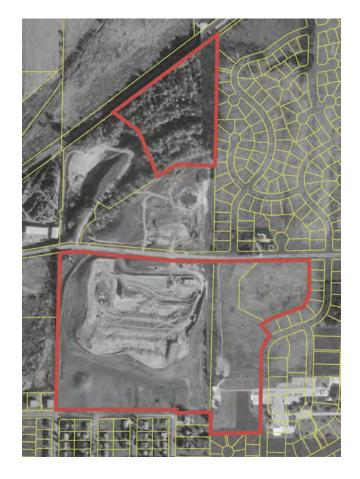






THROUGH THE YEARS...

1974 1976 1987









THROUGH THE YEARS...

1995 2005 2017







EXISTING CONDITIONS

- Aerial
- Existing Uses
- Topography
- Landfill
- Surrounding Area Park Amenities











LEGEND SYCAMORE AVE CLEANOUT **₩** 0P28 CONSTRUCTE UNE GP11 CONTROL POINT GP45 👺 MWHEE (A) EDGE OF WASTE EDGE OF CAP SANITARY SEWER DOG PARK FENCE SYCAMORE LANDFILL GPM 4 NOTES MW14B LFG-15, LFG-F CP15 ₩ OF10 S CM7 TITLE **⊕** GP21 PROJECT PLAYBROUND BAKE PATH MW/SB

OW OPS7

845 6735-663

345 ST35-006

MAPLA.

(MAZIB

NAKOOSA TRL

AP XIP2O

LEACHATE MANHOLE LEACHATE EXTRACTION WELL LEACHATE HEAD WELL SANITARY SEWER MANHOLE WATER TABLE MONITORING WELL PIEZOMETER MONITORING WELL PRESBURE BENSOR MANHOLE ELECTRICAL SERVICE ENTRANCE LANDFILL GAS EXTRACTION SYSTEM VALVE LANDFILL GAS PERIMETER EXTRACTION WELL GAS PROBE (GRAY PROBES NOT SAMPLED WEEKLY) INTERIOR LANDFILL GAS EXTRACTION HEADER PERIMETER LANDFILL GAS PERFORATED PIPE TRENCH PERIMETER LANDFILL GAS EXTRACTION HEADER LEACAHTE EXTRACTION CONVEYANCE LINES LEACHATE ELECTRICAL LINES 1. SITE IS LOCATED IN SW 1/4 OF SECTION 34, TBN, R10E, CITY OF MADISON, DANE COUNTY, WISCONSIN 2. ABANDONED FEATURES ARE NOT SHOWN 3. ALL GROUNDWATER MONITORING WELLS ARE NOT SHOWN. 4. 1/4-TURN VALVES: LFG-8, LFG-9, LFG-11, LFG-12, LFG-13, 5. 9-TURN VALVES: ALL OTHER VALVES B. THE COMBUSTOR AND FENCING WAS REMOVED IN 2010. SCALE: 1" = 150" 75' FIGURE 2 GAS AND LEACHATE SYSTEM OVERVIEW SYCAMORE LANDFILL 2010 BASEMAP DRAWN BY: WAR CHECKED BY: BLB REVISED: 01/30/2011 FILE: MADESIGNALANDFILLYBASE MAPISYD BASEMAP. DON CITY-COUNTY BUILDING, ROOM 115

PIOMARTIN LUTHER KING, JR. BLVD

MACISON, WISCONEIN 53710 PHONE: 808-208-4751

SURROUNDING AREA PARK AMENITIES

Reindahl Park

- Shelter/Restrooms
- Full Basketball Court
- 8 Tennis Courts
- Playground
- Play Fields
- Splash Pad
- Community Gardens

Mayfair Park

- Full Basketball Court
- Playground
- Backstop/Play Field
- Sun Shelter

Surrounding Park Areas

Reindahl Park — 90 acres

Mayfair Park — 3 acres

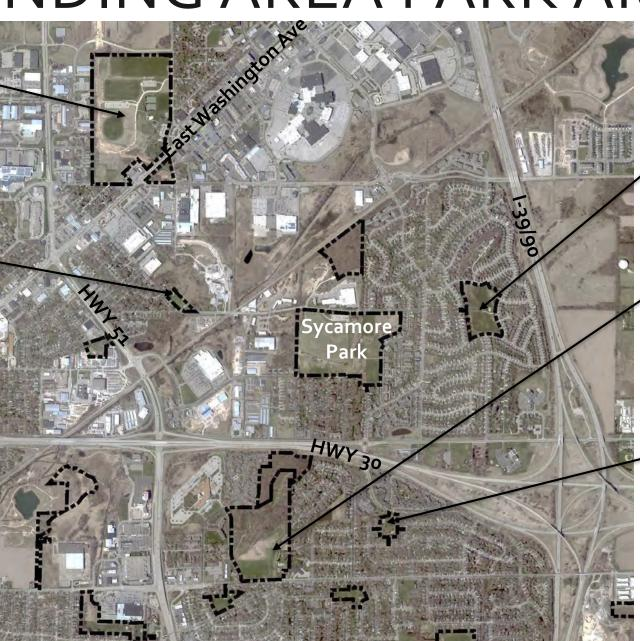
Glacier Hill Park — 15.5 acres

Hiestand Park and Woods — 58 acres

Honeysuckle Park — 4 acres

Sycamore Park - 71 acres

Total 241.5 acres



Glacier Hill Park

- Full Basketball Court
- Playground
- Sun Shelter
- Play Fields

Hiestand Park and Woods

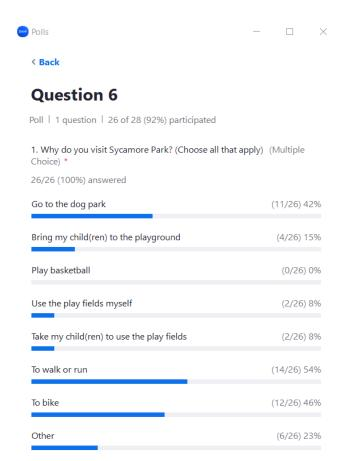
- Disc Golf Course
- Full Basketball Court
- Playground
- Sun Shelter
- Play Fields/Backstops
- Wooded Area Trails

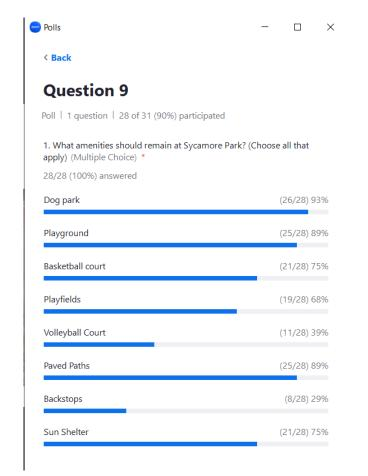
Honeysuckle Park

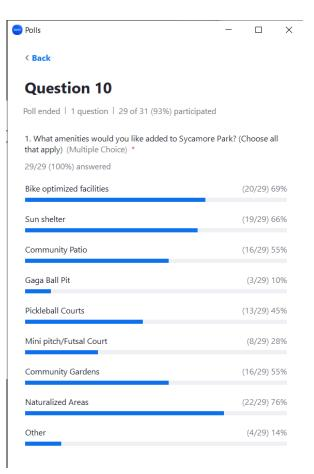
- Full Basketball Court
- Playground
- Play Fields/Backstops

MEETING #1 SUMMARY











MEETING #1 SUMMARY

Additional Comments

- Would like lighting along the path and dog park
- Support for pump track and mountain biking trails, including the north wooded area
- Would like restroom facilities and water access
- •Dog Park would like shade, wind block, better trails
- •Issues with drainage on path along the east side of the dog park
- Possible connection of wooded area to south of Sycamore Park
- •Would like fencing on north side of wooded area along the railroad tracks

SUN SHELTER







SHELTER BUILDING



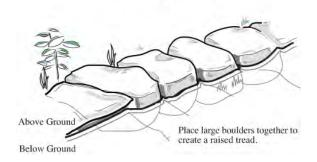
MADISON BICYCLE ADVENTURE TRAIL NETWORK PLAN (MADBAT)

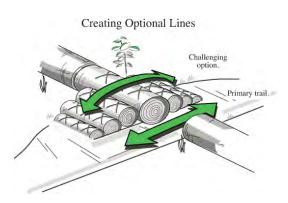
- play MADISON PARKS
- •Plan for a citywide system of multi-use, bike optimized, off-road trails.
- Sycamore Park identified as suitable site for Bike Optimized Facilities
 - Potential facilities include Singletrack Trails, Skills Development Features, and a Pump Track

Singletrack Bike Trails

Singletrack has a width that varies from just a little wider than your shoulders on up to a track that's just wide enough for two bikes to pass. Many singletrack trails are open to one-way travel and wind their way through the best terrain that the landscape offers. Some singletrack trails also offer challenge elements as seen below.

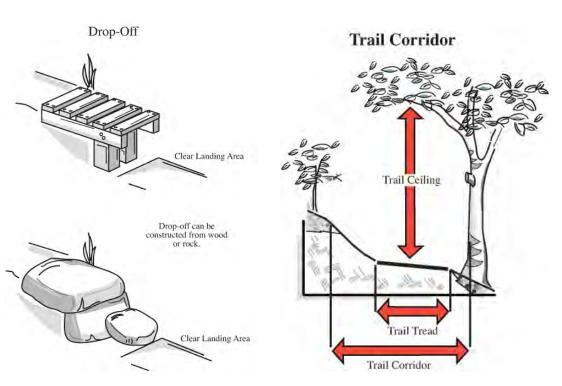














Pump Track and Skills Track

Photos of Aldo Leopold Park









DRAFT MASTER PLAN

Sycamore Park Master Plan

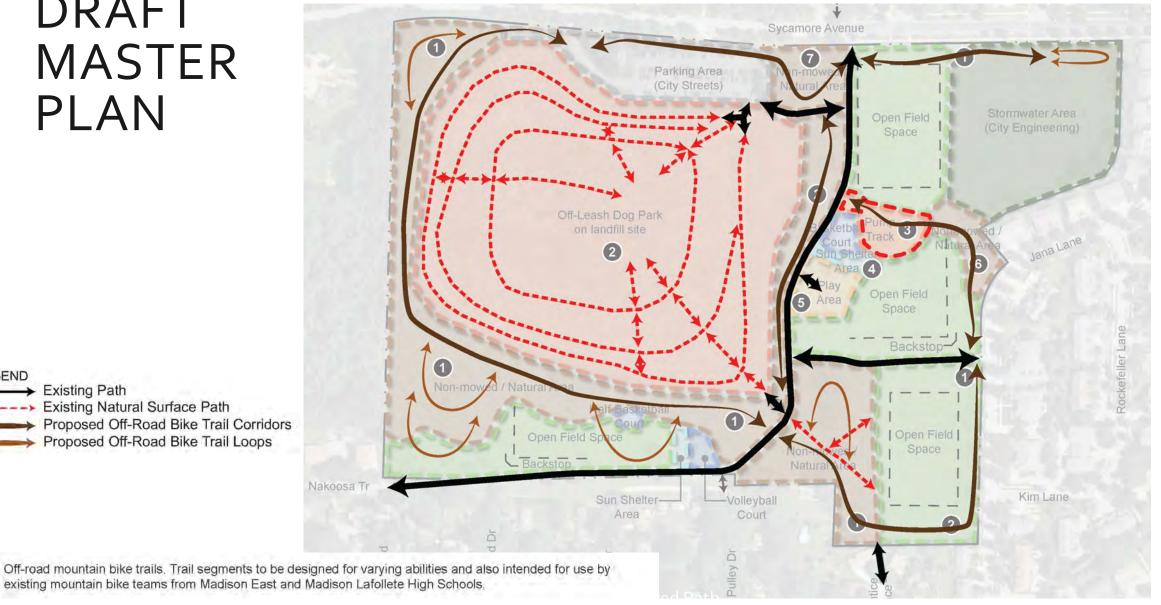
List of Master Plan Improvements

- Off-road mountain bike trails. Trail segments to be designed for varying abilities and also intended for use by existing mountain bike teams from Madison East and Madison Lafollete High Schools.
- Improvements to existing dog park including trail stabilization, add seperated entrance to small dog area, add dual gate entrance to existing entrance in southeast corner, and add lighting focused on entrance area.
- 3 Area for asphalt pump track.
- Area for new sun shelter including new accessible path from main bike/pedestrian path.
- 5 Drainage improvements for section of path adjacent to playground and basketball court.
- 6 Non-mowed / naturalized area with native grasses and forbs.
- Non-mowed / naturalized area with native grasses and forbs.
- Evaluate existing social trails and build purpose-built hiking trails and mountain biking trails. Develop a management plan for the woodlands.
- Create a trail connection from Sycamore Ave. to the woodland parcel.
- 10 Improve access and signage to woodlands from N Thompson Drive.
- 11 New prototype shelter including to include restrooms and covered picnic area.




DRAFT **MASTER PLAN**

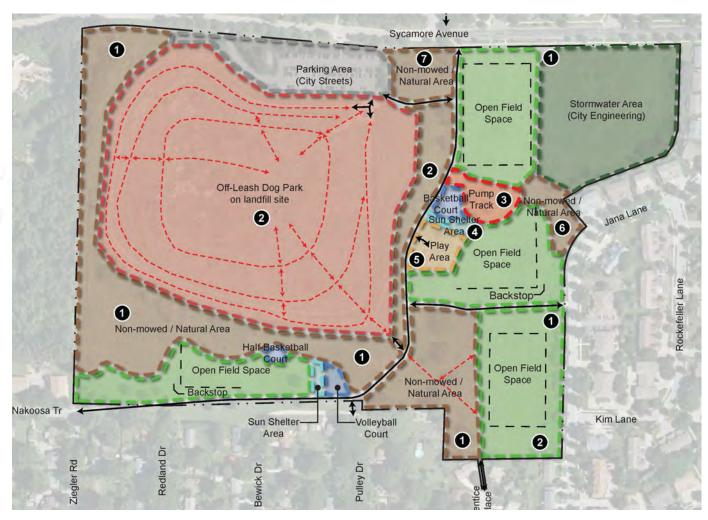
LEGEND **Existing Path** Existing Natural Surface Path Proposed Off-Road Bike Trail Corridors Proposed Off-Road Bike Trail Loops



DRAFT MASTER PLAN (SOUTH)

- Off-road mountain bike trails. Trail segments to be designed for varying abilities and also intended for use by existing mountain bike teams from Madison East and Madison Lafollete High Schools.
- Improvements to existing dog park including trail stabilization, add seperated entrance to small dog area, add dual gate entrance to existing entrance in southeast corner, and add lighting focused on entrance area.
- 3 Area for asphalt pump track.
- Area for new sun shelter including new accessible path from main bike/pedestrian path.
- 5 Drainage improvements for section of path adjacent to playground and basketball court.
- 6 Non-mowed / naturalized area with native grasses and forbs.
- Non-mowed / naturalized area with native grasses and forbs.






DRAFT MASTER PLAN (NORTH)

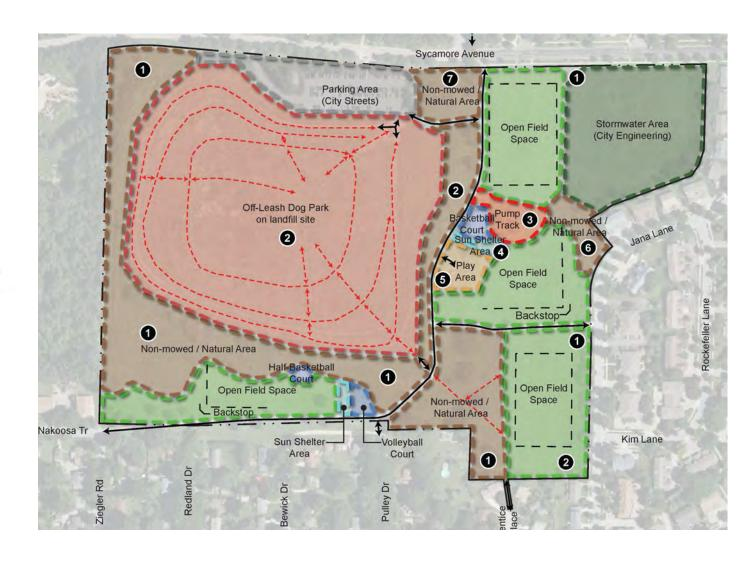
- 8 Evaluate existing social trails and build purpose-built hiking trails and mountain biking trails. Develop a management plan for the woodlands.
- 9 Create a trail connection from Sycamore Ave. to the woodland parcel.
- 10 Improve access and signage to woodlands from N Thompson Drive.



DRAFT MASTER PLAN (SOUTH)

11 New prototype shelter including to include restrooms and covered picnic area.





PUBLIC INPUT LISTENING PERIOD



NEXT STEPS

- Gathering public input
 - Be sure to contact us with comments
 - Madison Parks will analyze public input and site conditions
 - What do residents want and what can the site provide?
- Public Input Meeting #3
 - March 30th Virtual via Zoom
 - A revised draft master plan will be presented for public review!





COMMENTS?

CONTACT US:

ADAM KANIEWSKI

OFFICE: (608) 261-4281

EMAIL: AKANIEWSKI@CITYOFMADISON.COM

