CAMAR PARK MASTER PLAN & NORTH STAR PARK EXPANSION

Public Meeting #1

INTRODUCTION

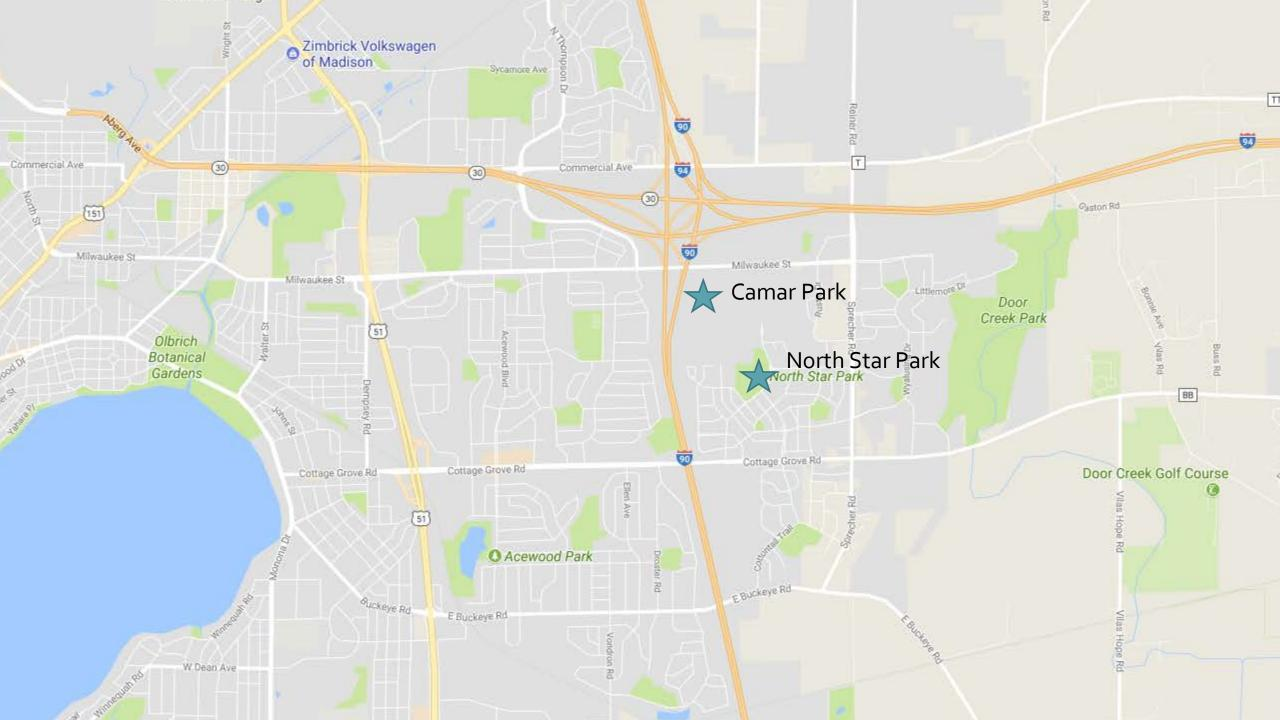
Kate Kane, City of Madison Parks Division
Sarah Lerner, City of Madison Parks Division

WHAT IS A MASTER PLAN?

- Guides the development of park facilities in the plan.
- Based on neighborhood input.
- Subject to public review.
- Approved by the Board of Park Commissioners.

TONIGHT'S GOALS

- Introduce the projects
- Discuss typical park facilities
- The big picture!
- Hear your values and vision for the future park areas
- DESIGN YOUR OWN PARK!





HISTORY

- North Star Park 23.6 acres
 - 2002 Grandview Commons Outlot 10 20.5 acres
 - 02014 North Addition to Grandview Commons Outlot 43 4.7 acres
- Camar Park
 - 02014- North Addition to Grandview Commons Outlot 46 3.47 acres

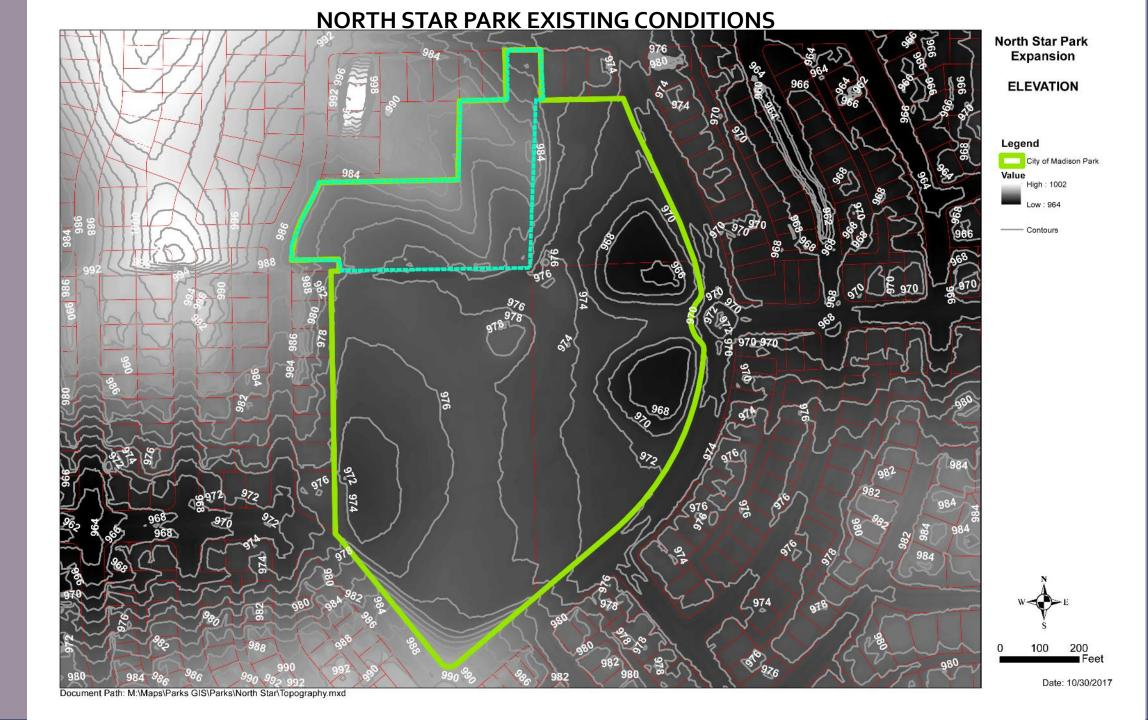
EXISTING CONDITIONS

North Star Park and Camar Park

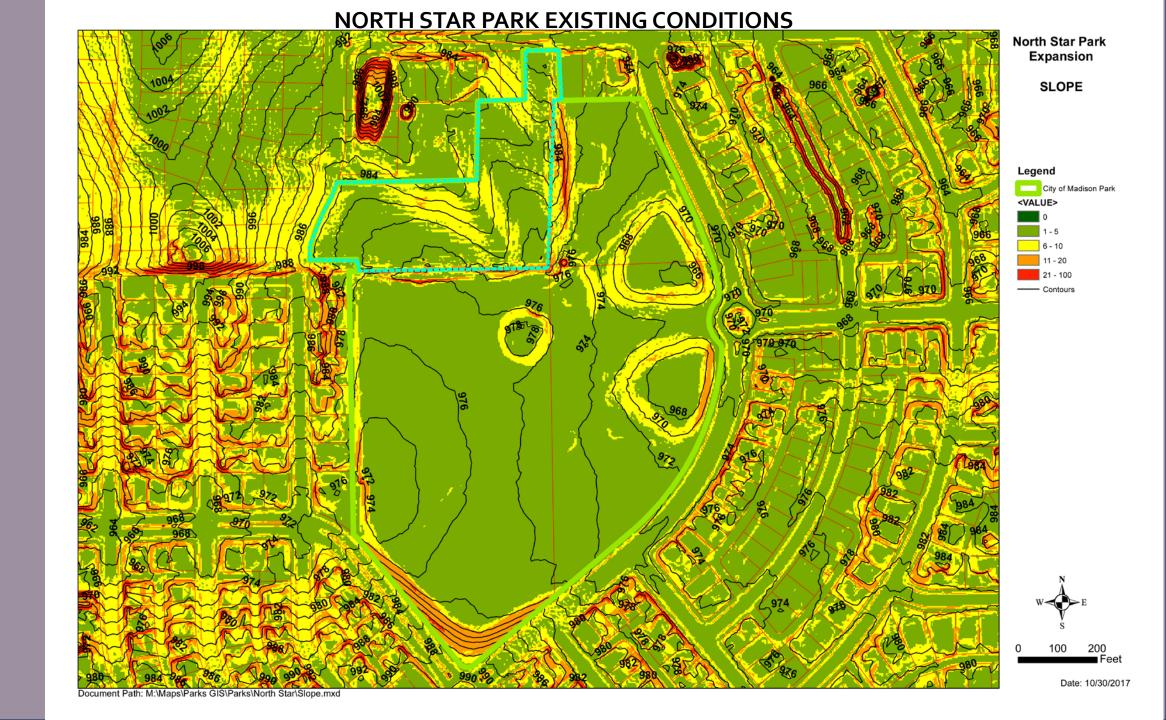
- Photos
- Topography and Slope
- Existing Vegetation
- Context
- Adjacent Parks
- Neighborhood Development Plan







S L O P











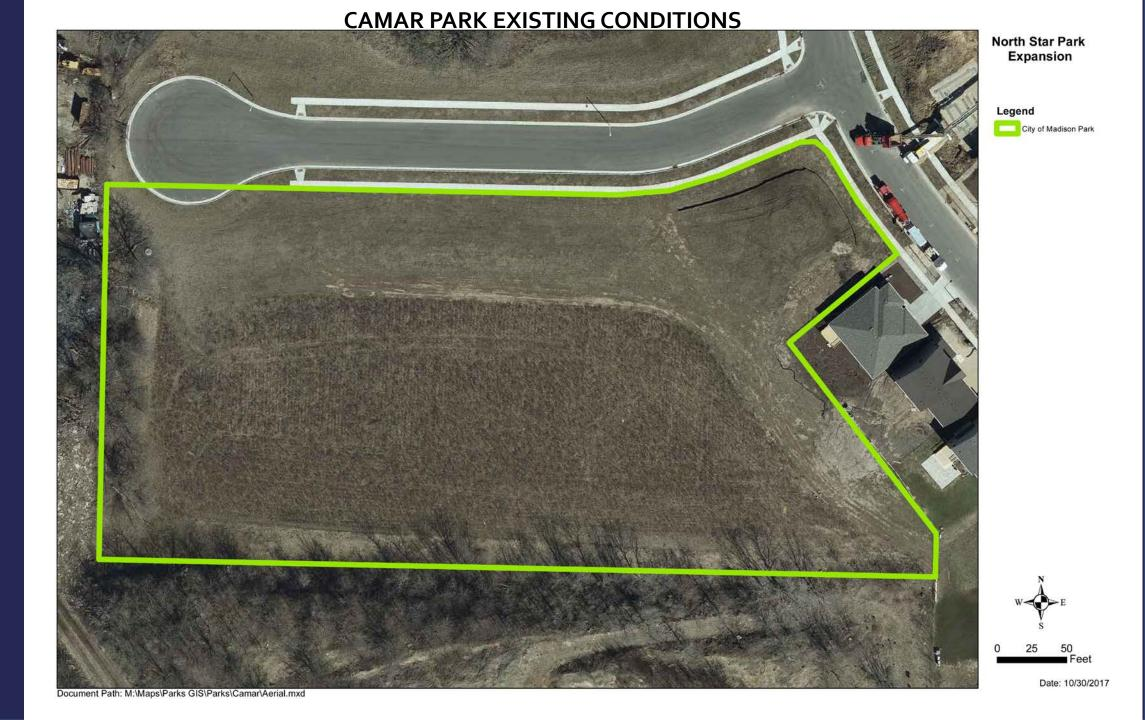
NORTH STAR PARK EXPANSION

Primarily forbs and grasses Wooded edge being evaluated by Tree Health Management



NORTH STAR PARK EXPANSION



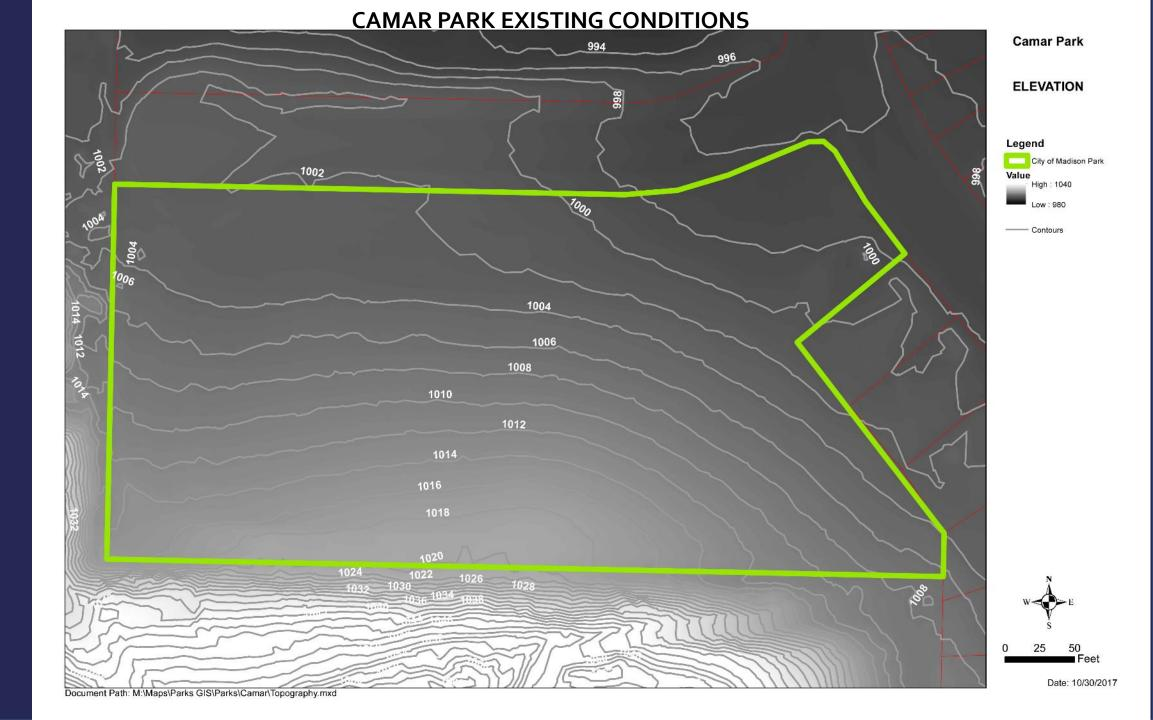


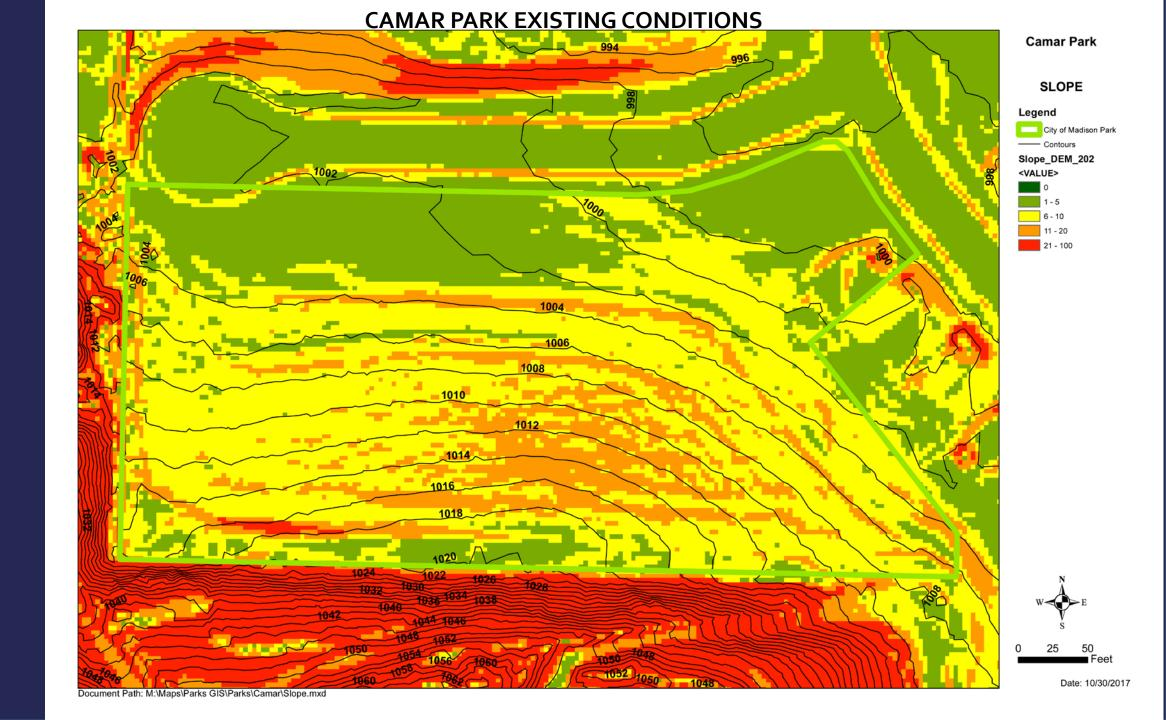


CAMAR PARK



CAMAR PARK





N

 Mix of forbs and grasses – a small line of trees (primarily Boxelder) at far western edge of park

- Majority of parcel is currently brush or flail mowed
- Opportunity to bring in many more trees at this location



CAMAR PARK

CONTEXT AND DEMOGRAPHICS

- Context
 - Adjacent Parks
 - 2. Neighborhood Plan
- 2. Demographics
 - 1. # of People < 17
 - 2. # of People 18-65
 - 3. # of People 65+



CAMAR PARK & NORTH STAR PARK ADJACENT PARKS

Legend

City of Madison Park



0 300 600 Feet

Date: 11/6/2017

NEIGHBORHOOD TOWN **DEVELOPMENT PLAN** CENTER DR Town Center Legend MMSD Schools City of Madison Park MILWAUKEE ST DRISCOLL DR LandUSE Community Mixed Use CONNOR CT Reston Employment JACKSON Heights Park RADFORD DR QUARRY L Housing Mix 1 (0-8 du/ac) MISTY BRIDGE RD Camar Park Housing Mix 2 (9-20 du/ac) CARLTON DR STONEY OAK LN BROAD CREEK Institutional LYDA WOODSLN Park CALDERA ST Regional Mixed Use Stormwater and Other Open Space SATURN DR Utilities WYALUSING DR HOPEWELL DR 코 JUBILEE CARTER MOON PASS North Star Park SEVEN PINES AVE DOMINION DR Dominion Park VICKSBURG RD McClellan Park CT Document Path: M:\Maps\Parks GIS\Parks\North Star\Context.mxd

SPRECHER

<all other values>

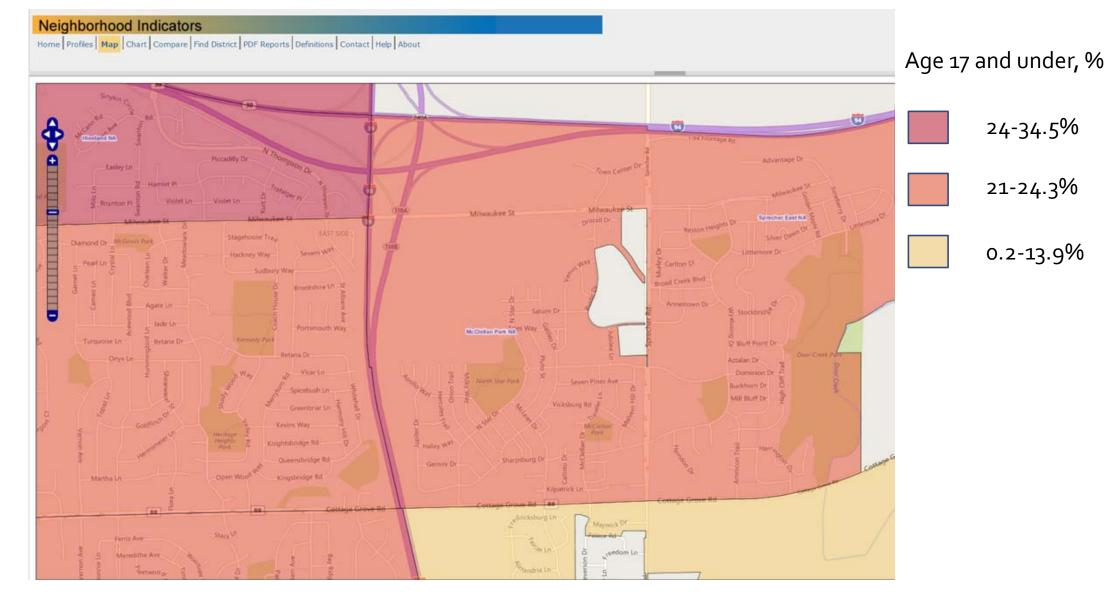
Housing Mix 3 (21-40 du/ac)

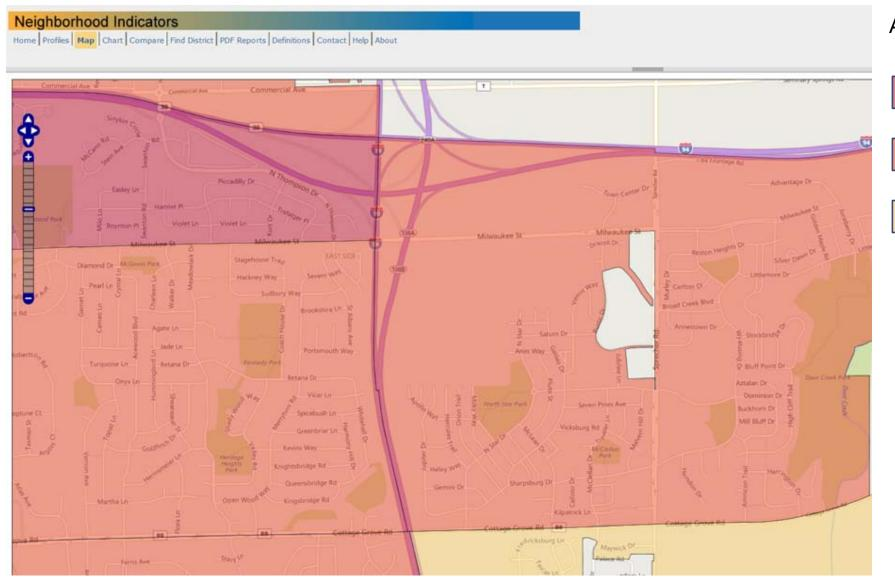
Neighborhood Retail and Service

300 600

Feet Date: 10/30/2017

Industrial



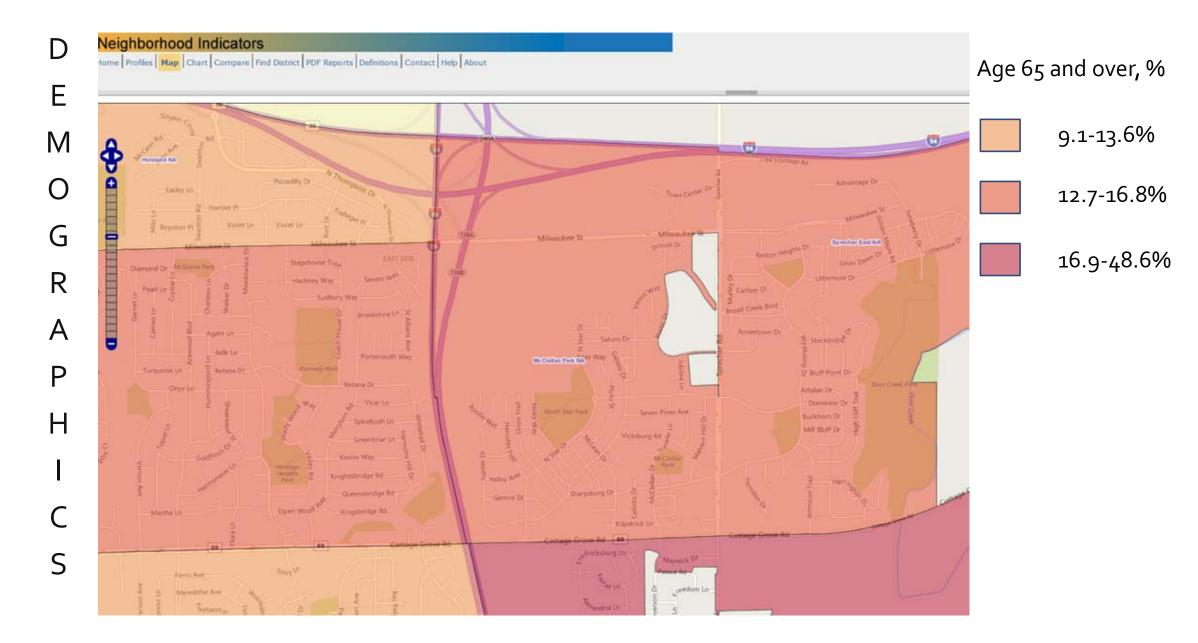


Ages 18-65, %

30.6-46.9%

25.4-30.5%

15.7-22.4%



CITY OF MADISON PARK TYPICAL NEIGHBORHOOD PARK AMENITIES

- Playground
- Basketball Courts
- Softball/Baseball Backstop
- Sun Shelter
- Open Fields for Soccer/Frisbee/Catch/Etc.
- •Trails
- Site Furnishings (Benches, Signage, Trash Bins)



UNIQUE NEIGHBORHOOD PARK AMENITIES

- Fenced Off-Leash Dog Park
- Mountain Bike Trails
- Community Gardens (Managed by Community GroundWorks)
- Edible Landscaping
- Hiking Trails
- Volleyball
- Tennis Courts
- Prairie Restorations

Clickers – Real Time Polling

- •Push orange button to turn on
- •When poll is opened, choose response with A-E buttons
- •Display will show a "V" when your response is received
- •You can change your answer until the poll closes



Troubleshooting:

- •Display says "Closed" Poll is closed
- •Clicker isn't working Push power button to turn off; turn on again
- •Clicker still isn't working push and hold power button for two seconds, then press A twice to reconnect to receiver.
- •Clickers turn off after 10 minutes; Push power button to turn back on.





How long have you lived in the neighborhood?



- A. A few months.
- B. Over a year.
- C. A few years.
- D. I don't live in the neighborhood.



Why do you typically visit parks?



- A. To walk or view nature.
- B. To play a game or participate in a field sport.
- C. To take my child(ren) to a playground.
- D. To go to an event or festival.
- E. Other

Display indicates your response is received

Multiple Choice Response Buttons

Power Button

How do you get to the park you most frequent?



- A. Walk
- B. Bike
- C. Drive
- D. Public Transportation
- E. Other





What do you feel is most lacking in your community open spaces?



- A. Places to walk or bike for exercise.
- B. Places for children to play.
- C. Places to picnic and have gatherings.
- D. Places to grow and eat local food.
- E. Other



What would be your most desired amenity at NORTH STAR park?



- A. Place for sports and games.
- B. A place for sledding
- C. Hiking trails and place for nature
- D. Place for me to take my dog off leash.
- E. Other



What would be your most desired amenity at CAMAR park?



- A. Place for sports and games.
- B. A place for sledding
- C. Hiking trails and place for nature
- D. Place for me to take my dog off leash.
- E. Other

DESIGNYOUR PARK!

- 1. Work in a group for 20 minutes.
- 2. Share ideas.



TAKE THE SURVEY!

1. A survey will be mailed to you and will be available online in the next few weeks.



NEXT STEPS, STAY CONNECTED!

CAMAR PARK MASTER PLAN & NORTHSTAR PARK EXPANSION

www.cityofmadison.com/parks/projects/

Twitter: @playmadison

Facebook: Madison Parks, @cityofmadisonparks

Project Contacts.

Sarah Lerner (North Star Park)

(608) 261-4281

slerner@cityofmadison.com

Kate Kane (Camar Park) (608) 261-9671 kkane@cityofmadison.com



THANK YOU!

