Madison East-West Bus Rapid Transit (BRT) Project Development

Mineral Point & Whitney Way Center Running

Virtual | December 3, 2020 | 6:00-8:00 PM



Zoom Meeting Protocols

- Turn off video to preserve bandwidth.
- Stay on mute during the presentation
- To ask questions during the presentation, use the Q&A function
- To ask questions at the end of the presentation, click Participants and select Raise Hand.
- Introduce yourself before speaking.
- Once your question is addressed, lower your hand.
- If you called into the meeting, use *9 to raise and lower your hand.

Tonight's Agenda

- 1. Welcome from Alders
- 2. Introductions
- 3. Review Locally Preferred Alternative (LPA)
- 4. Overview Project Development
- 5. Refinements Mineral Point & Whitney Way Center Running
- 6. Questions?



Introductions | City Staff

Tom Lynch, Director of Transportation Justin Stuehrenberg, General Manager, Metro Transit David Trowbridge, City of Madison Mike Cechvala, City of Madison Mick Rusch, Metro Transit

Introductions | Consultant Team

AECOM – Project Lead

Strand – Engineering

Urban Assets – Community Engagement

CTG – Operations

Toole Design – Multi-Modal Transportation

SRF Consulting -- Environmental

Commonweath Heritage Group – Historic Preservation

ZebraDog – Branding

Locally Preferred Alternative Review

Bus Rapid Transit – Reminder

- Direct routes and fewer stops
- Frequent, all-day service (every 10-15 minutes)
- Bus-only lanes where feasible
- Transit signal priority
- Off-board fare payment
- Branded stations and buses

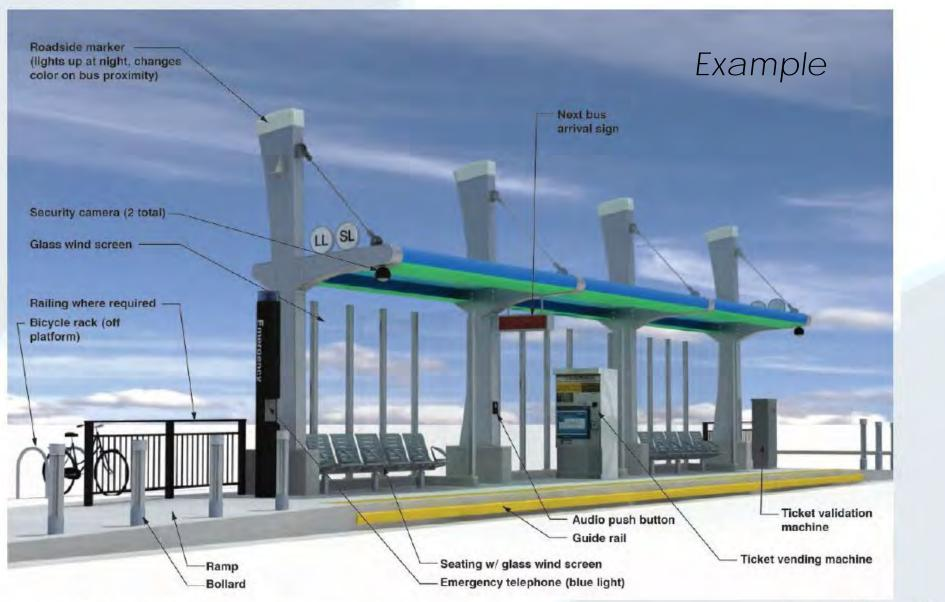


Benefits of BRT

- Improved mobility
- Future growth and development
- Improved access to employment and education
- Increased quality of life
- More sustainable community

www.madisonbrt.com	
1. DEDICATED LANES Options range from BRT in mixed traffic to dedicated side or center lane.	2. STATIONS Stations will include fare ticketing machines, covered-waiting areas, level boarding, and real-time transit information.
Security and safety will be increased through lighting or monitoring features.	Dedicated lanes give buses uninterrupted travel. Dedicated lanes give subset of the subset of the su
3. VEHICLES BRT vehicles may be 40' or 60' long to accommodate more riders, and include fea like multi-door boarding and interior bike	
Making the shift to BRT buses helps reduce vehi emissions and pollutants. Options for alternative buses can also increase environmental sustainabi	fuel collection, reducing
 INTELLIGENT TRANSPORTATION 3 Technology is used to help improve system operation and passenger experience, inclu- transit priority at intersections, real-time a information, and safety enhancements. 	ding BRT routes are designed to
Sophisticated traffic signal management can minimize delays by extending green signals for buses approaching an intersection.	schedules to meet rider demand.
service	quency bus minimizes er wait-time. BRT systems gener: permanent jobs in operations.
7. BRANDING Unique name, color scheme, logo or other visual identifiers to differentiate BRT service from existing bus service.	platforms and Planning Stu
	tional doorways

BRT Station Components

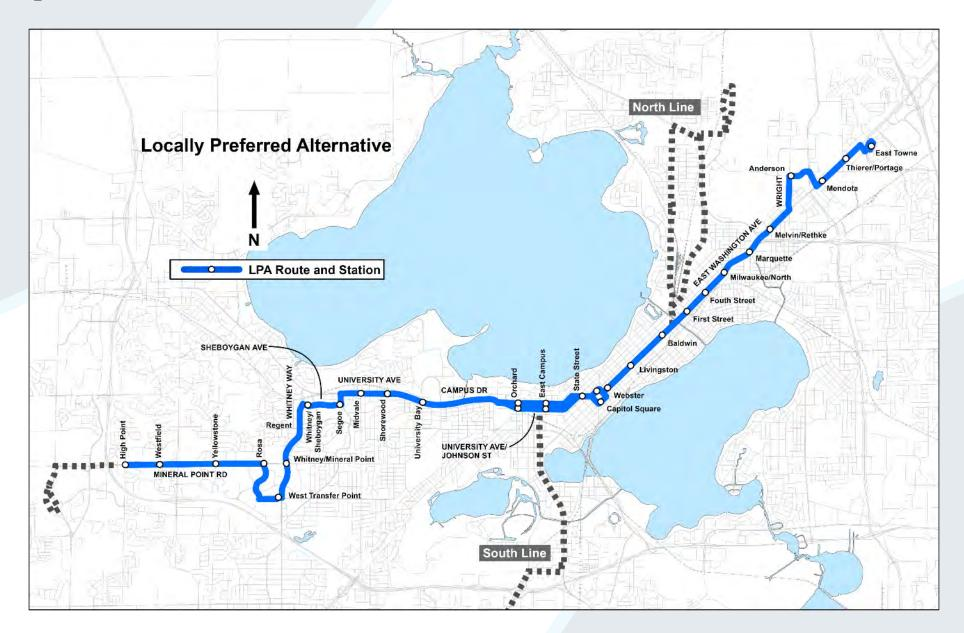




Adopted LPA - System Overview

- 15.5 Miles
- 27 stations
- Service from 5 am to 12 am weekdays and 7 am 11 pm weekends
- A bus every 5 to 15 minutes weekdays and 15 to 30 minutes weekends
- Approximately 83,000 residents within a half-mile of the station areas
- Approximately 110,000 jobs within a half-mile of station areas

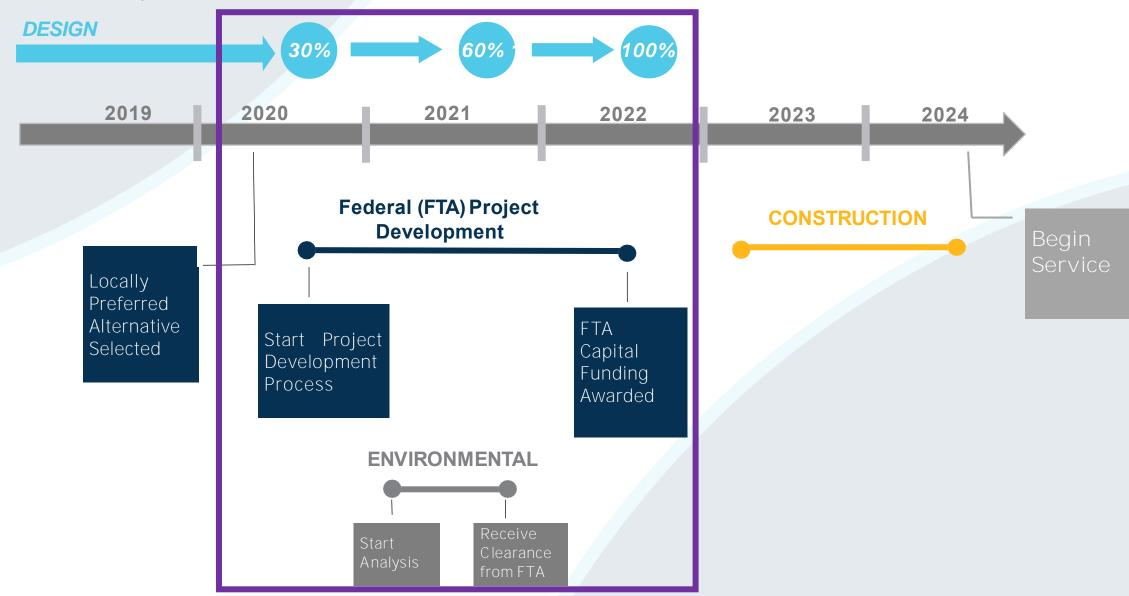
Adopted LPA Routes and Station Locations



Project Development Overview

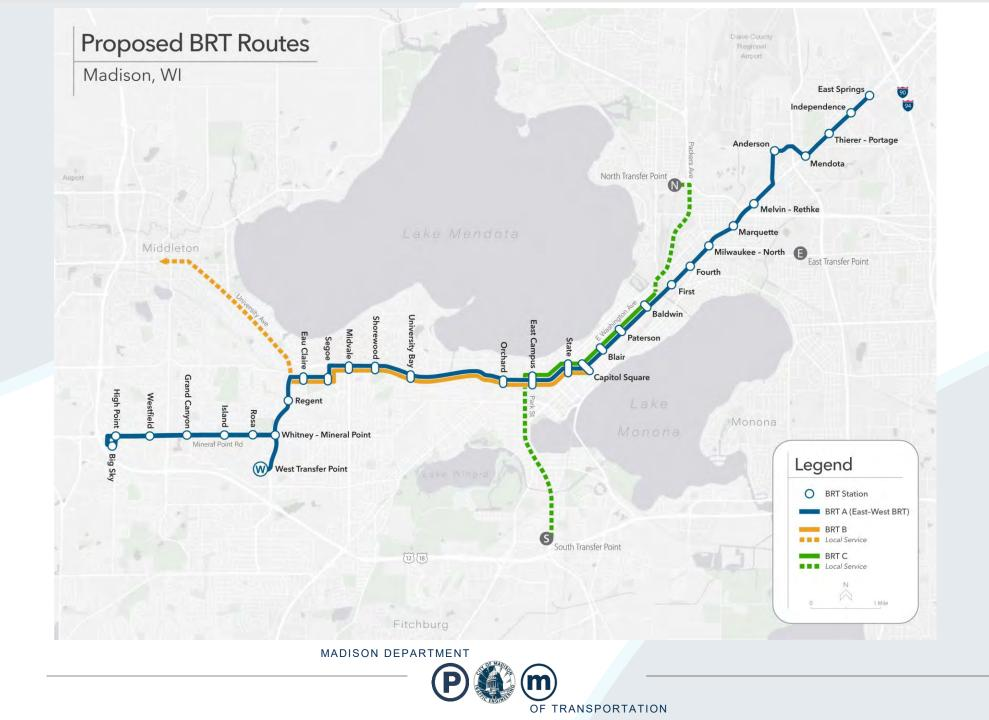
BRT Timeline

Project Development



Goals of Project Development

- Refine routes and station locations
- Detailed design and engineering for routes and stations
- Complete the environmental review process (NEPA)
- Work with the community and build support
- Secure third party agreements and right of way
- Finalize local funding sources
- Secure FTA Small Starts funding



Impact of BRT on Transit Service

- North and South transfer points service improved from every 30 minutes to every 15 minutes
- Improve system capacity by providing 5 minute service in Downtown
- System primed for future North South BRT implementation

Proposed Refinements Mineral Point & Whitney Way Center Running

Proposed LPA Refinements

- 1. Center running Mineral Point & Whitney Way
- 2. Rosa Road extension
- 3. Mendota Street Option
- 4. Revised East Terminal
- 5. Revised station locations



Center Running BRT



MADISON DEPARTMENT



Side Running





Center Running

- More consistent travel times
- Little to no conflicts with turning vehicles and bikes
- Bus lane is not blocked by delivery vehicles
- Cost savings of one two-sided station instead of two stations
- Fewer right-of-way and utility issues
- Better look and feel for passengers



Cities with Center Running BRT

- Eugene, OR
- San Bernardino, CA
- Oakland, CA
- Provo, UT
- Salt Lake City, UT

- Las Vegas, NV
- Albuquerque, NM
- Cleveland, OH
- Indianapolis, IN
- Orlando, FL



Eugene, OR

OF

EMX EUGENE STATION

Photo: ITDP

STATISTICS.

Cast

6105

Indianapolis

https://twitter.com/jahorne/status/133880380095z328197/photo/4

Flickr user wyliepoon

https://www.bloomhorg.com/powo/orticles/2014_05_05/the_importance_of_rupping_true_brt_through_downtowp

INE

RIA

\$ 170

EH.

Cleveland



- All stations are at traffic signal controlled intersections
- Users have cross the street the same number of times in all scenarios
- Median platforms are wide enough to accommodate many riders
- Emergency vehicles are allowed to use the bus lanes and turn at any intersection

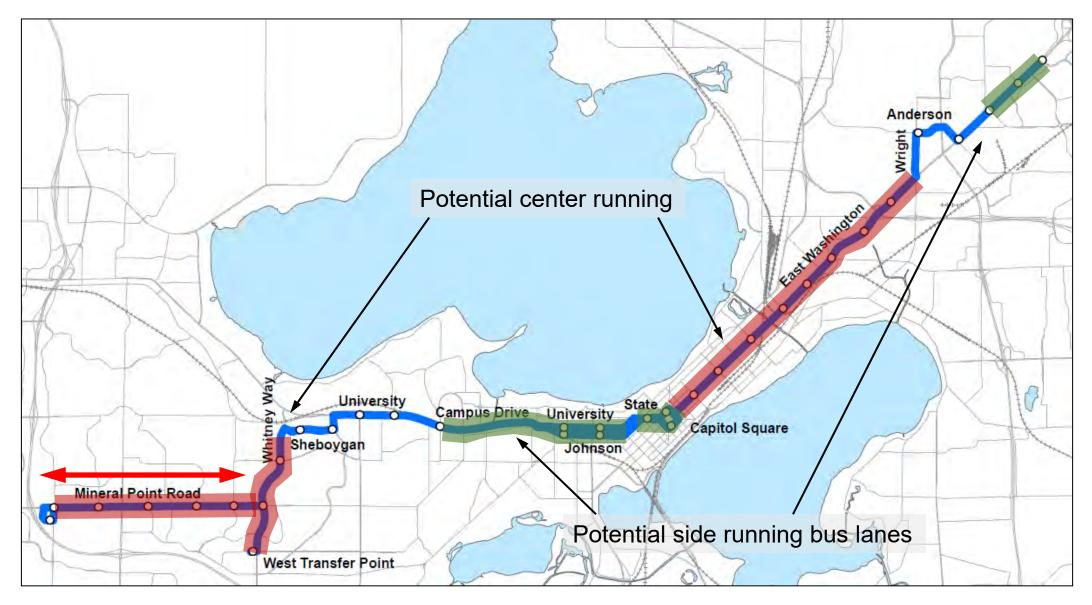


Mineral Point and Whitney Way



CTH MS

Mineral Point Road



Mineral Point Road

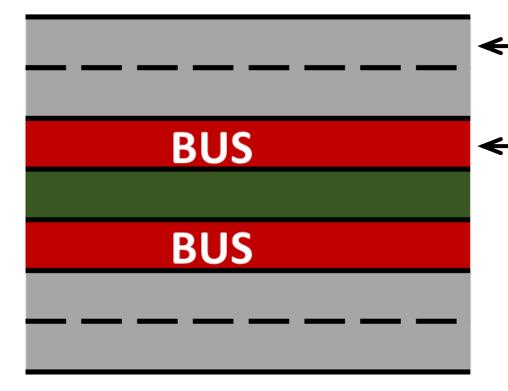




Proposed Cross Section – Mineral Point



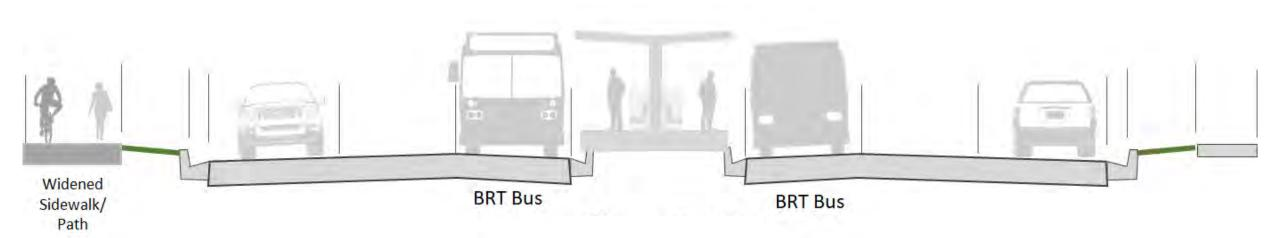




— Existing right lane converted to general purpose

Existing left lane converted to bus only

Proposed Cross Section – Mineral Point

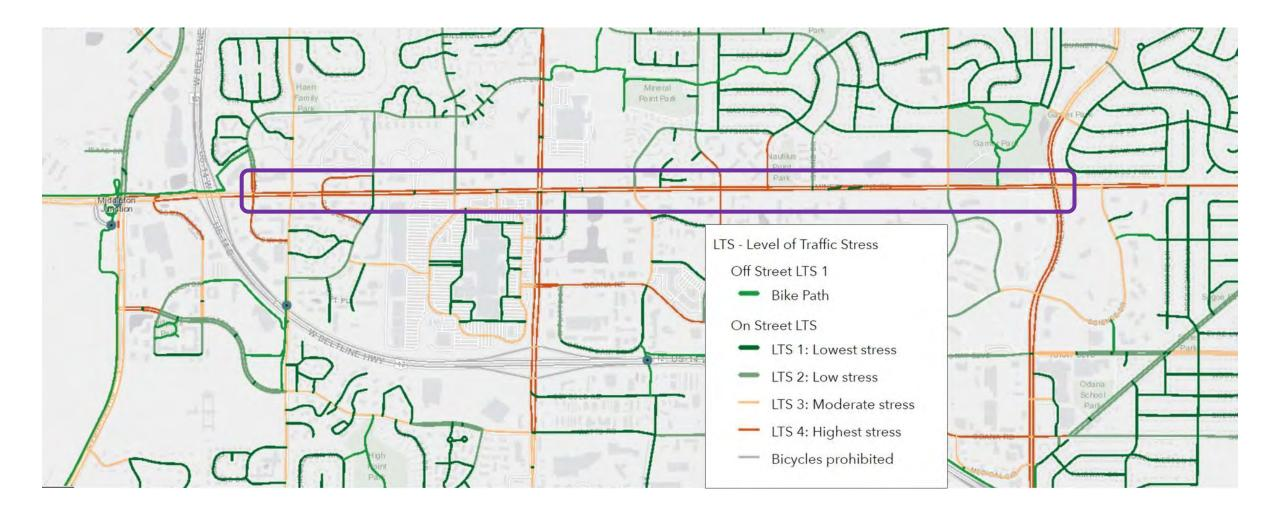


Considerations

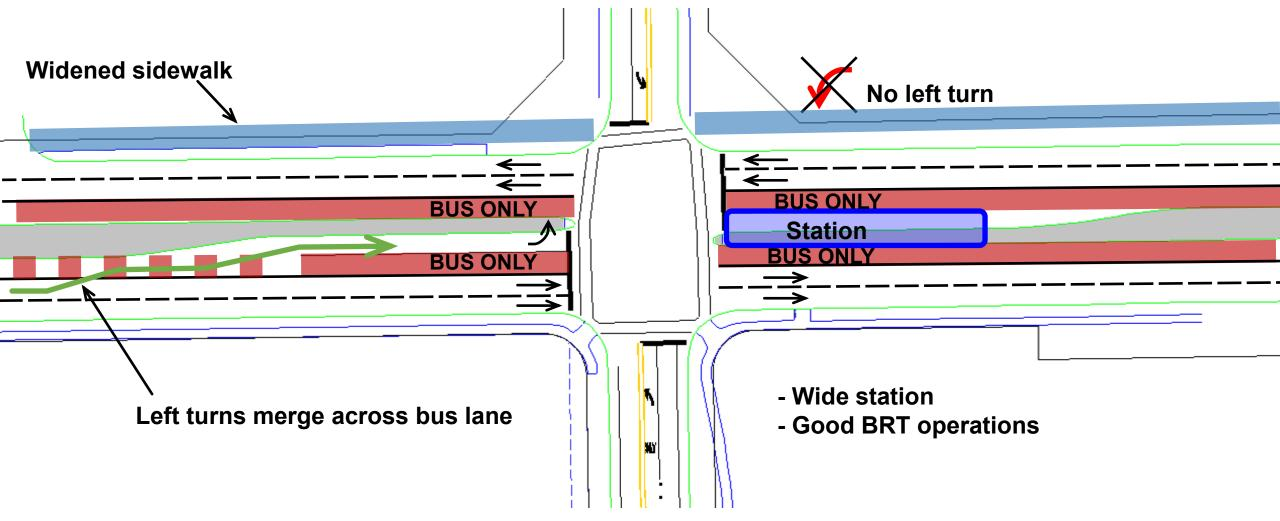
- BRT operations better
- Motor vehicle congestion and diversion no change
- Speeding and reckless driving no change
- Bike impact better
- Parking impact no change
- Pedestrians impact no change



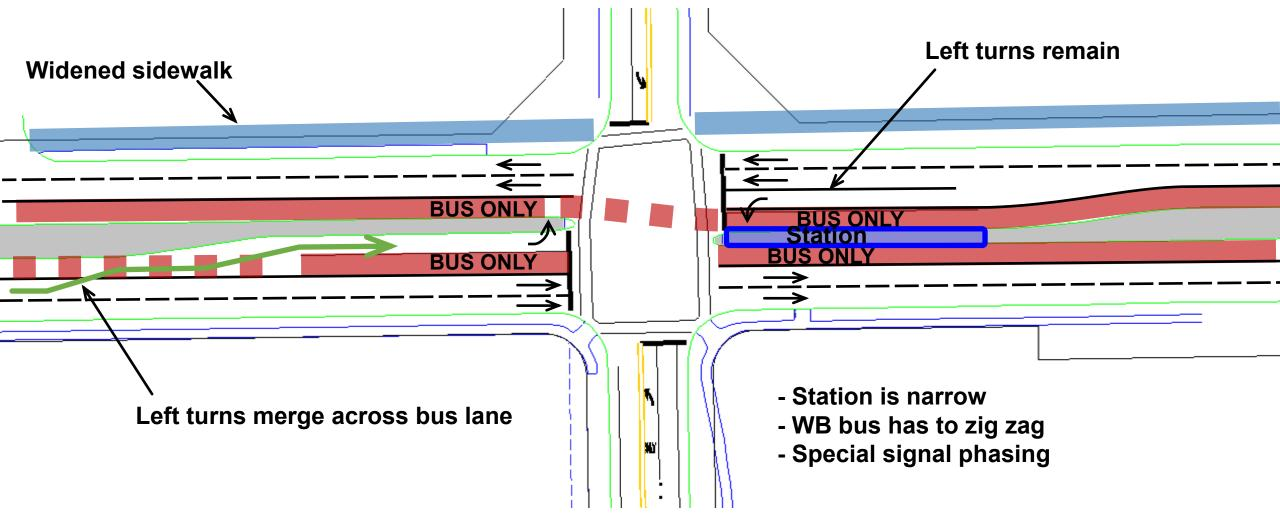
Low Stress Bike Network



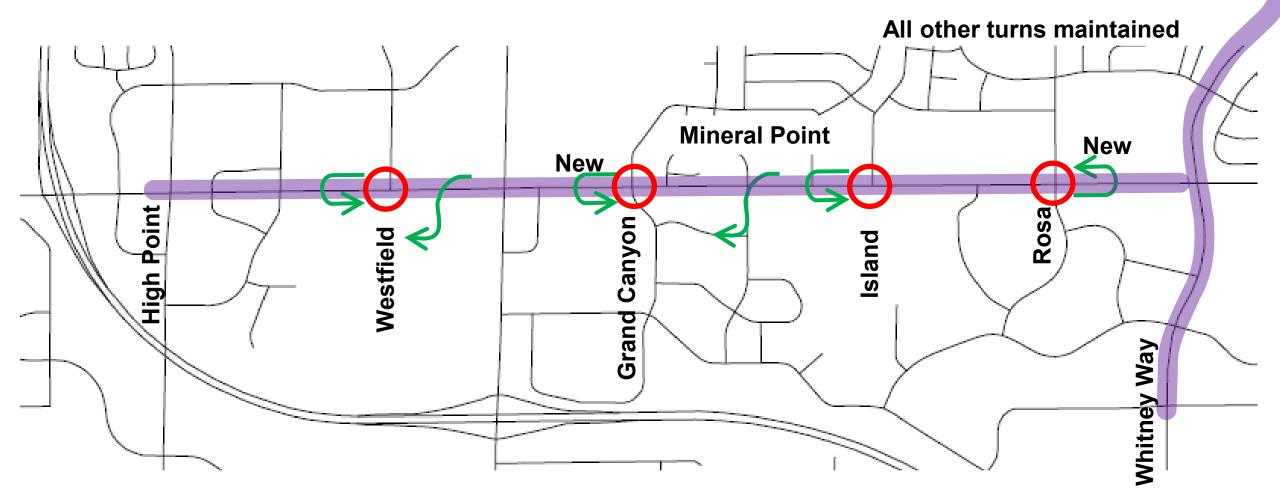
Mineral Point Road – Left turn removed



Mineral Point Road – Left turns maintained



Possible Left Turn Restrictions



All four potential left turn restrictions are optional

Impacts of Left Turn Removals

- Efficient access to businesses
- Efficient access to Oakwood Village
- Indirection and increase traffic on local streets

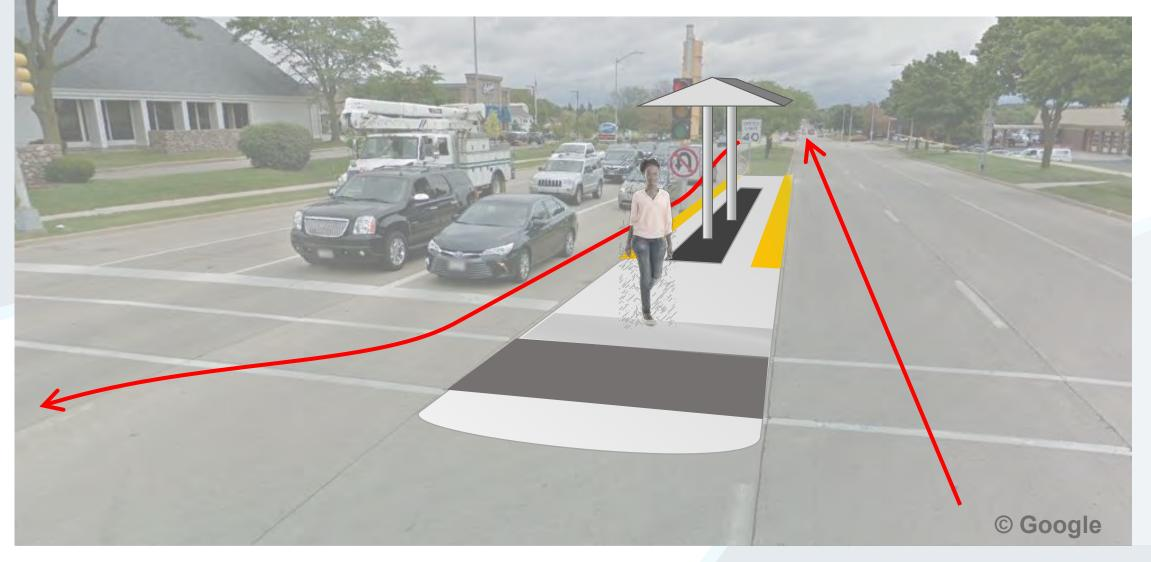


Benefits of Left Turn Removals

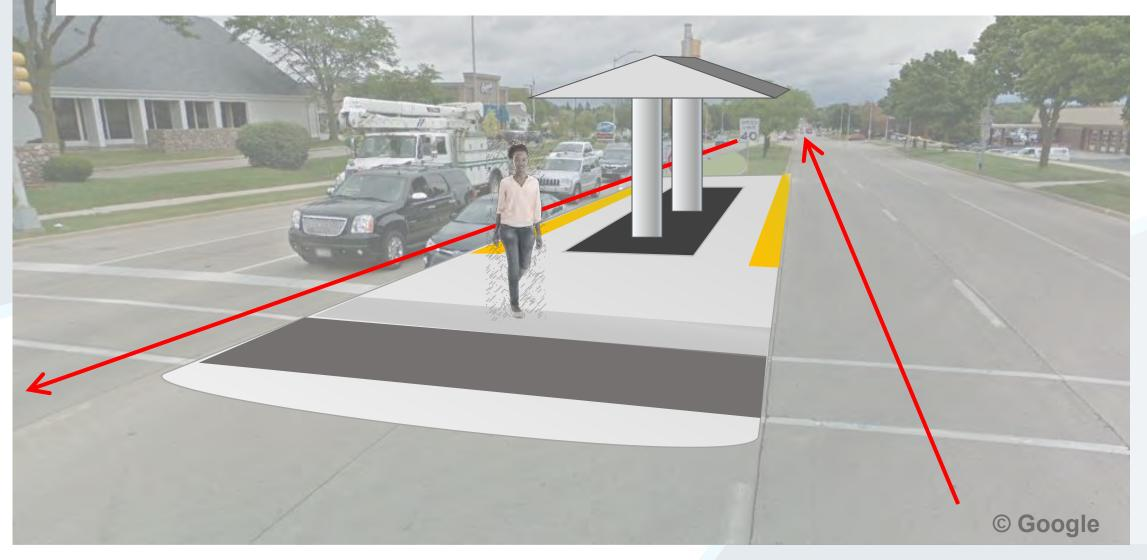
- Wider, more pedestrian-friendly stations
- Shorter pedestrian crossings
- Better bus operations no zig zag
- Better traffic signal operations



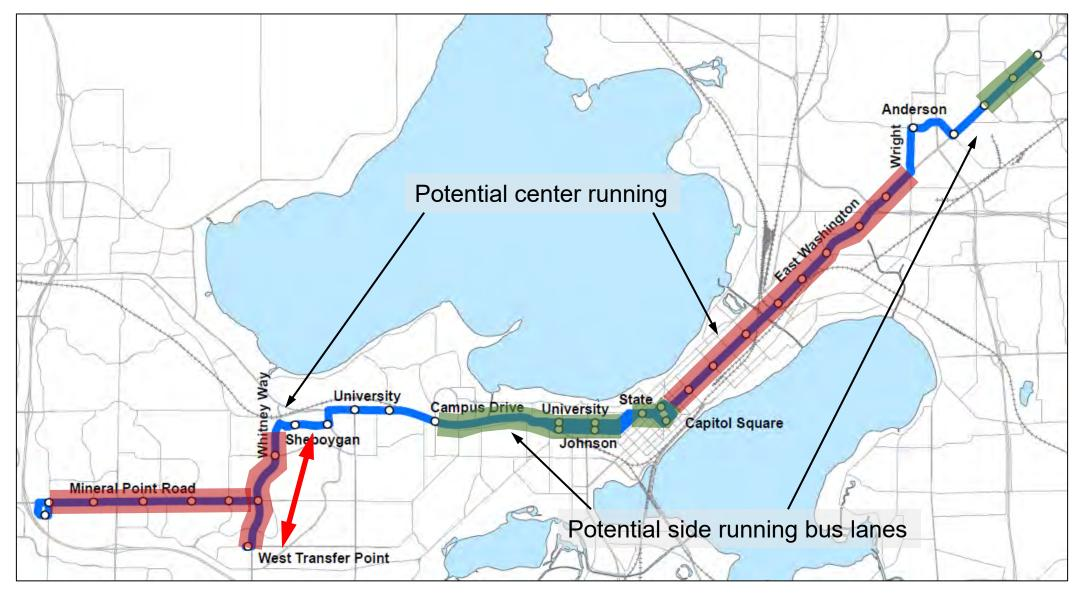
Center Station with Left Turns



Center Station without Left Turns



Whitney Way



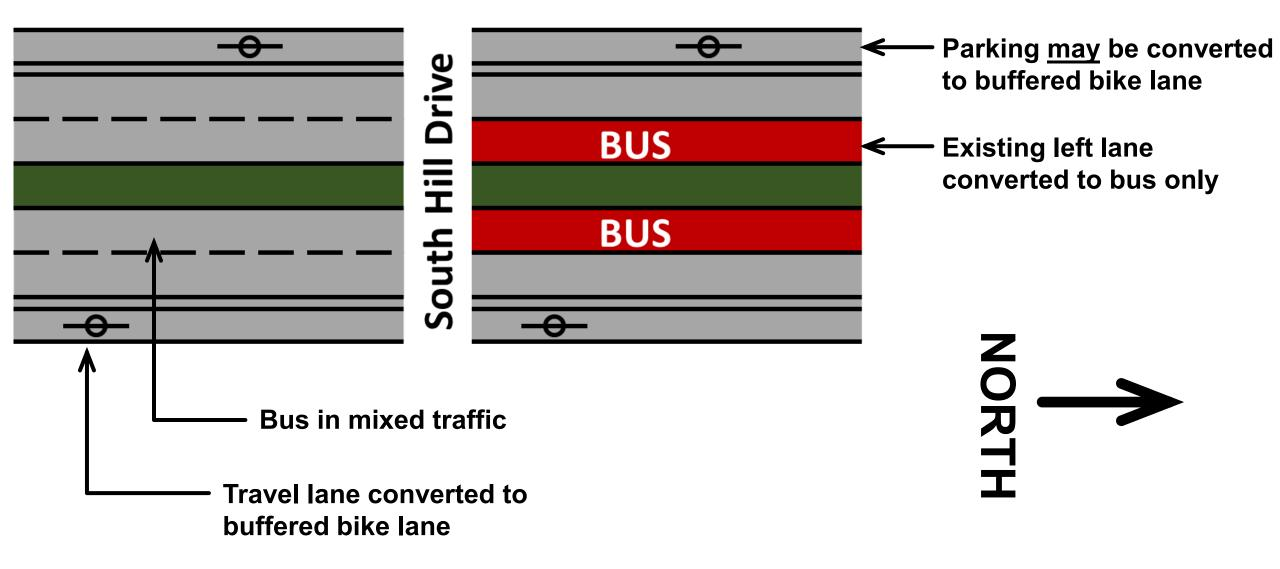
Whitney Way



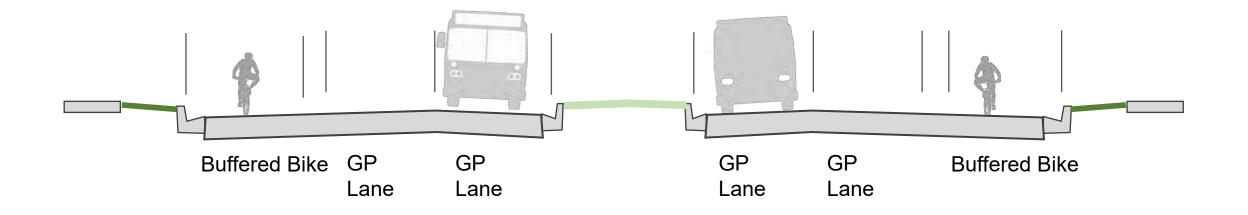
MADISON DEPARTMENT



Proposed Cross Section – Whitney Way

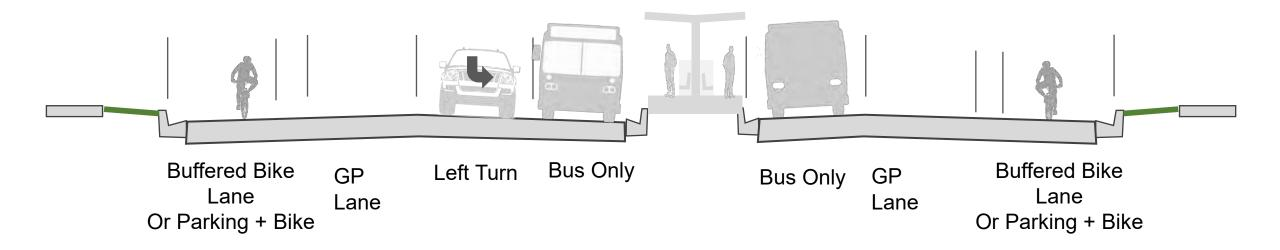


Proposed Cross Section – Whitney Way



South of South Hill Drive

Proposed Cross Section – Whitney Way



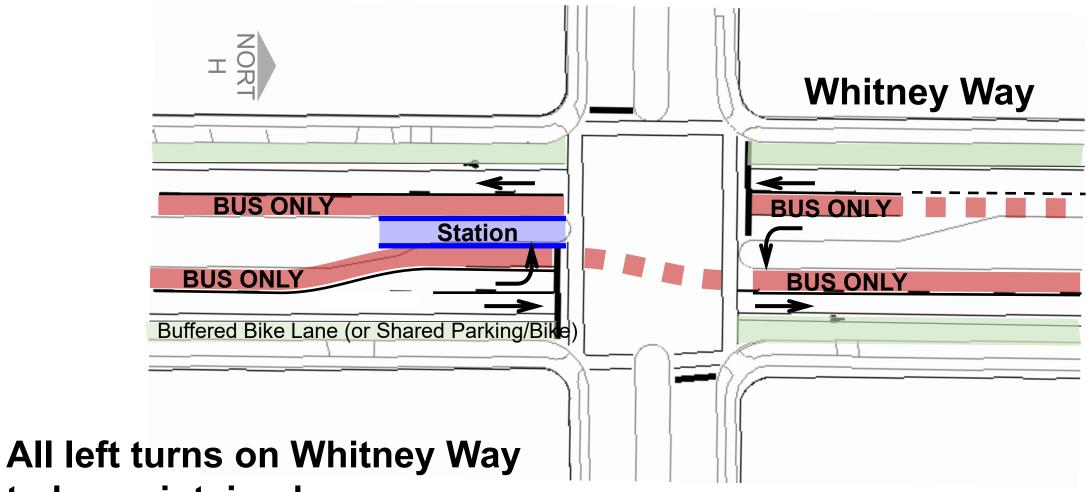
North of South Hill Drive

Considerations

- BRT operations better
- Motor vehicle congestion and diversion some potential congestion
- Speeding and reckless driving less due to fewer travel lanes
- Bike impact neutral or better
- Parking impact potential loss of parking if buffered bike lane
- Pedestrians impact no change

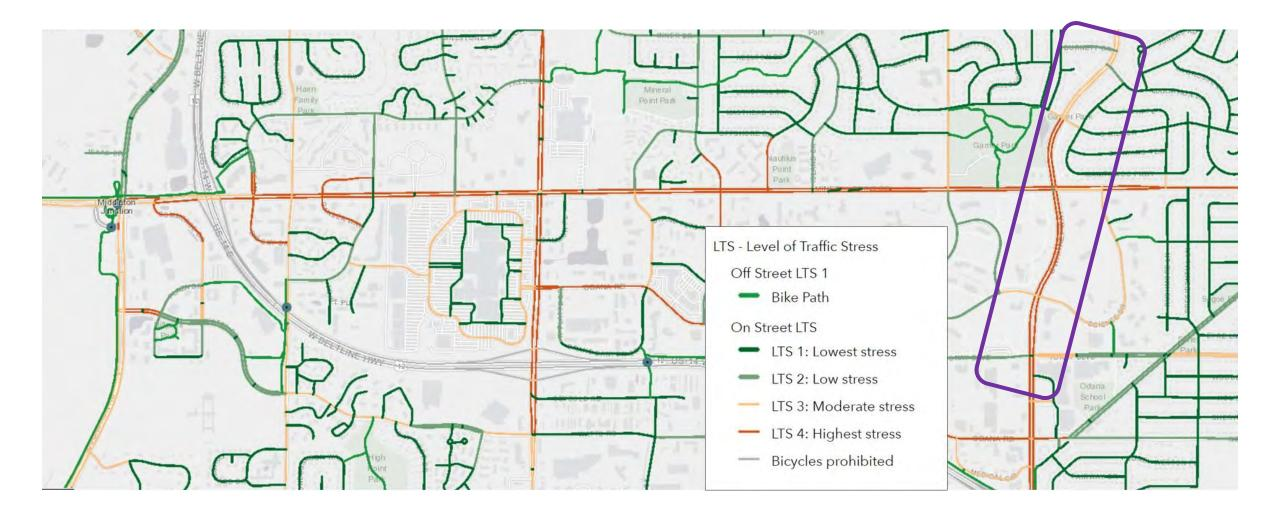


Whitney Way at Regent Street



to be maintained

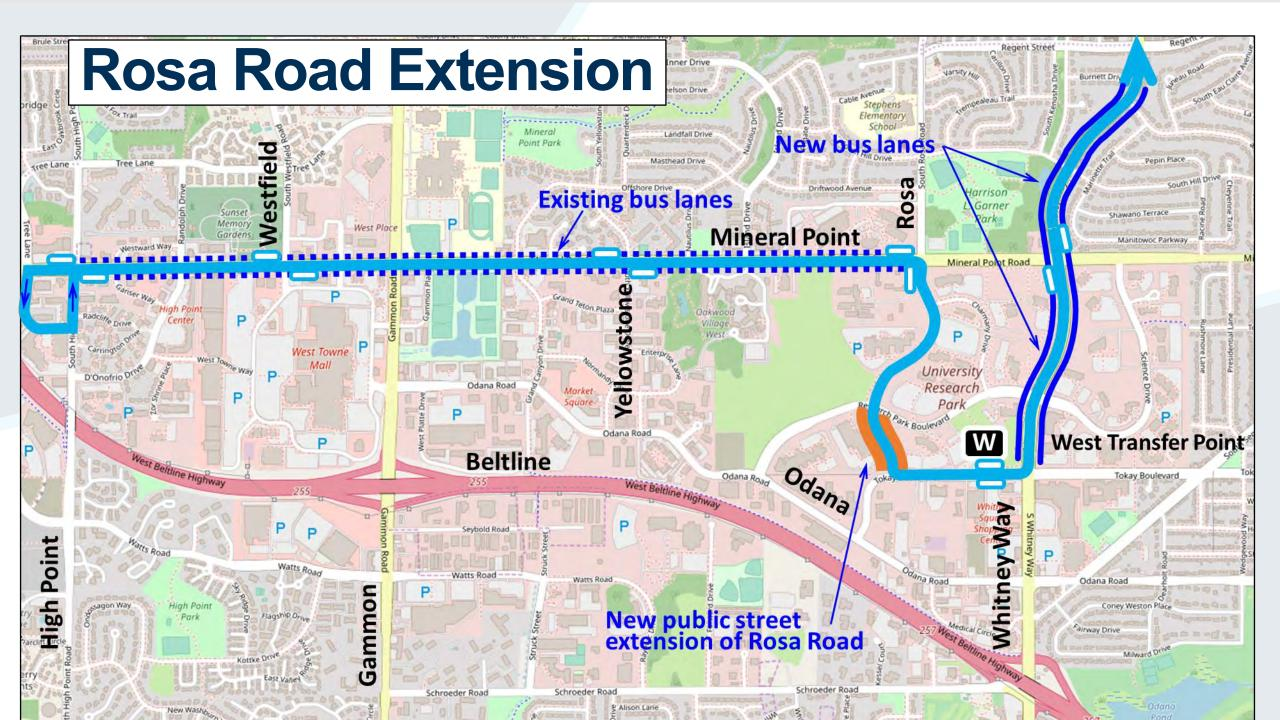
Low Stress Bike Network



Parking to Buffered Bike Lane

- Option to provide lower stress bike facility on major street
- Decision does not affect the BRT project
- Could be done on all or part of the corridor



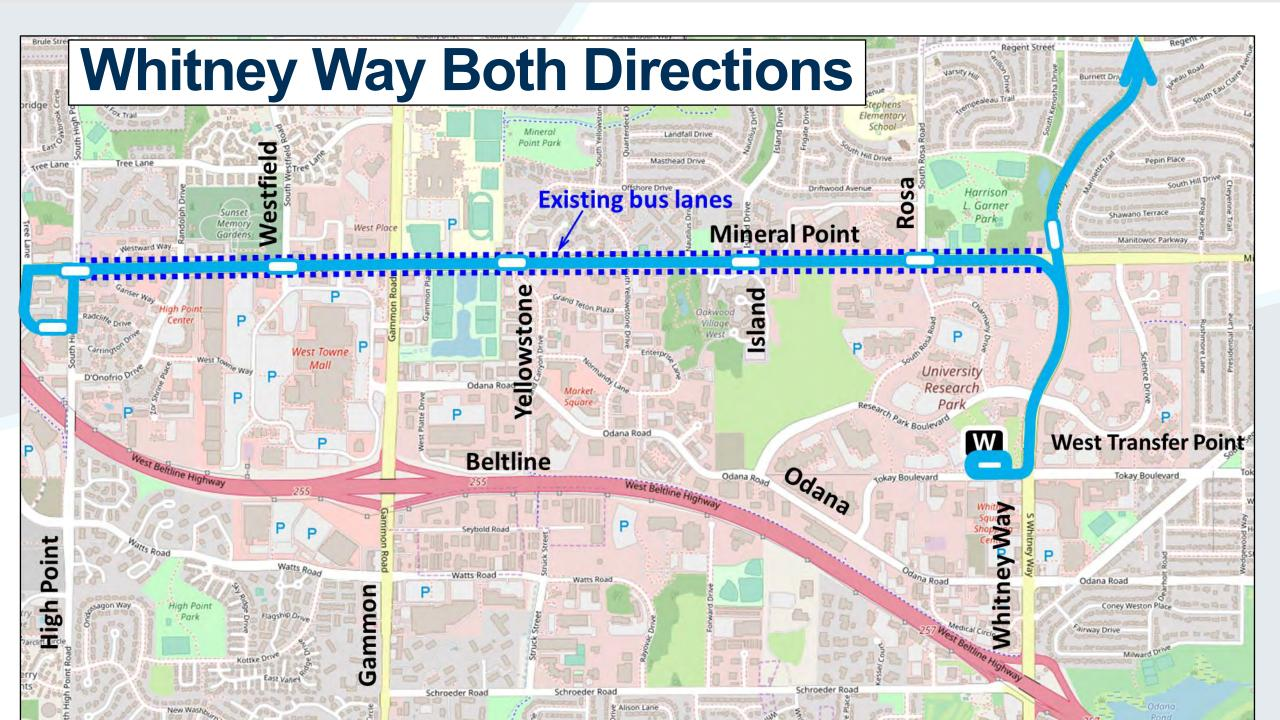


Rosa Road Extension

- \$5-7 million
- Extensive stormwater impacts

No longer recommended



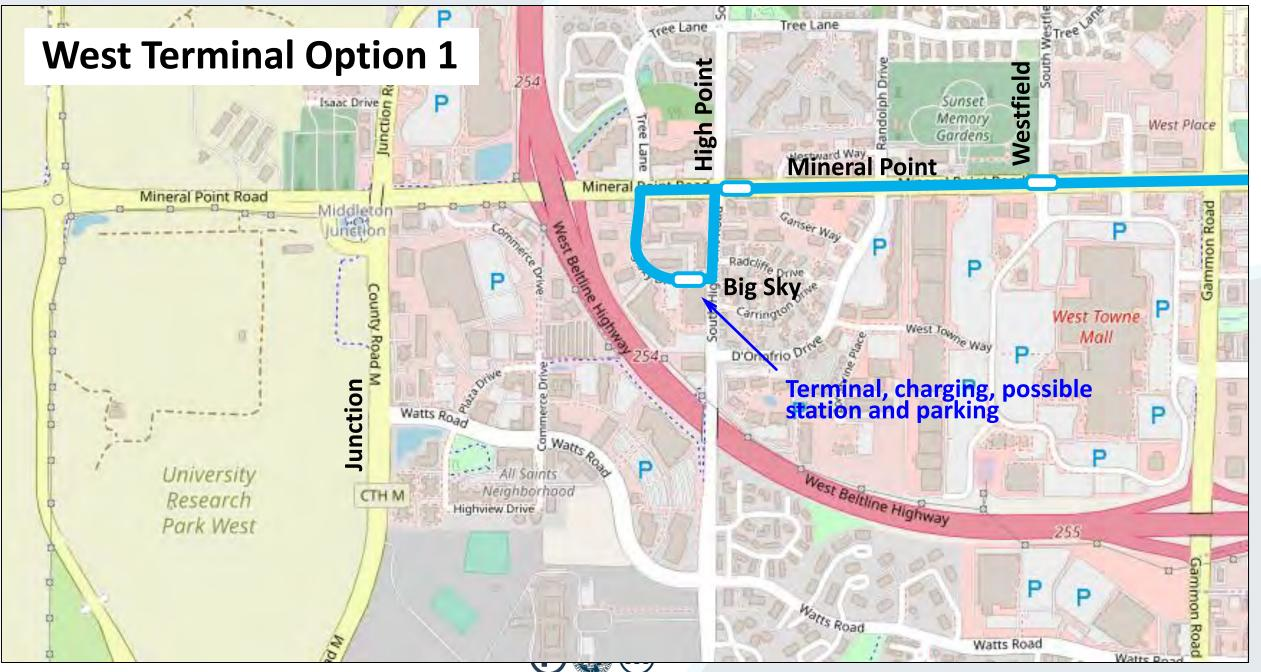


Whitney Way and West Transfer Point

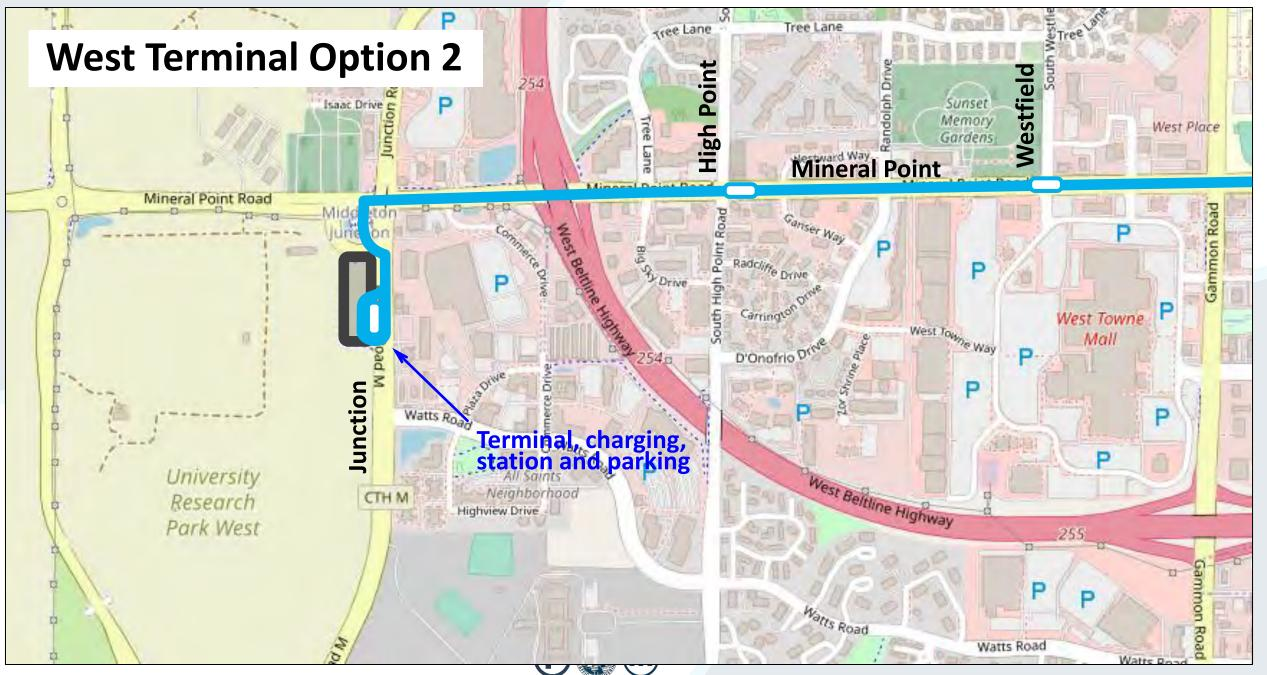
Options include:

- BRT to West Transfer Point and back to Mineral Point Road
- 2 BRT routes, one to WTP and one to Mineral Point Road
- Relocate West Transfer Point to a BRT station
- Close the West Transfer Point

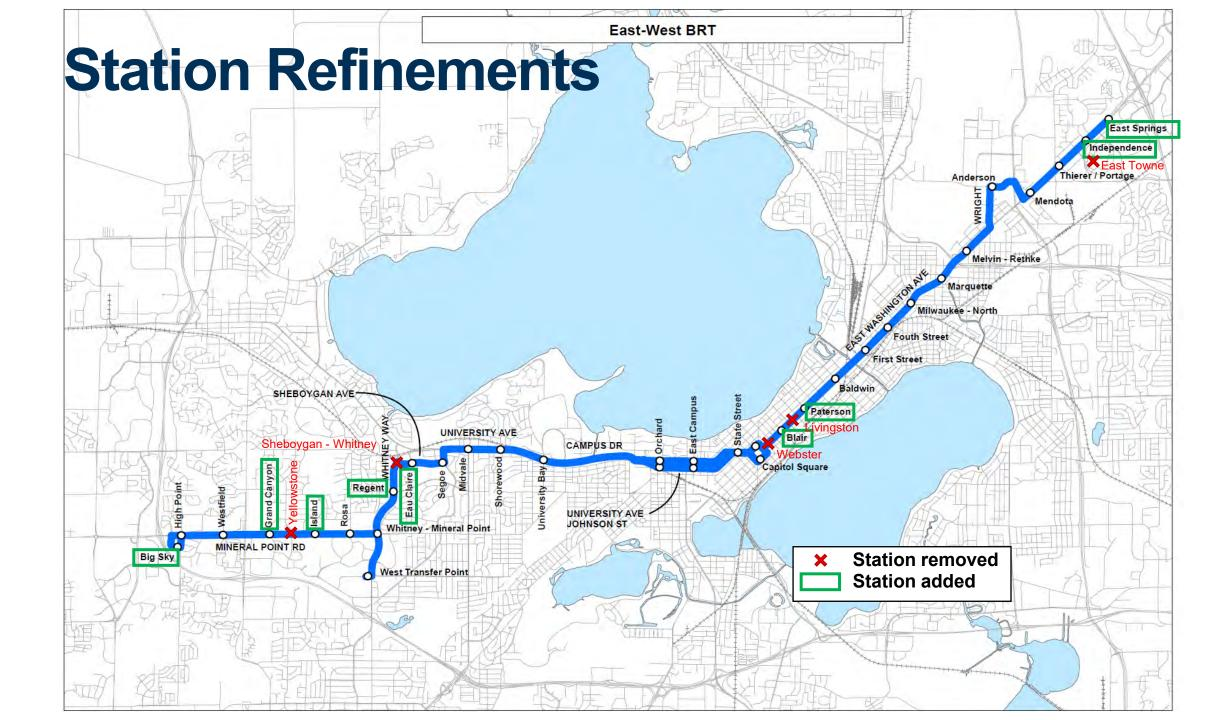




OF TRANSPORTATION



OF TRANSPORTATION



How to Ask a Question

Zoom - Click on Participants. Raise Hand is in the bottom left corner.

Once your question is addressed, please lower hand.

Phone - Press *9 to raise hand and *9 again to lower hand.

Questions?

WRAP UP Future Meetings

Community Meetings

- 1. Branding Unveiling Winter 2021
- 2. Station Design Workshop Winter 2021
- 3. 30% Design & Engineering Meeting Spring 2021
- 4. 60% Design & Engineer Meeting Fall 2021
- 5. 90% Design & Engineering Meeting Summer 2022

Neighborhood Meetings

- 1. Hill Farms Neighborhood Meeting, December 17, 2020
- 2. Capitol Square Station Design Winter 2021
- 3. UW Madison Spring 2021
- 4. West Transfer Point Spring 2021

Other Opportunities

1. Tabling (COVID permitting)

- Transfer Stations
- Community Events

2. Project Website & Email

- <u>www.madisonbrt.com</u>
- brt@cityofmadison.com

3. Social Media

- Facebook
- Twitter
- Instagram

Thank You!

www.madisonbrt.com

@cityofmadison

@mymetrobus

Project Contacts:

- David Trowbridge, (608) 267-1148
- Melissa Huggins, (608) 345-0996
- brt@cityofmadison.com

