APPENDIX J

MADISON EAST-WEST BRT

Documented Categorical Exclusion Social Impacts and Community Disruption Technical Report

May 10, 2022

Prepared for: City of Madison



Prepared by: SRF Consulting Group Commonwealth Heritage Group Cross-Spectrum Acoustics

REVISIONS

 Revision No.
 Date
 Prepared By

Contents

1.		Introduction	. 1
2.		Regulatory Context and Methodology	. 1
3.		Existing Conditions	. 3
Э	8.1.	Socio-Economic Profile	. 3
3	8.2.	Community Facilities	. 5
4.		Environmental Consequences	34
Z	l.1.	No Build Alternative	34
Z	l.2.	Build Alternative	34
Z	1.2.1	. Operating Phase Impacts	34
Z	1.2.2	2. Construction Phase Impacts	35
Z	.2.3	8. Impacts Beyond 200 Feet but Within One-Half Mile of the Proposed Alignment	36
5.		Mitigation Measures	36

List of Figures

Figure 1: Median Household Income	4
Figure 2: Population Below the Poverty Level	5
Figure 3: Community Resources – West Station Area	10
Figure 4: Community Resources – Central Station Area	10
Figure 5: Community Resources – East Station Area	11
Figure 6: Community Resources – Sun Prairie Park-and-Ride and Metro Satellite Maintenance Facility	11
Figure 7: Neighborhood Associations	30

List of Tables

Table 1: Project Element by Segment	2
Table 2: Socio-Economic Indicators	
Table 3: Community Facilities by Project Element	6
Table 4: Community Facilities by Address	12
Table 5: Parks and Recreational Areas Within the Study Area	28
Table 6: Neighborhood Associations	
Table 7: Right-of-Way Impacts to Community Facilities	34

1. Introduction

The Madison East-West Bus Rapid Transit (BRT) Project (the project) is a proposed 15-mile route serving eastwest travel needs in central Madison, Wisconsin. The project extends from East Springs Drive on the east side of Madison to a proposed new park-and-ride at Junction Road on the west side of Madison. Operating primarily via East Washington Avenue, University Avenue, and Mineral Point Road, the BRT line would serve the major regional destinations of the isthmus (downtown Madison), the University of Wisconsin-Madison (UW) campus, Madison Area Technical College, and major employers and several shopping centers located throughout the corridor. BRT buses would use a combination of center-running bus lanes, side bus lanes, and mixed-traffic lanes. The project also includes electric bus charging infrastructure at the Sun Prairie Park-and-Ride and the Metro Satellite Maintenance Facility where BRT layovers would occur.

This technical report provides results of the analysis of impacts to nearby community and social resources from the project. The report discusses the regulatory context for the analysis, methods used, and existing conditions within the study area. Potential operating (long-term) impacts and construction phase (short-term) impacts are evaluated, and potential mitigation measures to address these impacts are described.

The project would be constructed in a developed urban environment, in an area with high levels of existing bus service. The proposed Madison East-West BRT Project would complement existing transit service in the corridor to connect key activity centers such as Madison Area Technical College, Downtown Madison, the University of Wisconsin – Madison campus, the Wisconsin State Capitol and capitol complex buildings, and major employers located throughout the corridor, including CUNA Mutual, businesses in University Research Park, and several shopping centers.

The proposed project service is intended to help residents connect to community resources. Transit access to community resources would be improved by the enhanced transit service and facilities. New and updated facilities and service would improve the transit experience for users and communities along the corridor, and better connect people to shopping, employment, education, and recreational opportunities throughout the corridor.

The proposed project would construct new dedicated stations and guideways in areas that already experience heavy automobile, transit, bicycle, and pedestrian traffic. The majority of the proposed project would be constructed within existing right-of-way, see Chapter 12, Acquisitions and Relocations Required. Thus, it would not affect, separate, or isolate any neighborhoods or communities along the corridor, nor would it result in negative impacts to community resources based upon the analysis in this document.

2. Regulatory Context and Methodology

This technical report establishes a socio-economic profile of the corridor and identifies community facilities within one-half mile from the corridor and the Sun Prairie Park-and-Ride facility. The report will include descriptions of the impacts of the proposed project on the facilities. No specific laws or executive orders regulate how impacts to community facilities resulting from transit projects are evaluated. The National Environmental Policy Act (NEPA)¹ and the Wisconsin Environmental Policy Act (WEPA)² provide the general basis of considerations for discussing community and social impacts. Community facilities include schools, colleges, libraries, community centers, parks, medical facilities, places of worship, police and fire departments, and

¹ Code of Federal Regulations Title 40 Chapter V. Available at https://www.ecfr.gov/current/title-40/chapter-V. Accessed 23 November 2021.

² Wisconsin Environmental Policy Act. Available at https://docs.legis.wisconsin.gov/1971/related/acts/274. Accessed 23 November 2021.

community service organizations. If community facilities would be impacted by the project, the nature and extent of the effects are noted.

Potential operating (long-term) impacts and construction phase (short-term) impacts are evaluated, and potential mitigation measures to address these impacts are described. The facilities highlighted in this technical report also inform the Visual Quality, Noise Impacts, and Acquisitions and Relocations Required chapters of the documented categorical exclusion.

The community facilities are listed from west to east and by station area. Additionally, facilities located within 200 feet of the corridor are highlighted for proximity to potential impacts from construction.

Segment	Project Element				
1. Mineral Point Road	Junction Road station				
	High Point Road station				
	Westfield Road station				
	Grand Canyon Drive station				
	Island Drive station				
	Rosa Road station				
2. Whitney Way	Whitney Way – Mineral Point Road station				
	West Transfer Point (optional station)				
	Regent Street station				
3. Sheboygan Avenue/ University	Eau Claire Avenue station				
Avenue	Segoe Road station				
	Midvale Boulevard station				
	Shorewood Boulevard station				
	University Bay Drive station				
4. Campus Drive; University Avenue/	Orchard Street station				
Johnson Street	East Campus Mall station				
5. State Street	State Street station				
6. Capitol Square	Eastbound: Main Street at Carroll Street (Capitol Square station)				
	Westbound: Mifflin Street at Pinckney Street (Capitol Square station)				
7. East Washington Avenue	Blair Street station				
	Paterson Street station				
	Baldwin Street station				
	First Street station				
	Fourth Street station				
	Milwaukee Street – North Street station				
	Marquette Street station				
	Melvin Court – Rethke Avenue station				
	Wright Street – Fair Oaks Avenue station				

Table 1: Project Element by Segment

Segment	Project Element		
8. Anderson Street/ Mendota Street	Anderson Street station		
	Mendota Street station		
9. East Washington Avenue	Thierer Road – Portage Avenue station		
	Independence Lane station		
	East Springs Drive (Eastern Terminus)		
10. Sun Prairie Park-and-Ride	Sun Prairie Park-and-Ride		
11. Metro Satellite Maintenance Facility	Metro Satellite Maintenance Facility		

3. Existing Conditions

The following section documents the existing socio-economic profile of the corridor and the community facilities within one-half mile of the corridor, such as schools, colleges, libraries, community centers, parks, medical facilities, places of worship, police and fire departments, and community service organizations. Each community facility is labeled with a number in Figure 3 through Figure 6, corresponding to the number in Table 4. That table also describes the purpose of the facility, lists the nearest station area or project element, and indicates whether the facility is within 200 feet of the corridor.

3.1. Socio-Economic Profile

There are approximately 97,700 individuals living within one-half mile of the proposed project. Based on the U.S. Census Bureau 2015-2019 American Community Survey, median household income in this area is \$54,531. This is lower than the median household income for either the City of Madison or the State of Wisconsin, shown in Table 2. Figure 1 shows the median household income by U.S. Census block group.

Of the total population in the study area, 30.2 percent are living with an income below the federal poverty level.³ Figure 2 shows the percentage of the population living below the poverty level by U.S. Census block group.

Table 2 shows that compared to the City of Madison and the State of Wisconsin, the project area has a high percentage of housing units occupied by renters, a higher percentage of people with a bachelor's degree or higher, and a higher percentage of zero-vehicle households. The project area has a lower percentage of people experiencing disabilities and a lower percentage of seniors over the age of 64 than the City of Madison and the State of Wisconsin.

As of January 2021, the U.S. Bureau of Labor Statistics estimates the labor force in the Madison Metropolitan Area to be 379,574 persons, with an unemployment rate of 3.5 percent. This is lower than the unemployment rate of both the State of Wisconsin (4.5 percent) and the United States (6.3 percent).⁴

For additional demographic details, refer to Chapter 15 of the Documented Categorical Exclusion and Appendix K, Environmental Justice.

³ For a description on how the U.S. Census sets the poverty thresholds, see U.S. Census Bureau. How the Census Bureau Measures Poverty. Available at https://www.census.gov/topics/income-poverty/poverty/guidance/poverty-measures.html, Accessed August 2021.

^{4 &}quot;Civilian Labor Force and Unemployment by State and Metropolitan Area," January 2021, U.S. Bureau of Labor Statistics. Available at

https://www.bls.gov/news.release/metro.t01.htm , Accessed March 22, 2021.

Table 2: Socio-Economic Indicators

Indicator	State of Wisconsin	City of Madison	Project Area (1/2 Mile)*
Population	5,790,716	254,977	97,693
Median Household Income	\$61,747	\$65,332	\$54,531
Individuals Below Poverty Level	11.3%	16.9%	30.2%**
Renter Occupied Housing Units	33.0%	53.0%	71.4%
Individuals with a Disability	11.8%	8.6%	4.6%
Senior Population (Age 65 and Older)	17.5%	11.4%	8.2%
Educational Attainment (Population Age 25 or Older with a Bachelor's Degree or Higher)	31.3%	58.1%	66.1%
Zero-Vehicle Households	6.7%	12.6%	20.1%

Source: U.S. Census Bureau 2015-2019 American Community Survey (ACS)

*Project area statistics derived from U.S. Census block groups within one-half mile of the corridor. For block groups partially within the one-half mile buffer, the indicator populations and statistics for each block group were multiplied by the percentage of the block group area within the one-half mile buffer area.

**The project area includes a significant student population living in residence halls. The U.S. Census ACS excludes populations living in group quarters (including dorms) for income and poverty measures.

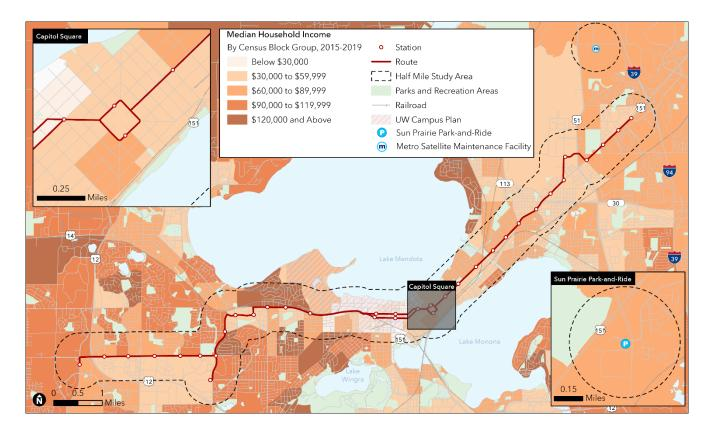
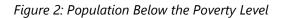
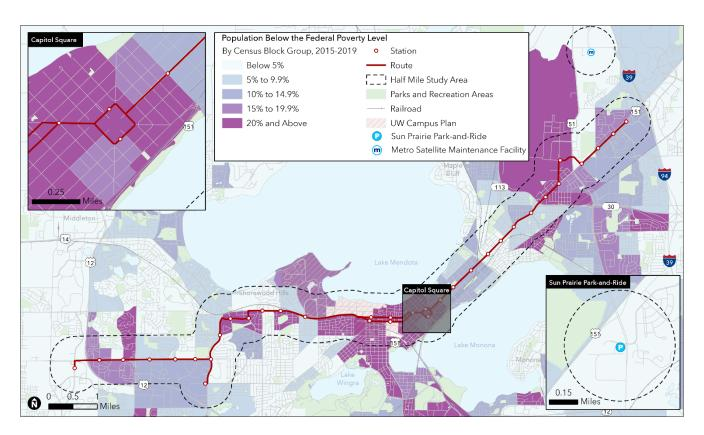


Figure 1: Median Household Income





3.2. Community Facilities

NEPA and WEPA form the general basis of consideration of these potential social impacts. The community facilities impact analysis is based on the geographic location of facilities such as schools, colleges, libraries, community centers, parks, medical facilities, places of worship, police and fire departments, and community service organizations in relation to the corridor.

As a fully developed urban area, the proposed project area contains many community resources. The corridor is also lined with commercial nodes.

Table 3 identifies community resources within one-half mile of the proposed project, organized by station area or project element. The resource study area is the area within one-half mile of the proposed alignment. The one-half mile study area considers not only potential negative impacts project construction and operations could have on the facility, but also the improved access that the project would provide to community resources within a short walk of stations.

Table 4 lists 245 individual community resources with their address, general purpose, station area or project element, and whether the facility is within 200 feet of the corridor. The facility number corresponds with the maps in Figure 3 through Figure 6. The analysis highlighted community facilities within 200 feet of the proposed alignments for potential impacts from visual changes, noise impacts, right-of-way acquisitions, and impacts caused by construction, based on the results from the following chapters of the Documented Categorical Exclusion, if applicable:

- Chapter 9, Visual Quality
- Chapter 10, Noise
- Chapter 11, Acquisitions and Relocations Required

• Chapter 22, Impacts Caused by Construction

Table 5 lists the 66 parks and recreation areas from west to east within the study area and highlights parks within 200 feet of the corridor. The impacts to these facilities are discussed in Chapter 16, Use of Public Parkland and Recreation Areas.

Table 6 lists 57 neighborhood, homeowner, and condominium associations alphabetically within the study area, with their map number corresponding to the numbers shown on the map in

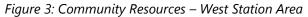
Figure 7.

Project Element	Existing Community Facilities				
Junction Road station	Kids Junction Learning Center, Metro Believers Church (two locations), All Saints Neighborhood Church				
High Point Road station	Lake Trails Presbyterian Church, Medical Education Institute, Upper Iowa University- Madison Center, US Army Corporation of Engineers				
Westfield Road station	La Petite Academy, Sunset Memory Gardens				
Grand Canyon Drive station	City of Madison FD 2, Cultured Kids of Madison – West Child Care, Darul Iman, James Madison Memorial High, Thomas Jefferson Middle School, John Muir Elementary, Lussier Community Center, Capital High Westside				
Island Drive station	Community Coordinated Child Care, East West Healing Art Institute,				
	Einstein School, Gan Hayeled Preschool, Jewish Federation of Madison, Koala-T- Kare, South Central Synod of Wisconsin ELCA, Turkish American Cultural Center of Madison				
Rosa Road station	Glenn Stephens Elementary School, Grace Lutheran Church, Learning Gardens Child Development Center, Wellspring United Methodist Church				
Whitney Way – Mineral Point Road station	Preschool of The Arts, US Geological Survey, Red Village Church				
West Transfer Point station (optional)	Church of Christ, Intervarsity Christian Fellowship, Madison Reading and Learning Center, Montessori Children's House, State of Wisconsin Probation & Parole Offices, Westwood Christian Church				
Regent Street station	Hamilton Middle School, Mount Olive Lutheran Church				
Eau Claire Avenue station	Horizon High School, Little Chicks Learning Academy, State of Wisconsin Public Service Commission				
Segoe Road station	Church of Jesus Christ of Latter-Day Saints, City of Madison FD 9, Madison School of Music, Van Hise Elementary School, Wisconsin Department of Transportation, Wisconsin State Department of Transportation Library, Community Service Center				
Midvale Boulevard station	None				
Shorewood Boulevard station	Shorewood Hills Community Center, Shorewood Hills Elementary, Village of Shorewood Hills Police Department				
University Bay Drive station	Calvary Cemetery, F B Power Pharmacy Library, First Baptist Church, First Unitarian Society Meeting House, Holy Cross Cemetery, Madison School & Community Recreation, Madison Seventh Day Baptist, Madison West High School, Meeting House Nursery School, Resurrection Cemetery, Shaarei Shamayim Reconstructionist Congregation, University of Wisconsin – Ebling Library, University of Wisconsin Hospital and Clinics, US Agricultural Research Service, US Animal Plant/Health Inspection, US Forest Service – Forest Products Laboratory, UW Med Flight, Waisman Center, Waisman Early Childhood Program, William S Middleton Memorial Veterans Hospital				

Table 3: Community Facilities by Project Element

Project Element	Existing Community Facilities
Orchard Street station	Air Force ROTC, Beth Israel Center, Campus Community Church, Chabad Lubavitch House, City of Madison FD 4, Cooperative Children's Book Center, Crossing Campus Ministry, First Congregational United Church of Christ, Geneva Campus Church, Geology & Geophysics Library, Geology Museum, Good Shepherd Catholic Parish, Horizon High School, Islamic Center of Madison, LR Ingersoll Physics Museum, Lutheran Campus Center, Madison Chinese Christian Church, Neighborhood House Community Center, Providence Presbyterian Church, Randall Elementary School, Saint James Catholic Church, Service Memorial Institute & Bardeen Medical Laboratories, Society of Friends, St Andrews Episcopal Church, Steenbock Gallery, University Ave Discovery Center, University of Wisconsin – Madison, University of Wisconsin – Social Work Library, University of Wisconsin Police Department, US Agricultural Research Service, US Army ROTC, US Navy ROTC, Water Resources Center
East Campus Mall station	Arthur H Robinson Map Library, Aveda Institute Madison, Calvary Lutheran Church, Cartographer's Office, Center for Advanced Studies in Business, Chazen Museum of Art, Faith Community Bible Church, Francis House Episcopal Student Center, Hillel Foundation, Intervarsity Christian Fellowship UW Campus, Luther Memorial Church, Madison Housing Operations, Madison Metro Board-Education, Meriter Hospital, Nieman Grant Journalism Room, Pyle Center UW Extension, Saint Paul's Catholic Center, School of Music, Select Specialty Hospital-Madison, Sellery Hall, State of Wisconsin Historical Society, The Fluno Center for Executive Education, The Wisconsin Union Galleries University, University of Wisconsin – Business Library, University of Wisconsin – Kohler Art Library, University of Wisconsin Theatre, US Food & Drug Administration, US Labor Department, US Small Business Administration, Kohl Center, Blackhawk Church – Downtown
State Street station	Adult Christian Education, Bethel Lutheran Church, Catedral Parish Of St Raphael, Chabad at the University of Wisconsin, City of Madison FD 1, Holy Redeemer Catholic Church, James Watrous Gallery of The Wisconsin Academy of Sciences, Madison Creative Art Program, Madison Museum of Contemporary Art, Madison Public Library Central Library, Norwegian American Genealogical Center & Naeseth Library, Overture Center For The Arts, US Attorney Office, Wis Technical College District Boards Assoc, Wisconsin Historical Museum, Wisconsin Lutheran Chapel
Eastbound: Main Street at Carroll (Capitol Square station)	City of Madison Police Department, City-County Building, Dane County Courthouse, Dane County Sheriff's Office, Grace Episcopal Church, Land Commissioner, Legislative Reference Bureau, Madison Municipal Building, Minority Business Development, Monona Terrace Community and Convention Center, State Capitol Police, State of Wisconsin Administration Building, Tourism Department, US Representative Mark Pocan, Wisconsin Department of Health Services, Wisconsin Department of Justice, Wisconsin Department of Natural Resources, Wisconsin Housing & Economic Development Authority (WHEDA), Wisconsin State Capitol, Wisconsin State Law Library, Wisconsin Supreme Court, Wisconsin Council of Churches
Westbound: Mifflin Street at Pinckney (Capitol Square station)	Capital Area Regional Planning Commission (CARPC), First United Methodist Church, Gates of Heaven Synagogue, Madison Children's Museum, Wesli-Wisconsin English, Wisconsin Department of Workforce Development, Wisconsin Ethics Commission, Wisconsin Legislative Reference Bureau, Wisconsin Veterans Museum

Project Element	Existing Community Facilities				
Blair Street station	Creative Learning Preschool & Child Care Center, Red Caboose Child Care Center, Saint John's Lutheran Church, State of Wisconsin Probation & Parole Offices, St. Patrick Church Cathedral Parish				
Paterson Street station	Christ Presbyterian Church, Immanuel Lutheran Church LCMS, Lapham Elementary School, Wil-Mar Neighborhood Center, Wisconsin Literacy				
Baldwin Street station	Madison Church & Capital City Sanctuary Chr-God, City of Madison FD 3, Marquette Elementary School,				
	Metro Transit System, Red Caboose School Age Program, Tenney Nursery & Parent Center				
First Street station	Bethany Evangelical Free Church, O'Keeffe Middle School, Trinity Lutheran Church				
Fourth Street station	Big Oak Child Care Center, Bread of Life Anglican Church, Madison East High School, James Reeb Unitarian Universalist Congregation, Plymouth Church of Christ, Zion Lutheran Church, Journey Church Madison				
Milwaukee-North Street station	Assumption Greek Orthodox Church, Bashford United Methodist Church, Emerson Elementary School, Goodman Community Center, Madison Public Library – Hawthorne Library, St Bernard Catholic Church				
Marquette Street station	Wisconsin Department of Corrections				
Melvin Court – Rethke Avenue station	Chapel of Faith Anglican Church, Claudis Kids Daycare, Ridgeway Church, Sunny Ridge Kids				
Wright Street – Fair Oaks Avenue station	Hawthorne Elementary School, Head Start Dane County Parent Council, Army National Guard, US Army Reserve Center, Madison Housing Operations				
Anderson Street station	East Madison Community Center, Madison Area Technical College, Madison Area Technical College – Truax Library, Madison College Community Clinic, Wisconsin Department of Transportation – Southwest Region Office				
Mendota Street station	Christ The Solid Rock Baptist Church, Lighthouse Kids				
Thierer Road – Portage Road station	Barbie's Home Child Care Center, City of Madison FD 8, Islamic Center of East Madison, Victory Center Church				
Independence Lane station	Eastside Lutheran School, Madison Baptist Church				
East Springs Drive station	Salvation Army, Wisconsin Realtors Association				
Sun Prairie Park-and- Ride	SSM Health Emergency Center				
Metro Satellite Maintenance Facility	Boys Scouts of America, Armed Forces Reserve Center				



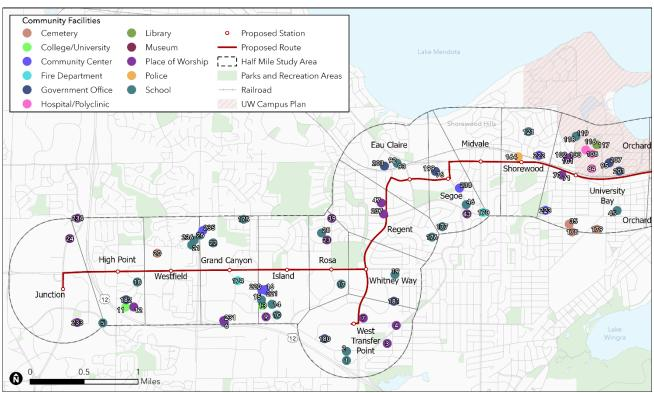
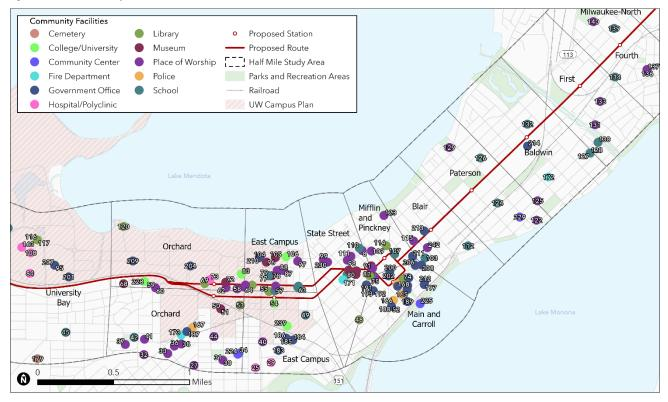
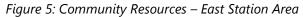


Figure 4: Community Resources – Central Station Area





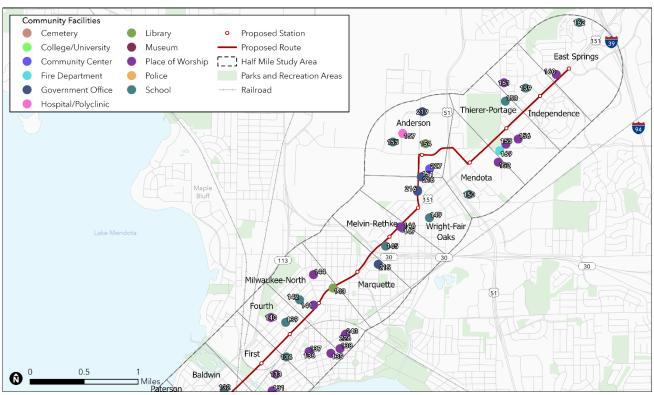


Figure 6: Community Resources – Sun Prairie Park-and-Ride and Metro Satellite Maintenance Facility

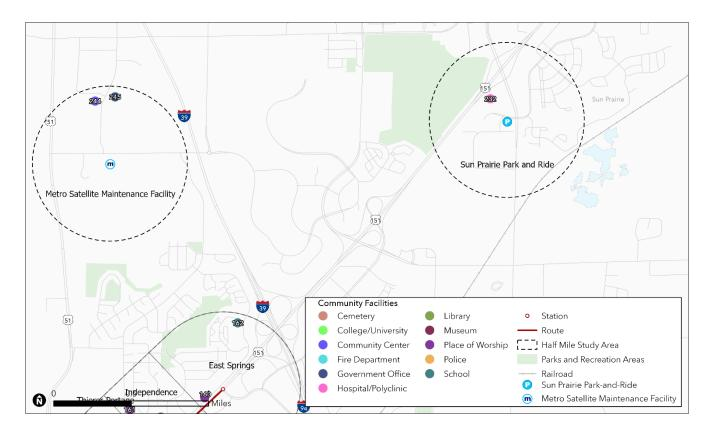


Table 4: Community Facilities by Address

Facility Number on Map	Existing Community Facility	Address	Purpose	Project Element	Within 200 Feet of Corridor?
1	Montessori Children's House	5530 Medical Cir, Madison, WI 53719	School	West Transfer Point station	
2	Madison Reading And Learning Center	5555 Odana Rd, Madison, WI 53719	School	West Transfer Point station	
3	Westwood Christian Church	5210 Odana Rd, Madison, WI 53711	Place of Worship	West Transfer Point station	
4	Church of Christ	610 S Segoe Rd, Madison, WI 53711	Place of Worship	West Transfer Point station	
5	Kids Junction Learning Center	8084 Watts Rd, Madison, WI 53719	School	Junction Road station	
6	Cultured Kids of Madison – West Child Care	600 Grand Canyon Dr, Madison, WI 53719	School	Grand Canyon Drive station	
7	Intervarsity Christian Fellowship	635 Science Dr, Madison, WI 53711	Place of Worship	West Transfer Point station	Yes
8	Bethel Lutheran Church	312 Wisconsin Ave, Madison, WI 53703	Place of Worship	State Street station	
9	South Central Synod of Wisconsin ELCA	6401 Odana Rd, Madison, WI 53719	Place of Worship	Island Drive station	
10	Community Coordinated Child Care	5 Odana Ct, Madison, WI 53719	School	Island Drive station	
11	Upper Iowa University- Madison Center	3 Point Pl Suite 150, Madison, Wl 53719	College / University	High Point Road station	
12	Lake Trails Presbyterian Church	1 Point Pl #1, Madison, WI 53719	Place of Worship	High Point Road station	
13	East West Healing Art Institute	6425 Normandy Ln, Madison, WI 53719	College / University	Island Drive station	
14	Koala-T-Kare	6300 Enterprise Ln, Madison, WI 53719	School	Island Drive station	
15	Einstein School	6426 Normandy Ln, Madison, WI 53719	School	Island Drive station	
16	Gan Hayeled Preschool	6434 Enterprise Ln, Madison, WI 53719	School	Island Drive station	
17	Learning Gardens Child Development Center	441 S Rosa Rd, Madison, WI 53719	School	Rosa Road station	
18	Medical Education Institute	414 D'onofrio Dr, Madison, WI 53719	School	High Point Road station	

Facility Number on Map	Existing Community Facility	Address	Purpose	Project Element	Within 200 Feet of Corridor?
19	Preschool of The Arts	11 Science Court, Madison, WI 53711	School	Whitney Way station	
20	Sunset Memory Gardens	7302 Mineral Point Rd, Madison, WI 53717	Cemetery	Westfield Road station	
21	La Petite Academy	202 S Gammon Rd UNIT 200, Madison, WI 53717	School	Westfield Road station	
22	James Madison Memorial High	201 S Gammon Rd, Madison, WI 53717	School	Grand Canyon Drive station	
23	Wellspring United Methodist Church	5702 S Hill Dr, Madison, WI 53705	Place of Worship	Rosa Road station	
24	Metro Believers Church	8080 Watts Rd, Madison, WI 53719	Place of Worship	Junction Road station	
25	Meriter Hospital	202 S Park St, Madison, WI 53715	Hospital/Polycl inic	East Campus station	
26	Thomas Jefferson Middle School	101 S Gammon Rd Madison WI 53717	School	Grand Canyon Drive station	
27	Beth Israel Center	1406 Mound St, Madison, WI 53711	Place of Worship	Orchard Street station	
28	Glenn Stephens Elementary School	120 S Rosa Rd Madison WI 53705	School	Rosa Road station	
29	Select Specialty Hospital-Madison	801 Braxton Place, Madison, WI 53715	Hospital/Polycl inic	East Campus Mall station	
30	Good Shepherd Catholic Parish	1204 St James Ct, Madison, WI 53715	Place of Worship	Orchard Street station	
31	Saint James Catholic Church	1204 St James Ct, Madison, WI 53715	Place of Worship	Orchard Street station	
32	Society of Friends	1704 Roberts Ct, Madison, WI 53711	Place of Worship	Orchard Street station	
33	Campus Community Church	816 Oakland Ave, Madison, WI 53711	Place of Worship	Orchard Street station	
34	Horizon High School	5003 University Ave, Madison, WI 53705	School	Orchard Street station	
35	Holy Cross Cemetery	2705 Regent St, Madison, WI 53705	Cemetery	University Bay Drive station	
36	Madison Chinese Christian Church	1510 Madison St, Madison, WI 53711	Place of Worship	Orchard Street station	
37	St Andrews Episcopal Church	1833 Regent St, Madison, WI 53726	Place of Worship	Orchard Street station	

Facility Number on Map	Existing Community Facility	Address	Purpose	Project Element	Within 200 Feet of Corridor?
38	Providence Presbyterian Church	1510 Madison St, Madison, WI 53711	Place of Worship	Orchard Street station	
39	Grace Lutheran Church	1 S Rosa Rd, Madison, WI 53705	Place of Worship	Rosa Road station	
40	Faith Community Bible Church	3 N Park St, Madison, WI 53715	Place of Worship	East Campus Mall station	
41	Chabad Lubavitch House	1722 Regent St, Madison, WI 53726	Place of Worship	Orchard Street station	
42	Randall Elementary School	1802 Regent St Madison WI 53726	School	Orchard Street station	
43	Church of Jesus Christ of Latter-Day Saints	4505 Regent St, Madison, WI 53705	Place of Worship	Segoe Road station	
44	Islamic Center of Madison	21 N Orchard St, Madison, WI 53715	Place of Worship	Orchard Street station	
45	Madison West High School	30 Ash St Madison WI 53726	School	University Bay Drive station	
46	Madison School of Music	4513 Vernon Blvd, Madison, WI 53705	School	Segoe Road station	
47	Mount Olive Lutheran Church	110 N Whitney Way, Madison, WI 53705	Place of Worship	Regent Street station	Yes
48	Norwegian American Genealogical Center & Naeseth Library	415 W Main St, Madison, WI 53703	Library	State Street station	
49	Madison Metro Board- Education	545 W Dayton St Madison WI 53703	School	East Campus Mall station	
50	Geology & Geophysics Library	1215 W Dayton St, Madison, WI 53706	Library	Orchard Street station	
51	Geology Museum	1215 W Dayton St, Madison, WI 53706	Museum	Orchard Street station	
52	Wisconsin State Law Library	120 Martin Luther King Jr Blvd, Madison, WI 53703	Library	Capitol Square station: Main Street and Carroll Street	
53	Cooperative Children's Book Center	225 N Mills St, Madison, WI 53706	Library	Orchard Street station	Yes
54	Sellery Hall	821 W Johnson St, Madison, WI 53706	College / University	East Campus Mall station	Yes
55	University of Wisconsin Theatre	821 University Ave, Madison, WI 53706	College / University	East Campus Mall station	Yes

Facility Number on Map	Existing Community Facility	Address	Purpose	Project Element	Within 200 Feet of Corridor?
56	Nieman Grant Journalism Room	821 University Ave, Madison, WI 53706	Library	East Campus Mall station	Yes
57	Aveda Institute Madison	353 E Campus Mall, Madison, WI 53715	School	East Campus Mall station	Yes
58	Lutheran Campus Center	325 N Mills St, Madison, WI 53715	Place of Worship	Orchard Street station	Yes
59	University Ave Discovery Center	1609 University Ave, Madison, WI 53726	School	Orchard Street station	
60	First Congregational United Church of Christ	1609 University Ave, Madison, WI 53726	Place of Worship	Orchard Street station	
61	Geneva Campus Church	1127 University Ave, Madison, WI 53715	Place of Worship	Orchard Street station	Yes
62	Crossing Campus Ministry	1127 University Ave, Madison, WI 53715	Place of Worship	Orchard Street station	Yes
63	The Fluno Center for Executive Education	601 University Ave, Madison, WI 53715	School	East Campus Mall station	Yes
64	Francis House Episcopal Student Center	1011 University Ave, Madison, WI 53715	Place of Worship	East Campus Mall station	Yes
65	Center For Advanced Studies in Business	601 University Ave, Madison, WI 53715	School	East Campus Mall station	Yes
66	University of Wisconsin – Business Library	975 University Ave, Madison, WI 53706	Library	East Campus Mall station	Yes
67	Luther Memorial Church	1021 University Ave, Madison, WI 53715	Place of Worship	East Campus Mall station	Yes
68	Steenbock Gallery	1922 University Ave, Madison, WI 53726	Museum	Orchard Street station	Yes
69	University of Wisconsin – Social Work Library	1350 University Ave #236, Madison, WI 53706	Library	Orchard Street station	Yes
70	First Baptist Church	518 N Franklin Ave, Madison, WI 53705	Place of Worship	University Bay Drive station	Yes
71	Madison Seventh Day Baptist	518 N Franklin Ave UNIT 206, Madison, WI 53705	Place of Worship	University Bay Drive station	Yes
72	LR Ingersoll Physics Museum	1150 University Ave, Madison, WI 53706	Museum	Orchard Street station	Yes
73	Service Memorial Institute & Bardeen Medical Laboratories	200 N Charter St, Madison, WI 53706	Hospital/Polycl inic	Orchard Street station	Yes

Facility Number on Map	Existing Community Facility	Address	Purpose	Project Element	Within 200 Feet of Corridor?
74	Legislative Reference Bureau	1 E Main St, Madison, Wl 53703	Library	Capitol Square station: Main Street and Carroll Street	Yes
75	Grace Episcopal Church	116 W Washington Ave, Madison, WI 53703	Place of Worship	Capitol Square station: Main Street and Carroll Street	Yes
76	Wisconsin State Department of Transportation Library	4822 Madison Yards Way, Madison, WI 53705	Library	Segoe Road station	
77	University of Wisconsin – Kohler Art Library	800 University Ave, Madison, WI 53706	Library	East Campus Mall station	
78	Chazen Museum of Art	800 University Ave, Madison, WI 53706	Museum	East Campus Mall station	
79	School of Music	455 N Park St, Madison, WI 53706	School	East Campus Mall station	
80	James Watrous Gallery of The Wisconsin Academy of Sciences A	201 State St, Madison, WI 53703	Museum	State Street station	Yes
81	Madison Creative Art Program	214 N Henry St, Madison, WI 53703	School	State Street station	Yes
82	Wis Technical College District Boards Assoc	22 N Carroll St #103, Madison, WI 53703	School	State Street station	Yes
83	University Of Wisconsin – Madison	702 W Johnson St #1101, Madison, WI 53715	College / University	Orchard Street station	
84	William S Middleton Memorial Veterans Hospital	2500 Overlook Terrace, Madison, WI 53705	Hospital/Polycl inic	University Bay Drive station	
85	Wisconsin Historical Museum	30 N Carroll St, Madison, WI 53703	Museum	State Street station	Yes
86	Overture Center for The Arts	201 State St, Madison, WI 53703	Museum	State Street station	Yes
87	Calvary Lutheran Church	701 State St, Madison, WI 53703	Place of Worship	East Campus Mall station	
88	Saint Paul's Catholic Center	723 State St, Madison, WI 53703	Place of Worship	East Campus Mall station	
89	Intervarsity Christian Fellowship UW Campus	731 State St, Madison, WI 53703	Place of Worship	East Campus Mall station	

Facility Number on Map	Existing Community Facility	Address	Purpose	Project Element	Within 200 Feet of Corridor?
90	Madison Museum of Contemporary Art	227 State St, Madison, WI 53703	Museum	State Street station	Yes
91	Madison Children's Museum	100 N Hamilton St, Madison, WI 53703	Museum	Capitol Square station: Mifflin Street and Pinckney Street	Yes
92	Horizon High School	5003 University Ave, Madison, WI 53705	School	Eau Claire Avenue station	
93	Little Chicks Learning Academy	2733, 601 N Whitney Way #100, Madison, WI 53705	School	Eau Claire Avenue station	
94	Capital Area Regional Planning Commission (CARPC)	100 State St, Madison, WI 53703	Government Office	Capitol Square station: Mifflin Street and Pinckney Street	Yes
95	US Forest Service – Forest Products Laboratory	1 Gifford Pinchot Dr, Madison, WI 53726	Library	University Bay Drive station	
96	State of Wisconsin Historical Society	816 State St, Madison, WI 53706	Museum	East Campus Mall station	
97	Hillel Foundation	611 Langdon St, Madison, WI 53703	Place of Worship	East Campus Mall station	
98	Holy Redeemer Catholic Church	120 W Johnson St, Madison, WI 53703	Place of Worship	State Street station	
99	Wisconsin Lutheran Chapel	220 W Gilman St, Madison, WI 53703	Place of Worship	State Street station	
100	First Unitarian Society Meeting House	900 University Bay Dr, Madison, WI 53705	Place of Worship	University Bay Drive station	
101	Meeting House Nursery School	900 University Bay Dr, Madison, WI 53705	School	University Bay Drive station	
102	Shaarei Shamayim Reconstructionist Congregation	900 University Bay Dr, Madison, WI 53705	Place of Worship	University Bay Drive station	
103	Creative Learning Preschool & Child Care Center	105 S Butler St, Madison, WI 53703	School	Blair Street station	
104	Arthur H Robinson Map Library	550 N Park St, Madison, WI 53706	Library	East Campus Mall station	
105	The Wisconsin Union Galleries University	800 Langdon St, Madison, WI 53706	Museum	East Campus Mall station	

Facility Number on Map	Existing Community Facility	Address	Purpose	Project Element	Within 200 Feet of Corridor?
106	Pyle Center UW Extension	702 Langdon St, Madison, WI 53706	College / University	East Campus Mall station	
107	Wesli-Wisconsin English	19 N Pinckney St, Madison, WI 53703	School	Capitol Square station: Mifflin Street and Pinckney Street	Yes
108	University of Wisconsin Hospital and Clinics	600 Highland Ave, Madison, WI 53792	Hospital/Polycl inic	University Bay Drive station	
109	First United Methodist Church	203 Wisconsin Ave, Madison, WI 53703	Place of Worship	Capitol Square station: Mifflin Street and Pinckney Street	
110	Adult Christian Education	315 N Carroll St, Madison, WI 53703	School	State Street station	
111	Catedral Parish of St Raphael	120 W Johnson St, Madison, WI 53703	Place of Worship	State Street station	
112	Red Caboose Child Care Center	654 Williamson St, Madison, WI 53703	School	Blair Street station	
113	Madison Public Library Central Library	201 W Mifflin St, Madison, WI 53703	Library	State Street station	Yes
114	Wisconsin Legislative Reference Bureau	1 E Main St, Madison, WI 53703	Library	Capitol Square station: Mifflin Street and Pinckney Street	
115	Saint John's Lutheran Church	322 E Washington Ave, Madison, WI 53703	Place of Worship	Blair Street station	Yes
116	F B Power Pharmacy Library	750 Highland Ave, Madison, WI 53705	Library	University Bay Drive station	
117	University of Wisconsin – Ebling Library	750 Highland Ave, Madison, WI 53705	Library	University Bay Drive station	
118	Waisman Center	1500 Highland Ave, Madison, WI 53705	Hospital/Polycl inic	University Bay Drive station	
119	Waisman Early Childhood Program	1500 Highland Ave #101, Madison, WI 53705	School	University Bay Drive station	
120	Water Resources Center	1975 Willow Dr, Madison, WI 53706	Library	Orchard Street station	
121	Shorewood Hills Elementary	1105 Shorewood Blvd Madison WI 53705	School	Shorewood Boulevard station	

Facility Number on Map	Existing Community Facility	Address	Purpose	Project Element	Within 200 Feet of Corridor?
122	Immanuel Lutheran Church LCMS	1021 Spaight St, Madison, WI 53703	Place of Worship	Paterson Street station	
123	Gates of Heaven Synagogue	302 E Gorham St, Madison, WI 53706	Place of Worship	Capitol Square station: Mifflin Street and Pinckney Street	
124	Wisconsin Literacy	211 S Paterson St # 170, Madison, WI 53703	School	Paterson Street station	
125	Madison Church & Capital City Sanctuary Chr-God	1103 Jenifer St, Madison, WI 53703	Place of Worship	Baldwin Street station	
126	Lapham Elementary School	1045 E Dayton St Madison WI 53703	School	Paterson Street station	
127	Red Caboose School Age Program	1501 Jenifer St, Madison, WI 53703	School	Baldwin Street station	
128	Marquette Elementary School	1501 Jenifer St Madison WI 53703	School	Baldwin Street station	
129	Christ Presbyterian Church	944 E Gorham St, Madison, WI 53703	Place of Worship	Paterson Street station	
130	O'Keeffe Middle School	510 S Thornton Ave Madison WI 53703	School	First Street station	
131	Bethany Evangelical Free Church	301 Riverside Dr, Madison, WI 53704	Place of Worship	First Street station	
132	Tenney Nursery & Parent Center	1321 E Mifflin St # 101, Madison, WI 53703	School	Baldwin Street station	
133	Trinity Lutheran Church	1904 Winnebago St, Madison, WI 53704	Place of Worship	First Street station	
134	Big Oak Child Care Center	2030 Winnebago St, Madison, WI 53704	School	Fourth Street station	
135	Plymouth Church of Christ	2401 Atwood Ave, Madison, WI 53704	Place of Worship	Fourth Street station	
136	Zion Lutheran Church	2165 Linden Ave, Madison, WI 53704	Place of Worship	Fourth Street station	
137	Bread of Life Anglican Church	2165 Linden Ave, Madison, WI 53704	Place of Worship	Fourth Street station	
138	St Bernard Catholic Church	2450 Atwood Ave, Madison, WI 53704	Place of Worship	Milwaukee- North Street station	
139	Madison East High School	2222 E Washington Ave Madison WI 53704	School	Fourth Street station	

Facility Number on Map	Existing Community Facility	Address	Purpose	Project Element	Within 200 Feet of Corridor?
140	James Reeb Unitarian Universalist Congregation	2146 E Johnson St, Madison, WI 53704	Place of Worship	Fourth Street station	
141	Assumption Greek Orthodox Church	11 N 7th St, Madison, Wl 53704	Place of Worship	Milwaukee- North Street station	Yes
142	Emerson Elementary School	2421 E Johnson St, Madison, WI 53704	School	Milwaukee- North Street station	
143	Madison Public Library – Hawthorne Library	2707 E Washington Ave, Madison, WI 53704	Library	Milwaukee- North Street station	Yes
144	Bashford United Methodist Church	329 North St, Madison, WI 53704	Place of Worship	Milwaukee- North Street station	
145	Claudis Kids Daycare	3131 E Washington Ave, Madison, WI 53704	School	Melvin Court - Rethke Avenue station	Yes
146	Ridgeway Church	3245 E Washington Ave, Madison, WI 53704	Place of Worship	Melvin Court - Rethke Avenue station	Yes
147	Sunny Ridge Kids	3245 E Washington Ave, Madison, WI 53704	School	Melvin Court - Rethke Avenue station	Yes
148	Chapel of Faith Anglican Church	3529 E Washington Ave, Madison, WI 53704	Place of Worship	Melvin Court - Rethke Avenue station	Yes
149	Hawthorne Elementary School	3344 Concord Ave Madison WI 53714	School	Wright Street- Fair Oaks Avenue station	
150	Lighthouse Kids	1356 Mac Arthur Rd, Madison, WI 53714	School	Mendota Street station	
151	Head Start Dane County Parent Council	8 Straubel Ct, Madison, WI 53704	School	Wright Street- Fair Oaks Avenue station	Yes
152	Christ The Solid Rock Baptist Church	4200 Buckeye Rd, Madison, WI 53716	Place of Worship	Mendota Street station	
153	Islamic Center of East Madison	4002 Lien Rd, Madison, WI 53704	Place of Worship	Thierer Road- Portage Avenue station	

Facility Number on Map	Existing Community Facility	Address	Purpose	Project Element	Within 200 Feet of Corridor?
154	Madison Area Technical College – Truax Library	1701 Wright St, Madison, WI 53704	Library	Anderson Street station	
155	Madison Area Technical College	1701 Wright St, Madison, WI 53704	School	Anderson Street station	
156	Victory Center Church	1711 Thierer Rd, Madison, WI 53704	Place of Worship	Thierer Road- Portage Avenue station	
157	Madison College Community Clinic	1705 Hoffman St, Madison, WI 53704	Hospital/Polycl inic	Anderson Street station	
158	Barbie's Home Child Care Center	2106 Sunnyside Crescent, Madison, WI 53704	School	Thierer Road- Portage Avenue station	
159	Eastside Lutheran School	2310 Independence Ln, Madison, WI 53704	School	Independence Lane station	
160	Salvation Army	4636 E Washington Ave, Madison, WI 53704	Place of Worship	East Springs Drive station	Yes
161	Madison Baptist Church	2323 Portage Rd, Madison, WI 53704	Place of Worship	Independence Lane station	
162	Wisconsin Realtors Association	4801 Forest Run Rd # 201, Madison, WI 53704	School	East Springs Drive station	
163	UW Med Flight	600 Highland Ave, Madison, WI 53792	Hospital/Polycl inic	University Bay Drive station	
164	Village of Shorewood Hills Police Department	810 Shorewood Blvd, Madison, WI 53705	Police	Shorewood Boulevard station	Yes
165	City of Madison Police Department	211 S Carroll St, Madison, WI 53703	Police	Capitol Square station: Main Street and Carroll Street	
166	Dane County Sheriff's Office	115 W Doty St, Madison, WI 53703	Police	Capitol Square station: Main Street and Carroll Street	
167	University of Wisconsin Police Department	1429 Monroe St, Madison, WI 53711	Police	Orchard Street station	
168	State Capitol Police	17 W Main St #301, Madison, WI 53702	Police	Capitol Square station: Main Street and Carroll Street	Yes

Facility Number on Map	Existing Community Facility	Address	Purpose	Project Element	Within 200 Feet of Corridor?
169	City of Madison FD 8	3945 Lien Rd, Madison, WI 53704	Fire Department	Thierer Road- Portage Avenue station	
170	City of Madison FD 9	201 N Midvale Blvd, Madison, WI 53705	Fire Department	Segoe Road station	
171	City of Madison FD 1	314 W Dayton St, Madison, WI 53703	Fire Department	State Street station	Yes
172	City of Madison FD 3	1217 Williamson St, Madison, WI 53703	Fire Department	Baldwin Street station	
173	City of Madison FD 4	1437 Monroe St, Madison, WI 53711	Fire Department	Orchard Street station	
174	City of Madison FD 2	421 Grand Canyon Dr, Madison, WI 53719	Fire Department	Grand Canyon Drive station	
175	John Muir Elementary	6602 Inner Dr Madison WI 53705	School	Grand Canyon Drive station	
176	Hamilton Middle School	4801 Waukesha St Madison WI 53705	School	Regent Street station	
177	Van Hise Elementary School	4747 Waukesha St Madison WI 53705	School	Segoe Road station	
178	Calvary Cemetery	2705 Regent St, Madison, WI 53705	Cemetery	University Bay Drive station	
179	Resurrection Cemetery	2705 Regent St, Madison, WI 53705	Cemetery	University Bay Drive station	
180	State of Wisconsin Probation & Parole Offices	5706 Odana Rd # 2, Madison, WI 53719	Government Office	West Transfer Point station	
181	US Geological Survey	505 Science Dr A, Madison, WI 53711	Government Office	Whitney Way station	
182	US Army Corporation of Engineers	559 D'onofrio Dr # 200, Madison, WI 53719	Government Office	High Point Road station	
183	Madison Housing Operations	702 Braxton Place, Madison, WI 53715	Government Office	East Campus Mall station	
184	US Food & Drug Administration	700 Regent St # 202, Madison, WI 53715	Government Office	East Campus Mall station	
185	US Small Business Administration	740 Regent St #100, Madison, WI 53715	Government Office	East Campus Mall station	
186	US Labor Department	740 Regent St # 104, Madison, WI 53715	Government Office	East Campus Mall station	

Facility Number on Map	Existing Community Facility	Address	Purpose	Project Element	Within 200 Feet of Corridor?
187	Air Force ROTC	1433 Monroe St, Madison, WI 53711	Government Office	Orchard Street station	
188	Dane County Courthouse	215 S Hamilton St, Madison, WI 53703	Government Office	Capitol Square station: Main Street and Carroll Street	
189	Wisconsin Department of Health Services	1 W Wilson St, Madison, WI 53703	Government Office	Capitol Square station: Main Street and Carroll Street	
190	Madison Municipal Building	215 Martin Luther King Jr Blvd, Madison, WI 53703	Government Office	Capitol Square station: Main Street and Carroll Street	
191	Minority Business Development	201 W Washington Ave, Madison, WI 53703	Government Office	Capitol Square station: Main Street and Carroll Street	
192	Wisconsin Housing & Economic Development Authority (WHEDA)	201 W Washington Ave UNIT 700, Madison, WI 53703	Government Office	Capitol Square station: Main Street and Carroll Street	
193	Tourism Department	201 W Washington Ave, Madison, WI 53703	Government Office	Capitol Square station: Main Street and Carroll Street	
194	City-County Building	210 Martin Luther King Jr Blvd, Madison, WI 53703	Government Office	Capitol Square station: Main Street and Carroll Street	
195	Wisconsin Department of Justice	17 W Main St, Madison, WI 53703	Government Office	Capitol Square station: Main Street and Carroll Street	Yes
196	US Attorney Office	222 W Washington Ave #700, Madison, WI 53703	Government Office	State Street station	
197	State of Wisconsin Administration Building	101 E Wilson St, Madison, WI 53703	Government Office	Capitol Square station: Main Street and Carroll Street	
198	US Representative Mark Pocan	10 E Doty St #405, Madison, WI 53703	Government Office	Capitol Square station: Main	_

Facility Number on Map	Existing Community Facility	Address	Purpose	Project Element	Within 200 Feet of Corridor?
				Street and Carroll Street	
199	Wisconsin Department of Transportation	4822 Madison Yards Way, Madison, WI 53705	Government Office	Segoe Road station	
200	Wisconsin Supreme Court	16 East State Capitol, Madison, WI 53701	Government Office	Capitol Square station: Main Street and Carroll Street	Yes
201	US Agricultural Research Service	502 Walnut St, Madison, WI 53726	Government Office	University Bay Drive station	
202	Wisconsin State Capitol	2 E Main St, Madison, WI 53703	Government Office	Capitol Square station: Main Street and Carroll Street	Yes
203	State of Wisconsin Public Service Commission	4822 Madison Yards Way, Madison, WI 53705	Government Office	Eau Claire Avenue station	
204	US Agricultural Research Service	1575 Linden Dr, Madison, WI 53706	Government Office	Orchard Street station	
205	Wisconsin Veterans Museum	30 W Mifflin St, Madison, WI 53703	Museum	Capitol Square station: Mifflin Street and Pinckney Street	Yes
206	Land Commissioner	125 S Webster St # 200, Madison, WI 53703	Government Office	Capitol Square station: Main Street and Carroll Street	
207	US Animal Plant/Health Inspection	1 Gifford Pinchot Dr, Madison, WI 53726	Government Office	University Bay Drive station	
208	Wisconsin Department of Natural Resources	101 S Webster St, Madison, WI 53707	Government Office	Capitol Square station: Main Street and Carroll Street	
209	US Army ROTC	1910 Linden Dr, Madison, WI 53706	Government Office	Orchard Street station	
210	Cartographer's Office	550 N Park St, 384 Science Hall, Madison, WI 53706	Government Office	East Campus Mall station	
211	Wisconsin Department of Workforce Development	201 E Washington Ave, Madison, WI 53703	Government Office	Capitol Square station: Mifflin	Yes

Facility Number on Map	Existing Community Facility	Address	Purpose	Project Element	Within 200 Feet of Corridor?
				Street and Pinckney Street	
212	Wisconsin Ethics Commission	101 E Wilson St #127, Madison, WI 53703	Government Office	Capitol Square station: Mifflin Street and Pinckney Street	
213	State of Wisconsin Probation & Parole Offices	512 E Washington Ave, Madison, WI 53703	Government Office	Blair Street station	Yes
214	Metro Transit System	1-35 S Ingersoll St, Madison, WI 53703	Government Office	Baldwin Street station	Yes
215	Wisconsin Department of Corrections	3099 E Washington Ave, Madison, WI 53707	Government Office	Marquette Street station	
216	Army National Guard	1954 Pearson St, Madison, WI 53704	Government Office	Wright Street – Fair Oaks Avenue station	Yes
217	US Army Reserve Center	3039 Wright St, Madison, WI 53704	Government Office	Wright Street – Fair Oaks Avenue station	Yes
218	Madison Housing Operations	9 Straubel Ct # 404, Madison, WI 53704	Government Office	Wright Street – Fair Oaks Avenue station	Yes
219	Wisconsin Department of Transportation – Southwest Region Office	2101 Wright St, Madison, WI 53704	Government Office	Anderson Street station	
220	Turkish American Cultural Center of Madison	437 S Yellowstone Dr #110, Madison, WI 53719	Community Center	Island Drive station	
221	Jewish Federation of Madison	6434 Enterprise Ln, Madison, WI 53719	Community Center	Island Drive station	
222	Shorewood Hills Community Center	Post Farm Park, 901 Swarthmore Ct, Madison, WI 53705	Community Center	Shorewood Boulevard station	
223	Madison School & Community Recreation	3802 Regent St, Madison, WI 53705	Community Center	University Bay Drive station	
224	Neighborhood House Community Center	29 S Mills St, Madison, WI 53715	Community Center	Orchard Street station	
225	Monona Terrace Community and Convention Center	1 John Nolen Dr, Madison, WI 53703	Community Center	Capitol Square station: Main	

Facility Number on Map	Existing Community Facility	Address	Purpose	Project Element	Within 200 Feet of Corridor?
				Street and Carroll Street	
226	Goodman Community Center	214 Waubesa St, Madison, WI 53704	Community Center	Milwaukee- North Street station	
227	East Madison Community Center	8 Straubel Ct, Madison, WI 53704	Community Center	Anderson Street station	
228	US Navy ROTC	1610 University Ave, Madison, WI 53726	College / University	Orchard Street station	Yes
229	Wil-Mar Neighborhood Center	953 Jenifer St, Madison, WI 53703	Community Center	Paterson Street station	
230	Chabad at the University of Wisconsin	223 W Gilman St, Madison, WI 53703	Place of Worship	State Street station	Yes
231	Darul Iman	638 Grand Canyon Dr, Madison, WI 53719	Place of Worship	Grand Canyon Drive station	
232	SSM Health Emergency Center	2840 O'Keeffe Ave, Sun Prairie, WI 53590	Hospital/Polycl inic	Sun Prairie Park-and-Ride	
233	All Saints Neighborhood Church	511 Commerce Dr, Madison, WI 53719	Place of Worship	Junction Road station	
234	Metro Believers Church	364 Junction Rd, Madison, WI 53717	Place of Worship	Junction Road station	
235	Lussier Community Education Center	55 S Gammon Rd, Madison, WI 53717	Community Center	Grand Canyon Drive station	
236	Capital High Westside	202 S Gammon Rd, Madison, WI 53717	School	Westfield Road station	
237	Red Village Church	5202 Regent St, Madison, WI 53705	Place of Worship	Regent Street station	Yes
238	Community Service Center	517 N Segoe Rd # 201, Madison, WI 53705	Community Center	Segoe Road station	
239	Kohl Center	601 W Dayton St, Madison, WI 53703	College / University	East Campus Mall station	
240	Blackhawk Church – Downtown	365 E Campus Mall, Madison, WI 53715	Place of Worship	East Campus	Yes
241	Wisconsin Council of Churches	30 W Mifflin St #602, Madison, WI 53703	Place of Worship	Capitol Square station: Mifflin Street and Pinckney Street	
242	St. Patrick Church – Cathedral Parish	404 E Main St, Madison, WI 53703	Place of Worship	Blair Street station	

Facility Number on Map	Existing Community Facility	Address	Purpose	Project Element	Within 200 Feet of Corridor?
243	Journey Church Madison	214 Waubesa St, Madison, WI 53704	Place of Worship	Milwaukee- North Street station	
244	Boys Scouts of America	5846 Manufacturers Dr, Madison, WI 53704	Community Center	Metro Satellite Maintenance Facility	
245	Armed Forces Reserve Center	6001 Manufacturers Dr, Madison, WI 53704	Government Office	Metro Satellite Maintenance Facility	

Table 5: Parks and Recreational Areas Within the Study Area

Park Name	Project Element	Within 200 Feet of Corridor?
Hillpoint Park	Junction Road	
Haen Family Park	High Point Road	
Walnut Grove Park	Westfield Road	
Mineral Point Park	Grand Canyon Drive	
Nautilus Point Park	Island Drive	Yes
Owen Conservation Park	Island Drive	
Garner Park	Whitney Way – Mineral Point Road	Yes
Segoe Park	Whitney Way – Mineral Point Road	
Odana School Park	West Transfer Point	
Slate (William) Park	West Transfer Point	
Bordner Park	Regent Street	
Glen Oak Hills Park	Regent Street	
Hampton Court Park	Regent Street	
Indian Hills Park	Eau Claire Avenue	
Rennebohm Park	Eau Claire Avenue	
Spring Harbor Park	Eau Claire Avenue	
Lucia Crest Park	Midvale Boulevard	
Hoyt Park	Shorewood Boulevard	
Owen Parkway	Shorewood Boulevard	
Quarry Park	Shorewood Boulevard	
Stevens Street Park	University Bay Drive	
Breese Terrace Triangle	Orchard Street	
Olive Jones Park	Orchard Street	
Edward Klief Park	Orchard Street	
Brittingham Park	East Campus Mall	
Proudfit Park	East Campus Mall	
Peace (Elizabeth Link) Park	State Street	Yes
Law Park	Main and Carroll (Capitol Square)	
Period Gardens	Mifflin and Pinckney (Capitol Square)	
Pinckney (North) Street End	Mifflin and Pinckney (Capitol Square)	
Blount Street (South) Street End	Blair Street	
James Madison Park	Blair Street	
Kerr McGree Triangle Park	Blair Street	
B.B. Clarke Beach Park	Paterson Street	

Park Name	Project Element	Within 200 Feet of Corridor?
Breese Stevens Athletic Field	Paterson Street	Yes
Brearly Street (South) Street End	Paterson Street	
Giddings Park	Paterson Street	
Livingston Street (South) Street End	Paterson Street	
McPike Park	Paterson Street	
Patterson Street (North) Street End	Paterson Street	
Reynolds Park	Paterson Street	
Few Street (South) Street End	Baldwin Street	
Ingersoll Street (South) Street End	Baldwin Street	
McPike Park	Baldwin Street	
Tenney Park	Baldwin Street	
Burr Jones Park	First Street	Yes
Emerson East Park	First Street	
Filene Park	First Street	
Yahara Place Park	First Street	
Yahara River Parkway	First Street	Yes
Demetral Park	Fourth Street	
Hawthorne Park	Fourth Street	
Wirth Court Park	Milwaukee – North Street	
Dixon Open Space	Marquette Street	
Eken Park	Marquette Street	
McCormick Park	Marquette Street	
Roger (George) Park	Marquette Street	
Washington Manor Park	Marquette Street	
Worthington Park	Marquette Street	
Carpenter Ridgeway Park	Melvin Court – Rethke Avenue	
Brigham Park	Mendota Street	
Mayfair Park	Mendota Street	
Reindahl (Amund) Park	Thierer Road – Portage Avenue	Yes
Sandburg Woods	East Springs Drive	
Northeast Park	Sun Prairie Park-and-Ride	
Thoreau Park	Sun Prairie Park-and-Ride	



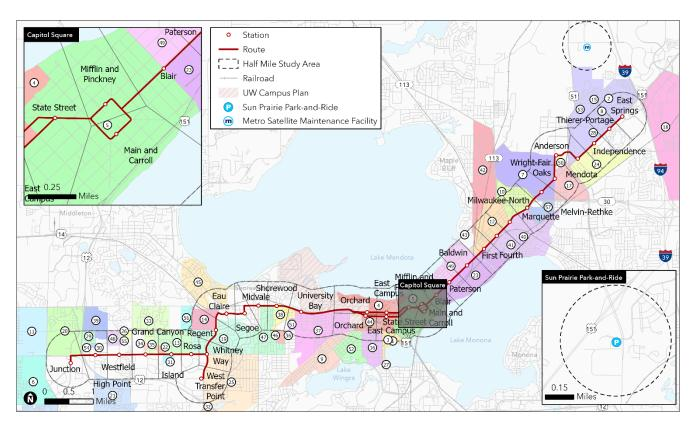


Table 6: Neighborhood Associations

Map Number	Neighborhood Association	Stations or Project Elements
1	Bayview Foundation Inc.	Junction Road station
2	Bluff Acres Neighborhood Association	East Springs Drive, Independence Lane, and Thierer Road – Portage Avenue stations
3	Brittingham Apartments Resident's Association	East Campus Mall station
4	Campus Area Neighborhood Association	East Campus Mall, Orchard Street, and State Street stations
5	Capitol Neighborhoods	Blair Street, East Campus Mall, Main and Carroll (Capitol Square), Mifflin and Pinckney (Capitol Square), and State Street stations
6	Cardinal Glenn Neighborhood Association	Junction Road station
7	Carpenter-Ridgeway Neighborhood Association	Anderson Street, Marquette Street, Melvin Court – Rethke Avenue, and Wright Street – Fair Oaks Avenue station
8	Clarendon Hills Homeowners Association	Independence Lane station
9	Dudgeon-Monroe Neighborhood Association	Orchard Street station

Map Number	Neighborhood Association	Stations or Project Elements
10	Eken Park Neighborhood Association	Marquette Street, Melvin Court - Rethke Avenue, and Milwaukee-North Street stations
11	Elderberry Neighborhood Association	Junction Road station
12	Emerson East Neighborhood Association	First Street, Fourth Street, and Milwaukee-North Street stations
13	Faircrest Neighborhood Association	Grand Canyon Drive, Island Drive, and Rosa Road stations
14	Glen Oak Hills Neighborhood Association	Eau Claire Avenue, Regent Street, and Rosa Road stations
15	Greater Sandburg Neighborhood Association	Anderson Street, East Springs Drive, Independence Lane, Mendota Street, and Thierer Road– Portage Avenue stations; Metro Satellite Maintenance Facility
16	Greenbush Neighborhood Association	East Campus Mall and Orchard Street stations
17	Hawthorne Neighborhood Association	Anderson Street, Melvin Court-Rethke Avenue, Mendota Street, and Wright Street–Fair Oaks Avenue stations
18	High Crossing Neighborhood Association	East Springs Drive station
19	Hill Farms, University Neighborhood Association	Eau Claire Avenue, Regent Street, Rosa Road, Segoe Road, and Whitney Way – Mineral Point Road stations
20	Junction Ridge Neighborhood Association	Junction Road and High Point Road stations
21	Madison West Neighborhood Association	High Point Road and Westfield Road stations
22	Marbella Condominium Association	Grand Canyon Drive and Island Drive stations
23	Marquette Neighborhood Association	Baldwin Street, Blair Street, First Street, Fourth Street, and Paterson Street stations
24	Mayfair Park Neighborhood Association	Independence Lane, Mendota Street, and Thierer Road – Portage Avenue stations
25	Midvale Heights Community Association	West Transfer Point and Whitney Way – Mineral Point Road stations
26	Millstone Neighborhood Association	Westfield Road station
27	Monona Bay Neighborhood Association	East Campus Mall station
28	Norman Acres Neighborhood Association	Independence Lane and Thierer Road – Portage Avenue stations
29	Oakbridge Community Neighborhood Association	High Point Road station

Map Number	Neighborhood Association	Stations or Project Elements	
30	Oakbridge Condominium Association	High Point Road station	
31	Oakwood Village Association	Island Drive station	
32	Orchard Ridge Neighborhood Association	West Transfer Point station	
33	Parkwood Hills Community Association	Grand Canyon Drive and Island Drive stations	
34	Parkwood Village Homeowners Association	Grand Canyon Drive station	
35	Parkwood West Condominium Association	Grand Canyon Drive station	
36	Radio Park Neighborhood Association	Shorewood Boulevard and University Bay Drive stations	
37	Regent Neighborhood Association	Orchard Street and University Bay Drive stations	
38	Rocky Bluff Neighborhood Association	Shorewood Boulevard and University Bay Drive stations	
39	Sauk Creek Neighborhood Association	High Point Road and Westfield Road stations	
40	Schenk-Atwood Revitalization Association	First Street, Fourth Street, and Milwaukee-North Street stations	
41	Schenk-Atwood-Starkweather- Yahara Neighborhood Association	First Street, Fourth Street, Marquette Street, Melvin Court- Rethke Avenue, and Milwaukee-North Street stations	
42	Sherman Neighborhood Association	First Street and Fourth Street stations	
43	Sherman Terrace Association	First Street station	
44	South Campus Property Owners Association	East Campus Mall and Orchard Street stations	
45	Spring Harbor Neighborhood Association	Eau Claire Avenue and Segoe Road stations	
46	Sunset Hills Neighborhood Association	Shorewood Boulevard and University Bay Drive stations	
47	Sunset Village Neighborhood Association	Midvale Boulevard, Segoe Road, and Shorewood Boulevard stations	
48	Tamarack Trails Community Condominium Association	Westfield Road station	
49	Tenney-Lapham Neighborhood Association	Baldwin Street, Blair Street, First Street, and Paterson Street stations	
50	Truax Neighborhood Association	Anderson Street station	

Map Number	Neighborhood Association	Stations or Project Elements
	VanChaMasShe Neighborhood	
51	Association	University Bay Drive station
52	Vilas Neighborhood Association	Orchard Street station
	Westchester Gardens	Anderson Street, Independence Lane, Mendota Street, and
53	Neighborhood Association	Thierer Road – Portage Avenue stations; Metro Satellite Maintenance Facility
	Westview Meadows	
54	Condominium Association	High Point Road station
55	Wexford Ridge Neighborhood	Grand Canyon Drive and Westfield Road stations
	Wisconsin Co-op Housing	
56	Association	Island Drive, Regent Street, and Rosa Road stations
	Worthington Park	
57	Neighborhood Association	Marquette Street and Melvin Court-Rethke Avenue stations

4. Environmental Consequences

4.1. No Build Alternative

Under the No Build Alternative, construction and operation of the Madison East-West BRT Project would not occur, and related impacts to community facilities would not be observed. Community resources throughout the study area would reflect existing conditions.

4.2. Build Alternative

Under the Build Alternative, the Madison East-West BRT Project would be constructed, and changes would occur during the construction and operation of the project.

4.2.1. Operating Phase Impacts

During the operating phase, change would result from the presence of new BRT infrastructure and buses, with most change occurring proximate to the dedicated guideway and stations.

Visual Changes

Several views with high visual quality were identified along the corridor, including historic sites/districts and parks. Potential medium contrast visual impacts were found at the Junction Road Park-and-Ride with construction of a new park and ride lot on undeveloped land. These visual impacts are not expected to adversely affect community facilities within 200 feet of the corridor. The visual impacts are discussed further in Chapter 9, Visual Quality.

Noise Impacts

No long-term noise impacts were identified for the project. Therefore, no long-term noise impacts to community facilities within 200 feet of the corridor would occur. The noise impacts are discussed further in Chapter 10, Noise.

Right-of-Way Impacts

Right-of-way impacts were found for the community facilities listed in Table 7 and are discussed further in Appendix H: Acquisitions Technical Report. Minimal permanent right-of-way and temporary easement impacts to six community facilities include slivers of land directly adjacent the current right-of-way, but these are not expected to adversely affect these community facilities. "Facility Number on Map" refers to the maps in Figure 3 through Figure 6. Potential impacts to parks are discussed in Appendix L: Parkland Technical Report.

Facility Number on Map	Community Facility	Impact
22	James Madison Memorial High, 201 S Gammon Rd, Madison, WI 53717	The project would require an approximately 9,197 sq. ft. temporary easement on the southern edge of the property owned by the Madison Metro School District to reconstruct the existing sidewalk along Mineral Point Road as a shared-use path.
139	Madison East High School, 2222 E Washington Ave, Madison, WI 53704	The project would require an approximately 293-sq. ft. temporary easement on the property owned by the Madison Metro School District to improve curb ramps at the southeastern and southwestern corners of the property.

Table 7: Right-of-Way Impacts to Community Facilities

Facility Number on Map	Community Facility	Impact
154	Madison Area Technical College - Truax Library, 1701 Wright St, Madison, WI 53704	The project would impact approximately 1,154 sq. ft. on the southern edge of the property owned by the Dane County Truax Air Park. Approximately 989 sq. ft. would be for a permanent acquisition and approximately 165 sq. ft. for a temporary easement to construct the westbound Anderson Street station and improve an existing curb ramp.
155	Madison Area Technical College, 1701 Wright St, Madison, WI 53704	The project would impact approximately 1,154 sq. ft. on the southern edge of the property owned by the Dane County Truax Air Park. Approximately 989 sq. ft would be for a permanent acquisition and approximately 165 sq. ft. for a temporary easement to construct the westbound Anderson Street station and improve an existing curb ramp.
	Garner Park, 333 S Rosa Rd, Madison, WI 53705	The project would impact approximately 0.6 acres (25,419 sq. ft.) on the southern edge of the property owned by City of Madison Parks. Approximately 11,774 sq. ft. would be for a permanent acquisition and approximately 13,645 sq. ft. for a temporary easement to reconstruct the existing sidewalk along Mineral Point Road as a shared-use path.
	Nautilus Point Park, 321 Nautilus Dr, Madison, WI 53705	The project would require approximately 4,767 sq. ft. of temporary easement on the southern edge of the property owned by the City of Madison Parks to reconstruct the existing sidewalk along Mineral Point Road as a shared-use path.

Access to Community Facilities

Local service along the East-West BRT route would be reduced when the project begins operating. Residents would have to walk farther to access transit service because BRT would make fewer stops than local service did and because the East-West BRT route is more direct than local routes, reducing the geographic coverage of transit service. However, people in these neighborhoods would be able to access more destinations in less time via transit because the service is faster, more frequent, and more reliable; thus, access to community facilities would not be impacted by implementation of the project.

4.2.2. Construction Phase Impacts

There are 31 community facilities within 200 feet of the corridor with primary access along Junction Road, Mineral Point Road, Whitney Way, Sheboygan Avenue, Segoe Road, University Avenue, Campus Drive, Johnson Street, State Street, Capitol Square, East Washington Avenue, Wright Street, Anderson Street, and Mendota Street. These facilities may experience temporary construction impacts for up to one construction season, which would last for six to eight months.

Although temporary in nature, construction phase impacts may affect community facilities and neighborhood cohesion. Detours may increase traffic through residential neighborhoods or change access to community facilities, and parking closures may change access to these facilities as well. Similarly, sidewalk closures and detours may affect pedestrian traffic patterns. Construction impacts such as increased levels of noise and dust may temporarily affect neighborhood character, primarily in areas that are relatively quiet. The presence of large construction equipment may be perceived as visually disruptive, resulting in temporary effects to community character, particularly in residential settings. Construction phase impacts are discussed in greater detail in Chapter 22, Impacts Caused by Construction.

4.2.3. Impacts Beyond 200 Feet but Within One-Half Mile of the Proposed Alignment

Consideration of visual, noise, right-of-way, and construction impacts determined that the East-West BRT Project would not have impacts to community facilities beyond 200 feet but within one-half mile of the corridor based on their distance from the proposed alignment. Rather, the project improves access to community facilities and destinations throughout the corridor by creating a reliable, fast, and frequent transit connection.

In addition, the project proposes to reconstruct the existing sidewalk facility along Mineral Point Road as a shared-use path; an improvement that would help foster an all ages and all abilities bike network in the city. This connection would improve multimodal access to community facilities along Mineral Point Road.

5. Mitigation Measures

The City of Madison does not anticipate adverse impacts to community facilities along the corridor, therefore, does not propose additional avoidance, minimization, or mitigation measures for the corridor.