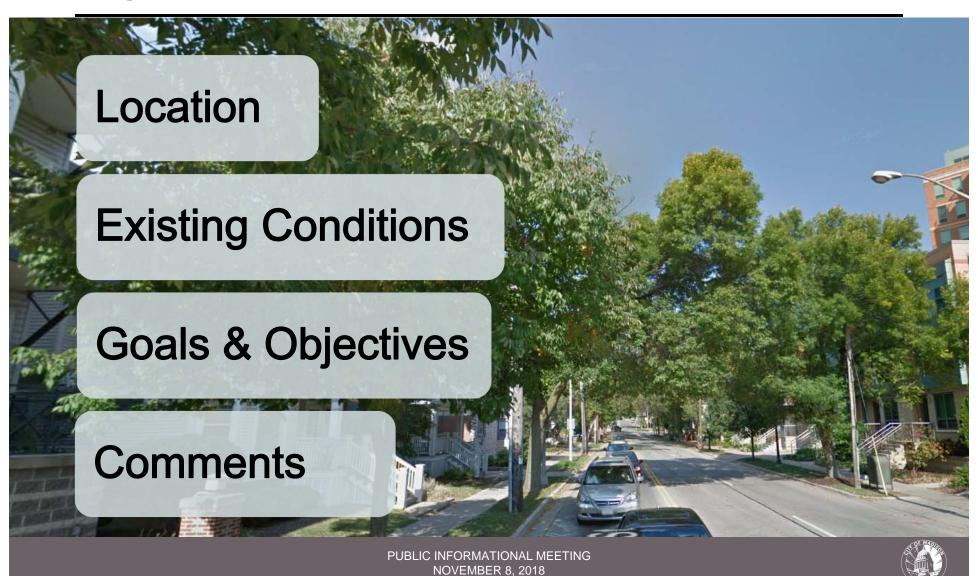


WILSON STREET

Public Informational Meeting MMB Room 260 November 8, 2018

Agenda



Study Limit Location





Location





Existing Conditions

Wilson St

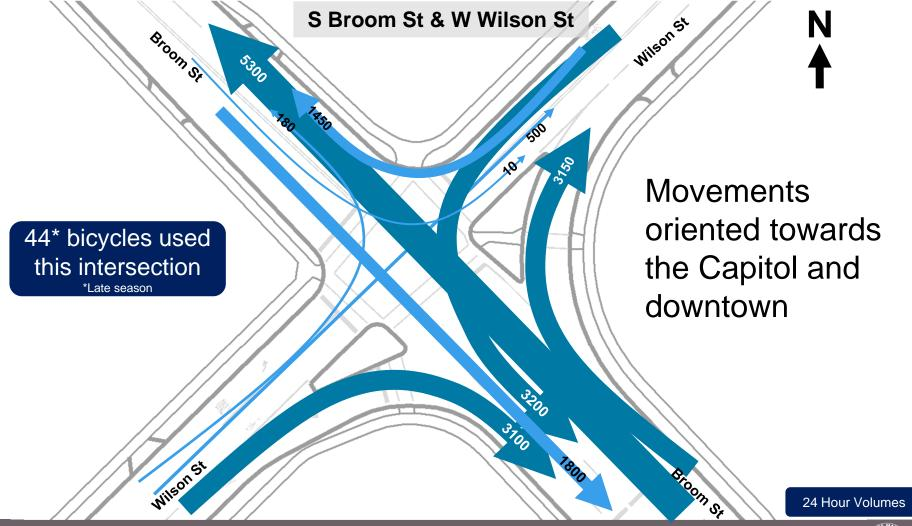


Traffic Volumes



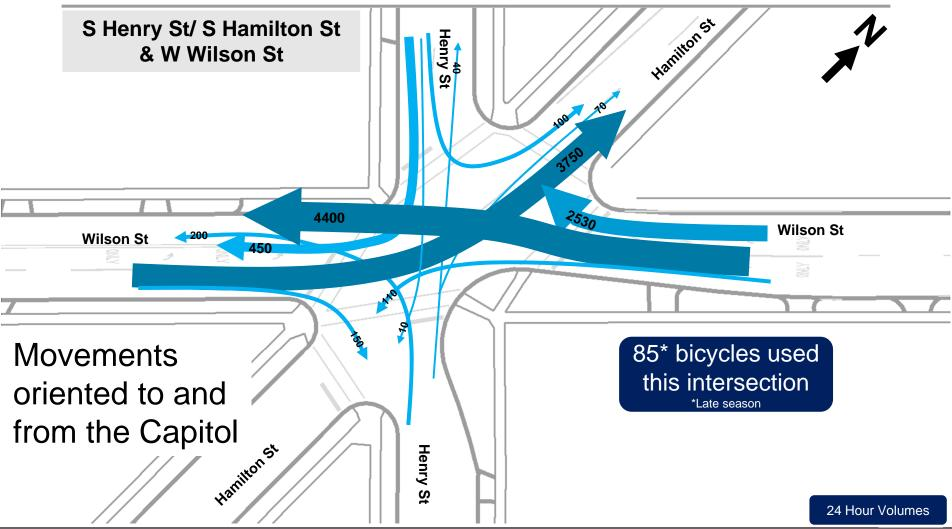


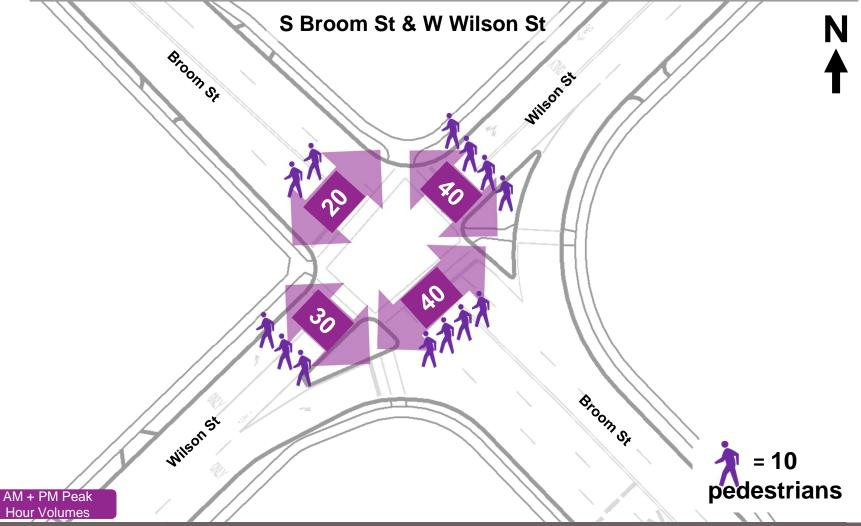
Traffic Movement Volumes



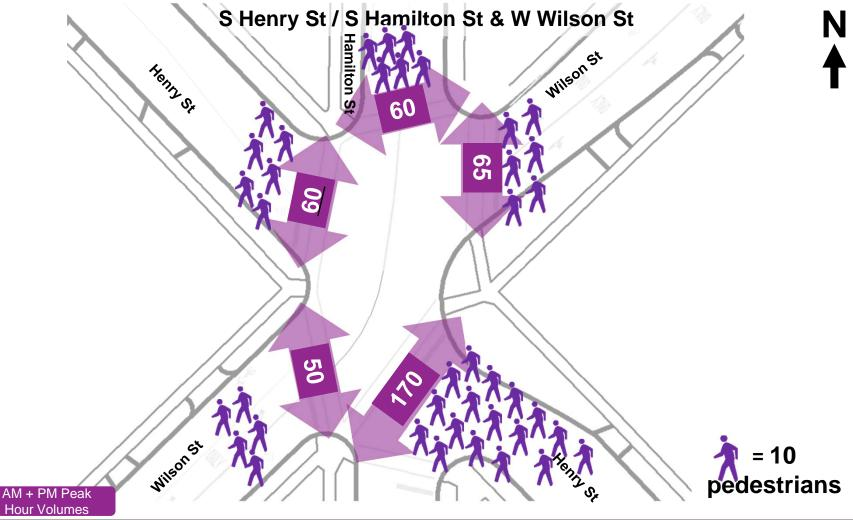


Traffic Movement Volumes

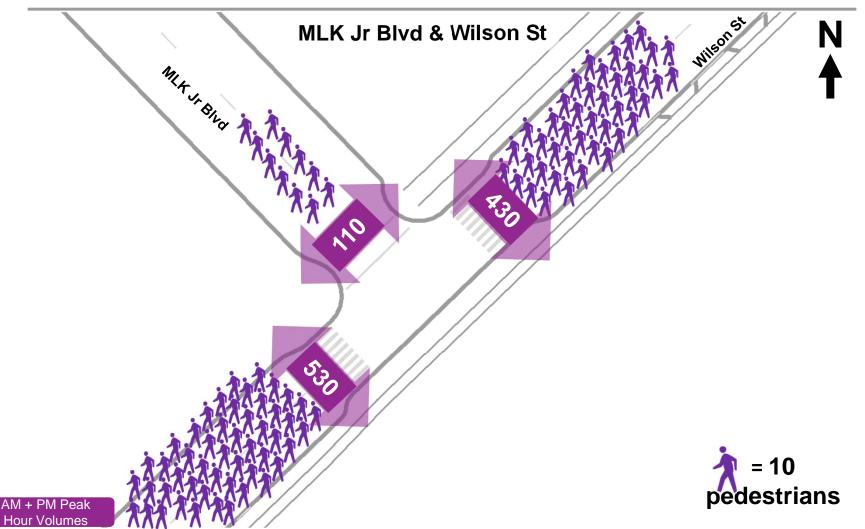




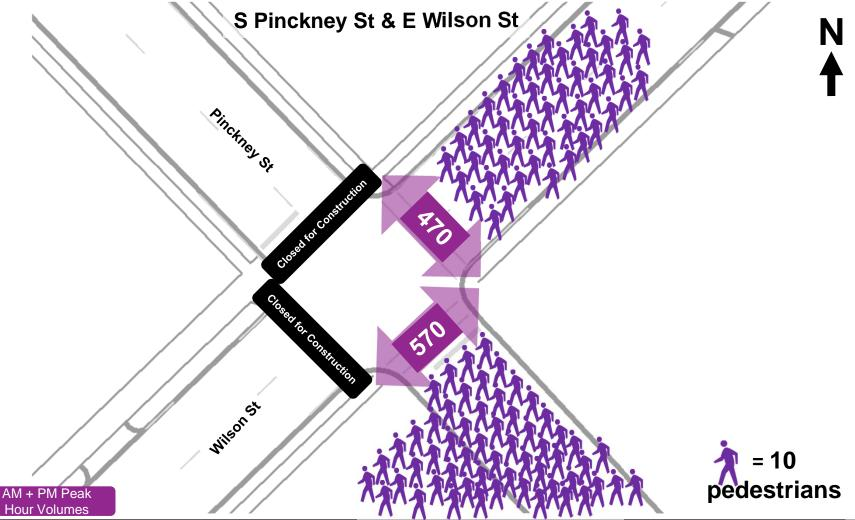




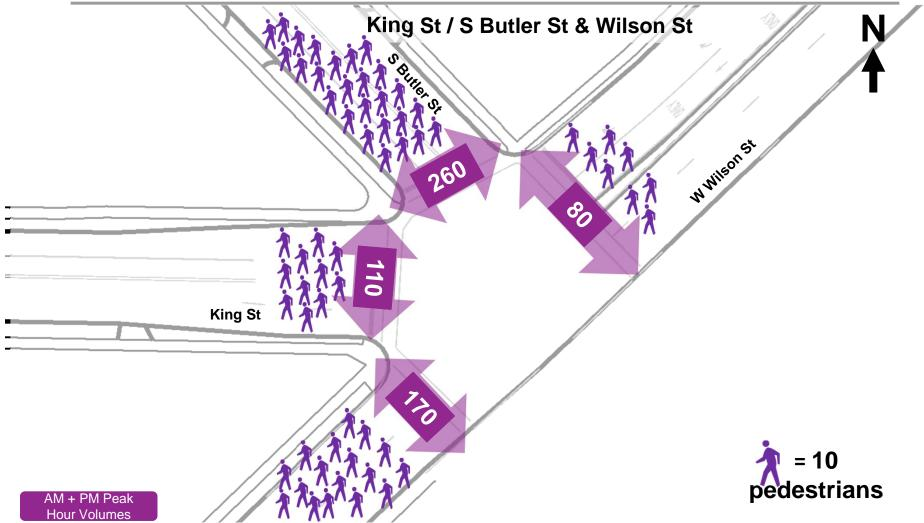






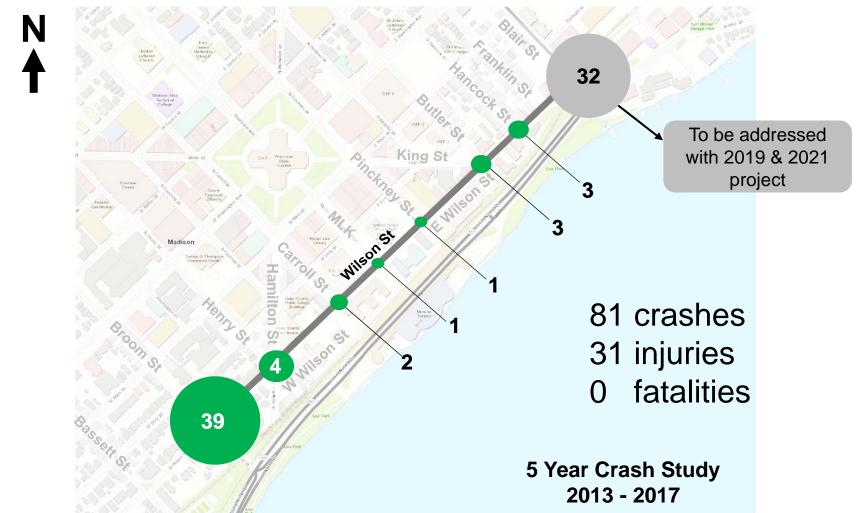








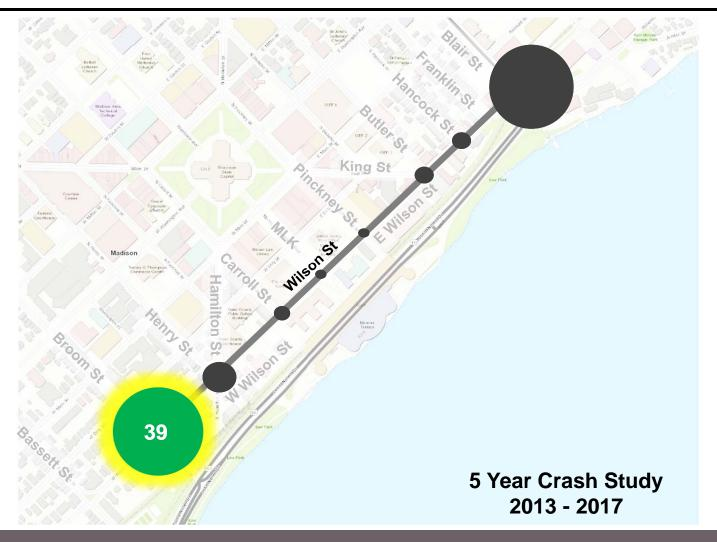
Crashes





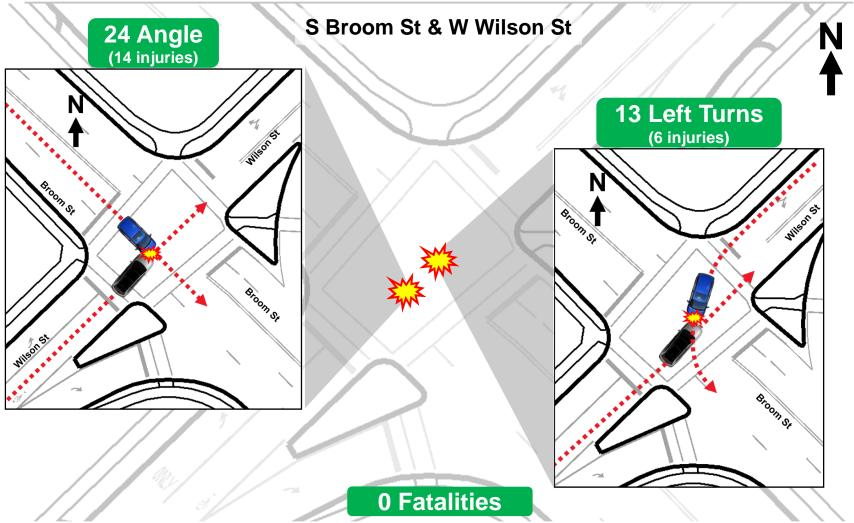
Crashes





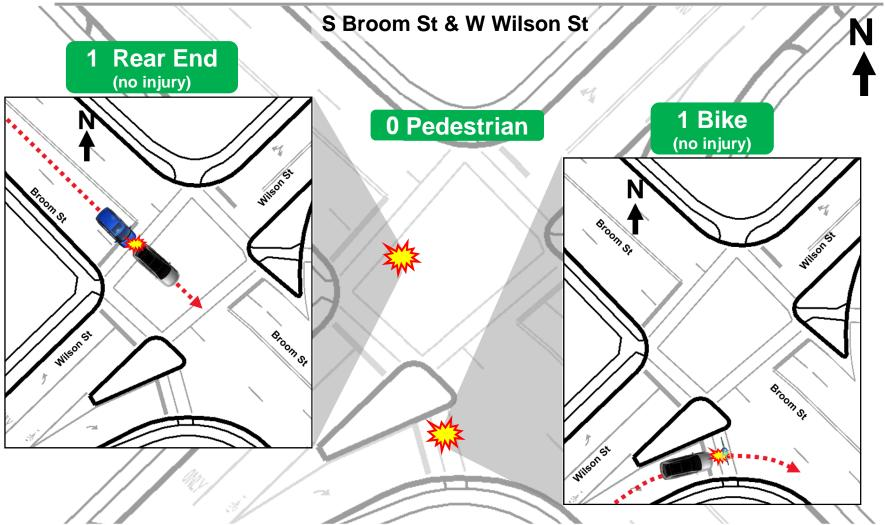


S Broom St Crashes



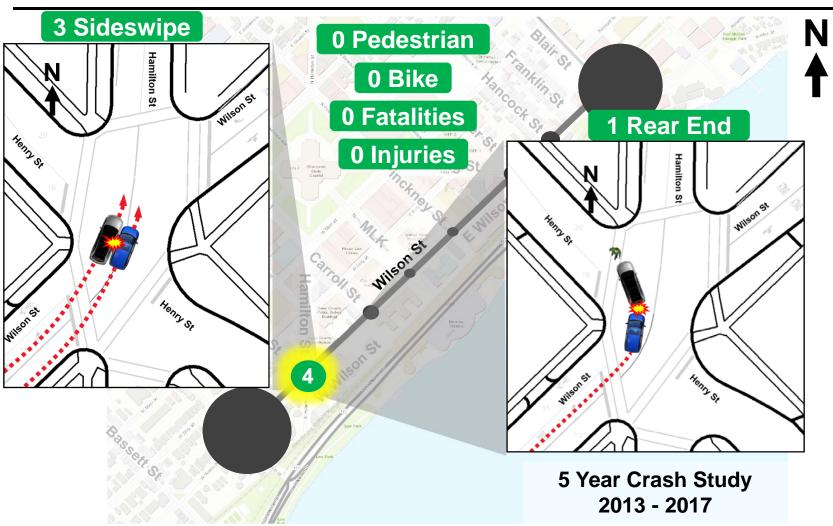


S Broom St Crashes



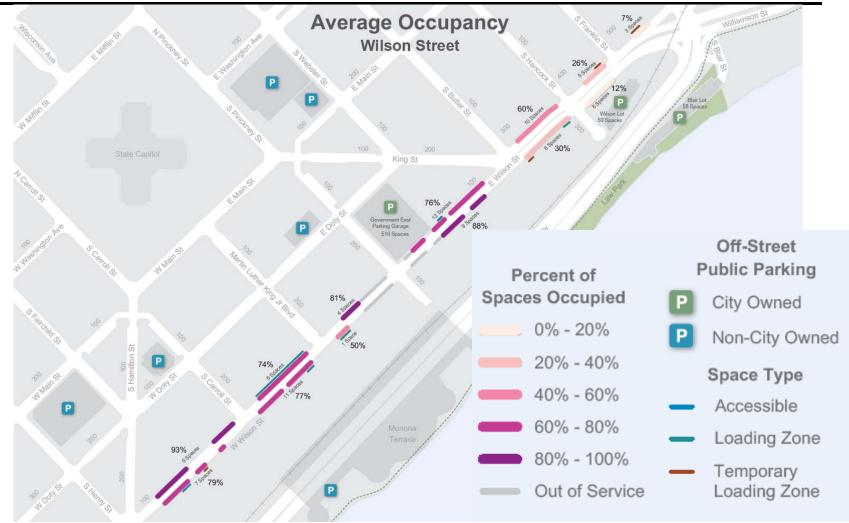


Henry St / Hamilton St Crashes

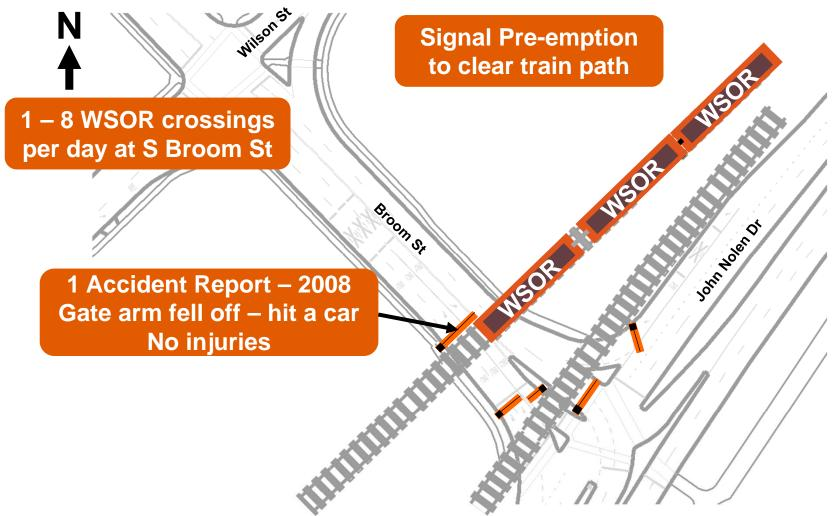




Parking Occupancy

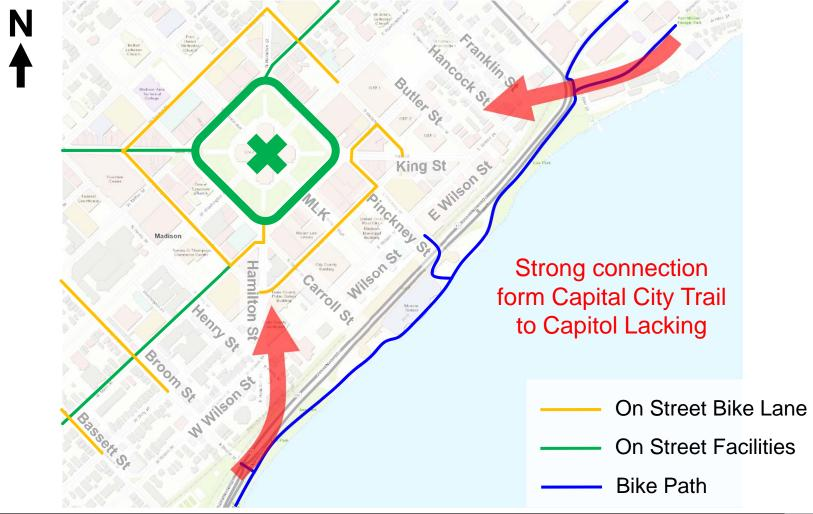


Wisconsin & Southern Railroad



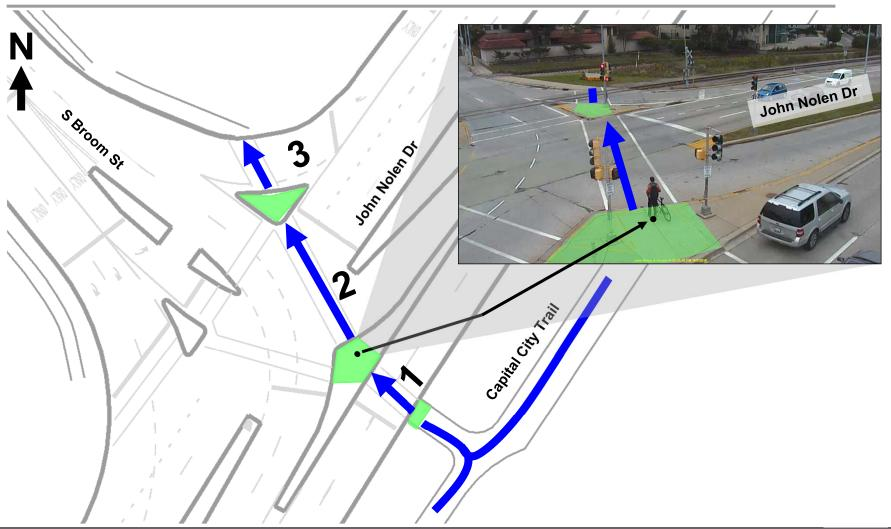


Bike Routing & Connectivity



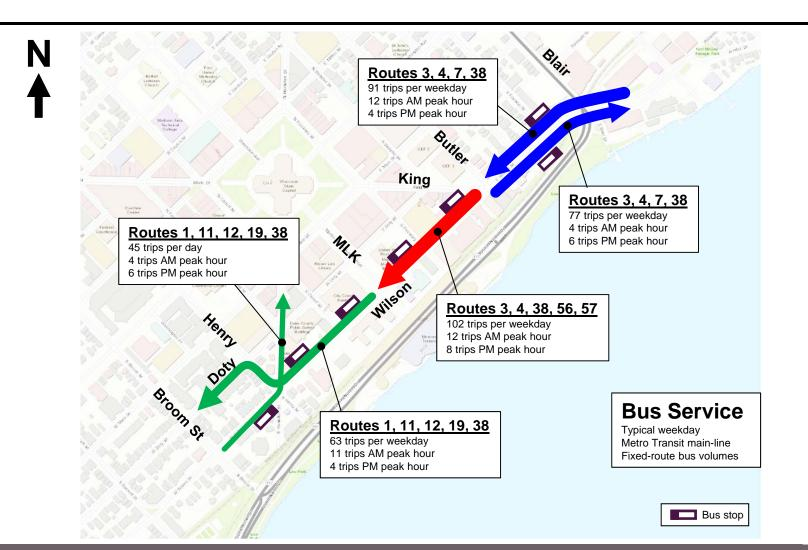


Difficult S Broom St & John Nolen Dr Crossing





Metro





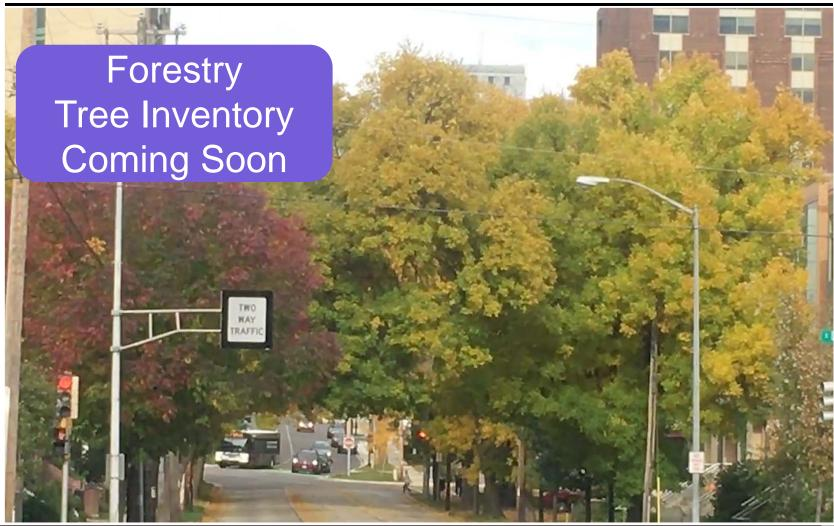
City Entrance



http://www.platomadison.org/event-2988813



Street Canopy





Wilson St



Provide safety for all modes of transportation

Improve bike connection to square from south and from east

Satisfy parking and loading needs



Provide pleasing entrance to downtown

Satisfy parking and loading needs

Preserve healthy canopy and terrace



Provide safe and comfortable pedestrian crossings

Preserve existing infrastructure investments

Provide corridor vision for Wilson

Others?



Public Meetings





Goals and Objectives Workshop

Comments

