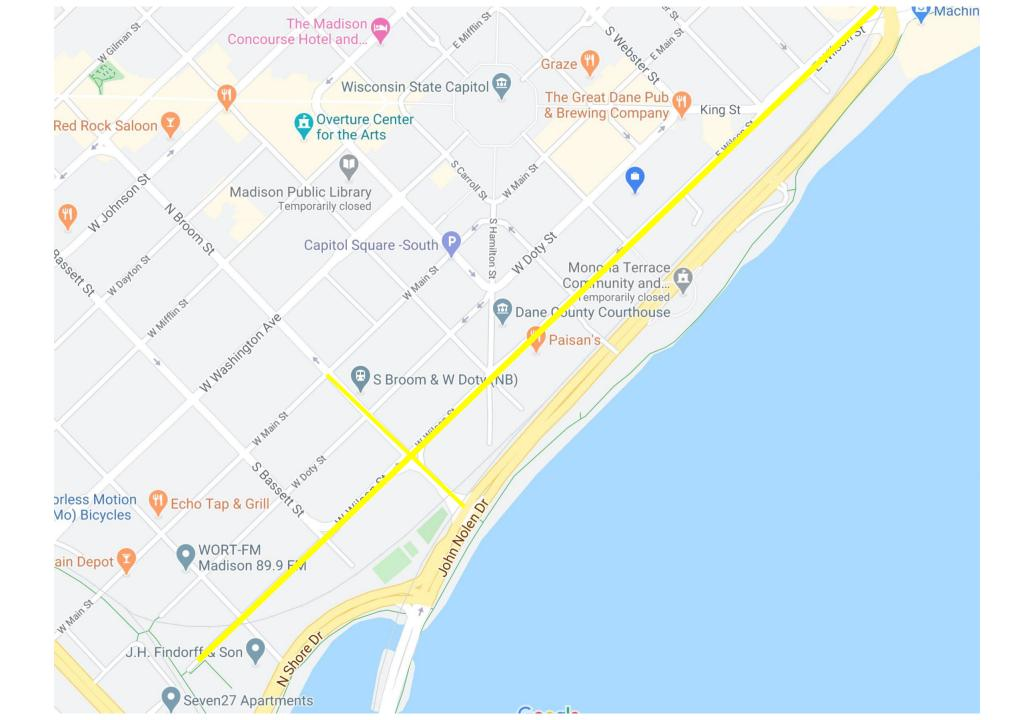
Wilson Street Corridor Study

https://www.cityofmadison.com/transportation/studies/wilson-street-corridor-study





Wilson St Corridor Study History

2019

- Public Information Meetings
- Multiple design alternatives
- Discussed by City Transportation Policy Planning Board, Transportation Commission,
 Board of Public Works
- Staff designed a flexible street configuration for 300 W Wilson allowing for different design alternatives for entire Wilson corridor
- Recommendation by TPPB & TC to complete the Corridor Study before moving forward with any construction on the 300 block of W Wilson St or Broom St



Wilson St Corridor Study - Goals & Objectives

- Provide safety for all modes of transportation
- Improve comfortable bike connection to downtown from south, west and east
- Maintain viable, pleasant living area
- Provide pleasing entrance to downtown
- Satisfy parking and loading needs
- Preserve healthy tree canopy and terrace
- Efficient and ordered motor vehicle operations
- Safe and comfortable pedestrian crossings
- Preserve existing infrastructure investments
- Provide corridor vision for Wilson
- Maintain/Improve transit



Wilson Street Corridor Study 2020

- Meetings with National Association of City Transportation Officials (NACTO)
- Stakeholder Meetings
- Continue work on Corridor Plan
- Public Information Meeting
- Finish Corridor Plan
- Transportation Policy & Planning Board Corridor
- Transportation Commission & Board of Public Works 300 block of W Wilson & Broom St
- Common Council
- Bid Fall 2020 for 2021 Construction



DMI Stakeholder Meeting

Stakeholder Meetings

- Likes
- Concerns
- Priorities

What city staff has heard in 2020:

- Importance of people seeing other users
- Many types of deliveries
- Aesthetics of gateway to downtown
- Value of trees & greenspace
- Access for older adults
- Ease of access for people with disabilities
- Wayfinding for visitors
- Private bus parking
- Driveway improvements
- Transit importance
- Pedestrian access and safety
- Safe access for bicyclists of all abilities
- Efficiency of maintenance



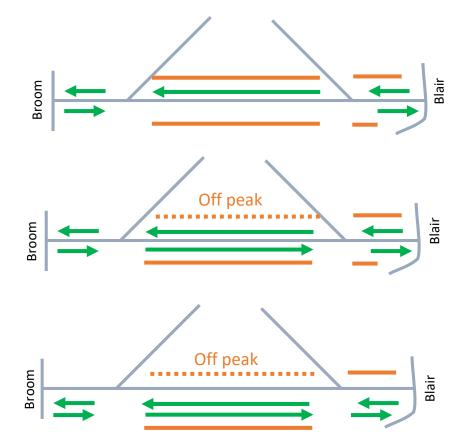
Alternatives Reviewed for Wilson Street

Parking
Bike Accommodations

Conventional Bike Lanes

2. Conventional Bike Lanes West and East, Contra Flow Bike Lane in Center

3. Cycle Path, or Separated Two-way Cycletrack, Full Corridor








Protected Bike Lanes/Cycletrack Bassett St - Madison





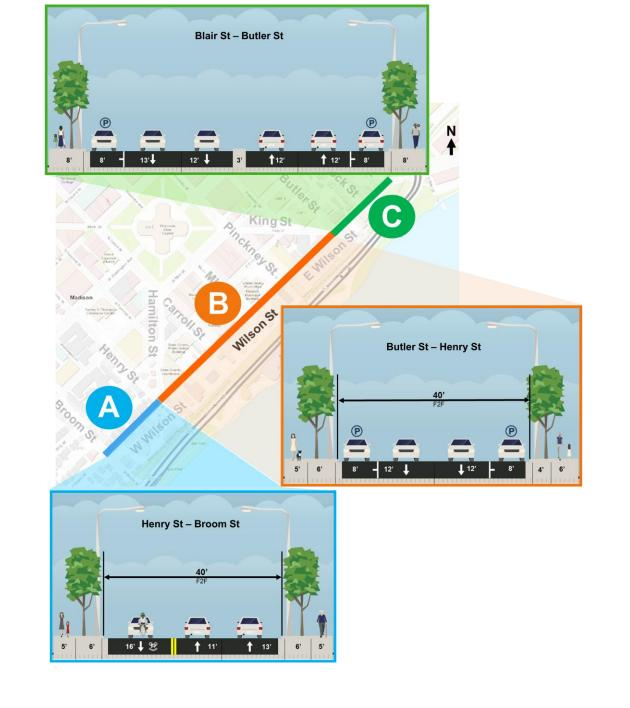
Example - Vancouver





Example – Chicago

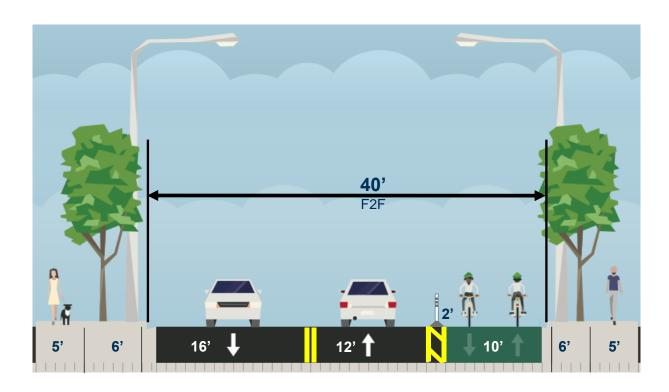




Two-Way Bike Full Corridor

Looking East

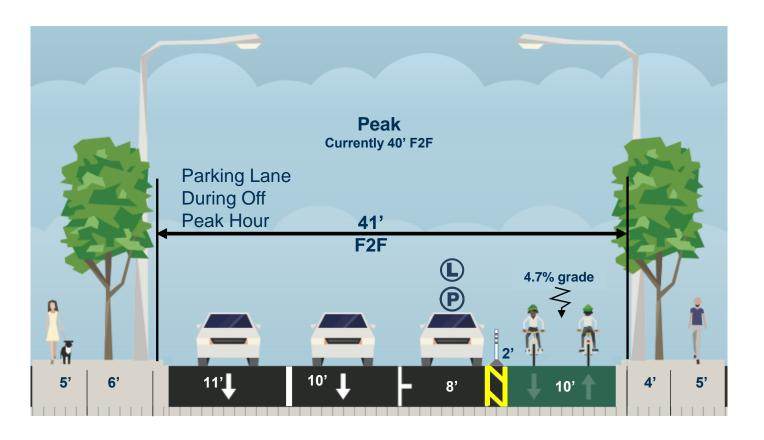






Two-Way Bike Full Corridor



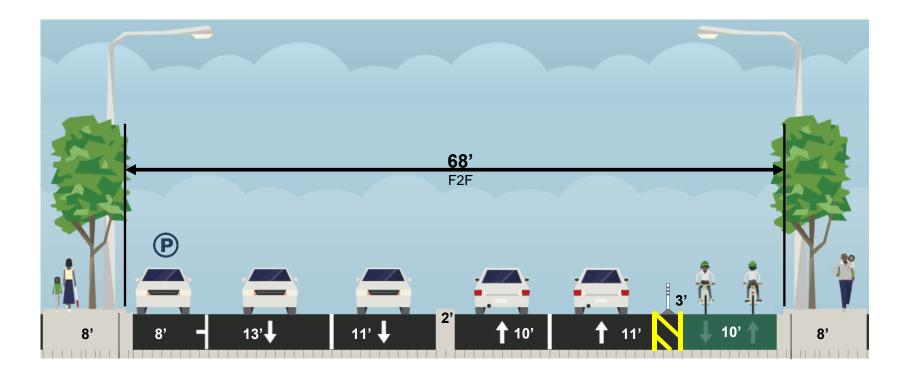




Two-Way Bike Full Corridor

Looking East





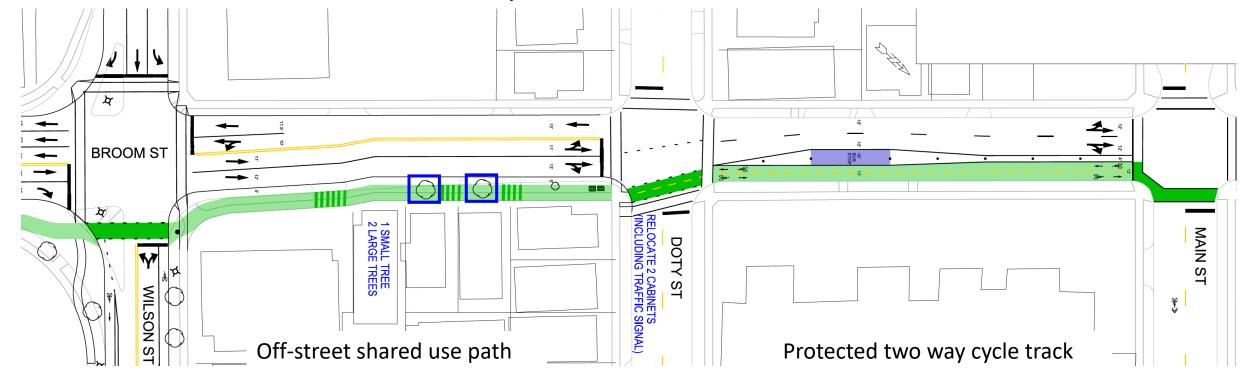


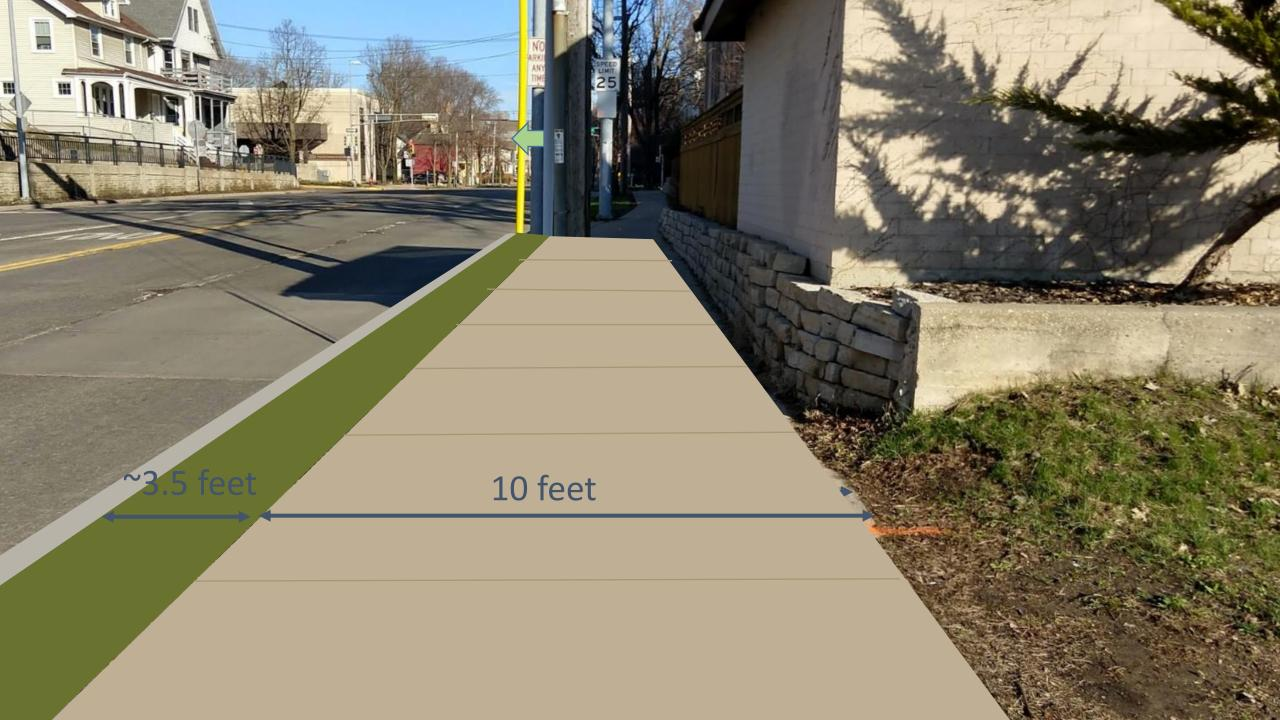
Broom Street - Recommended configuration

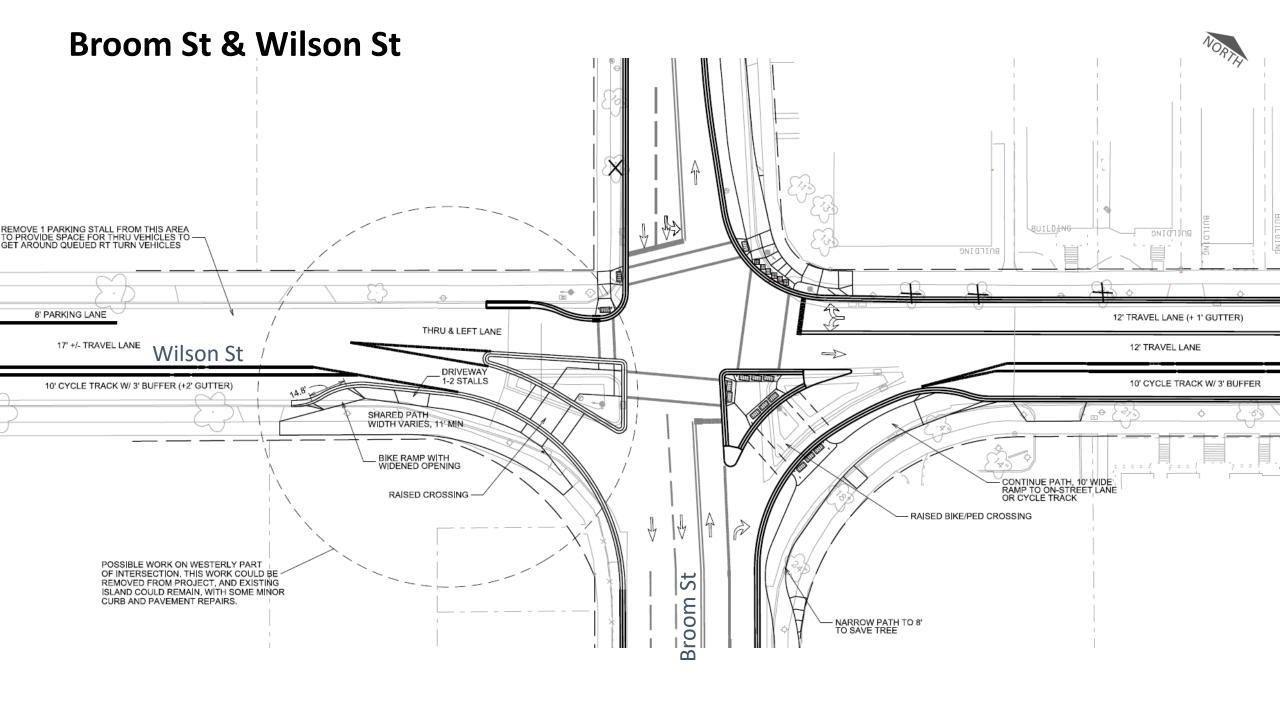


Wilson St to Doty St

Doty St to Main St







Discussion

Contacts

- Renee Callaway <u>ReCallaway@cityofmadison.com</u>
- Gretchen Aviles Pineiro <u>GAvilesPineiro@CityofMadison.com</u>
- Jim Wolfe <u>JWolfe@cityofmadison.com</u>
- Dave Trowbridge <u>DTrowbridge@cityofmadison.com</u>

