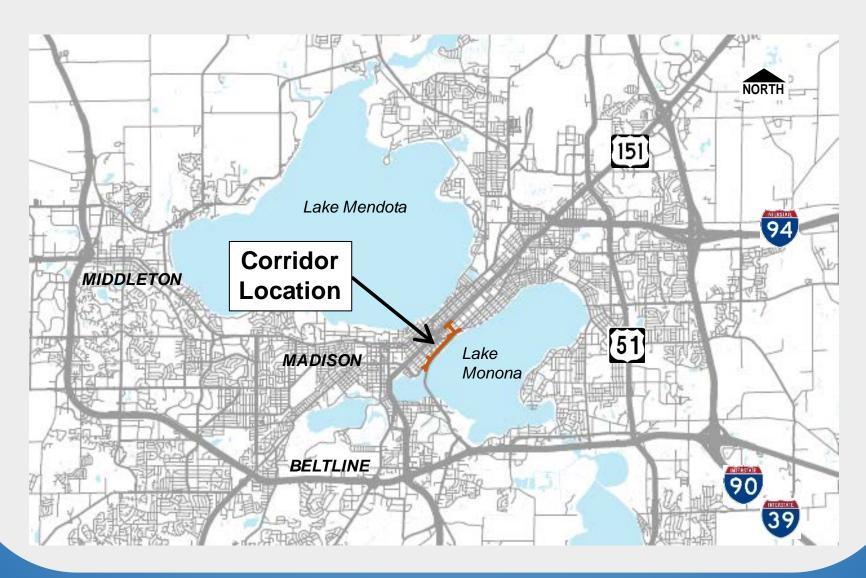
# City of Madison Blair St and John Nolen Dr Corridor Study



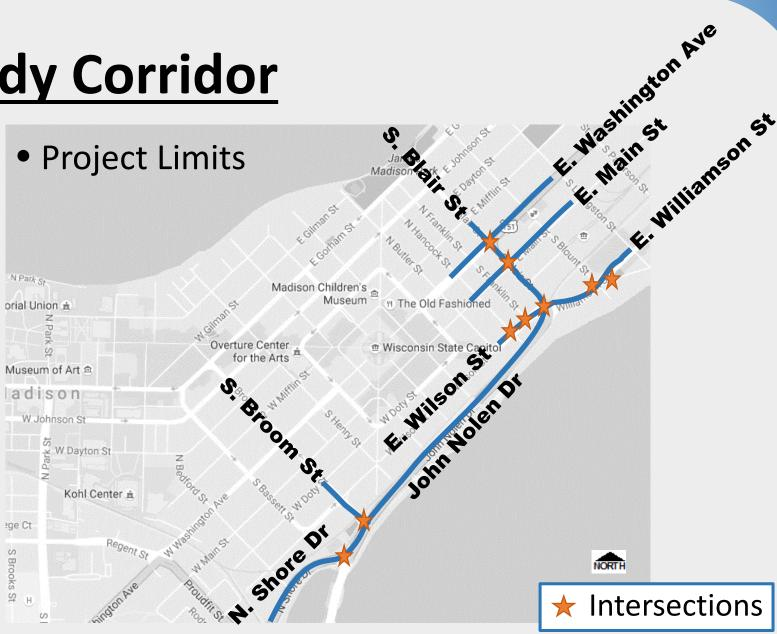
### **Presentation Outline:**

- Study Corridor and Reasons for Study
  - Upcoming Projects
  - Previous Studies and Longer Term Opportunities
- Background and Current Conditions
- Study Process and Schedule
- Questions and Answers
- Goals Exercise

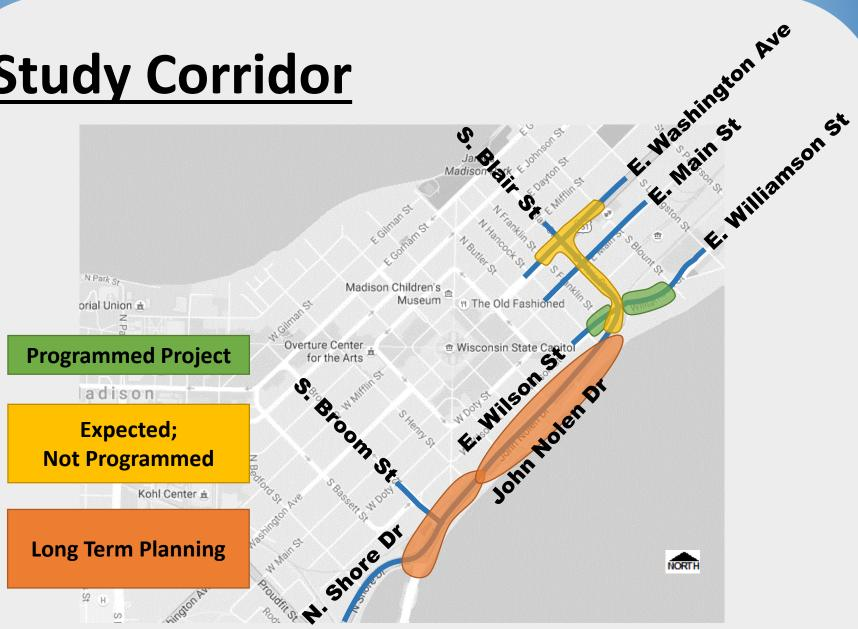
## **Study Limits** → **Project Location**



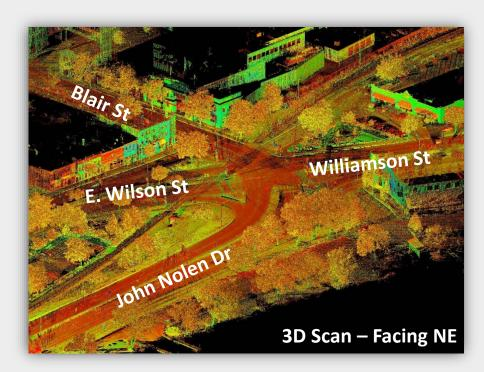
### **Study Corridor**



**Study Corridor** 

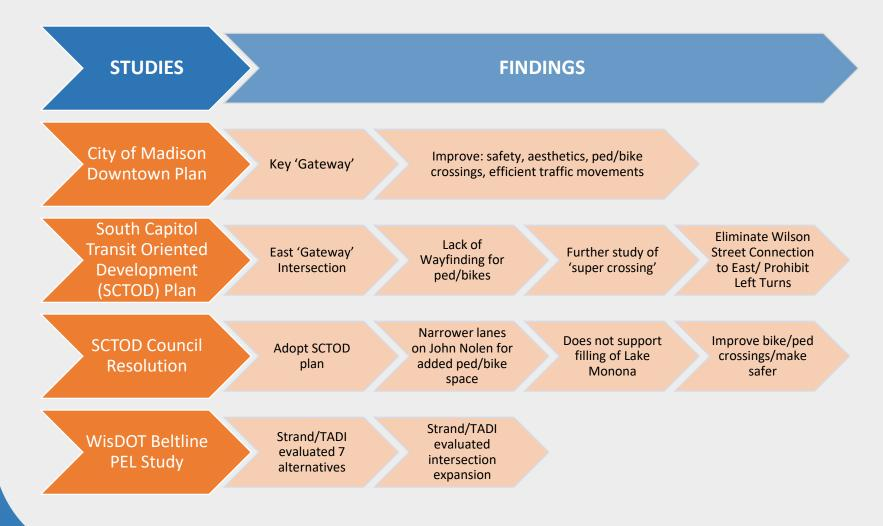


- Short Term
  - Scheduled 2018 Pavement Replacement
    - Wilson/Williamson (Franklin → Blount)
  - Blair Street (John Nolen → East Washington) <u>not</u> programmed



- Long Term
  - Several studies concluded → 'gateway intersection'





Timeline of Vision Studies



Timeline of Vision Studies




Image source: Downtown Plan Excerpts (adopted 2012)

- Previous Vision Studies
  - Law Park Concept



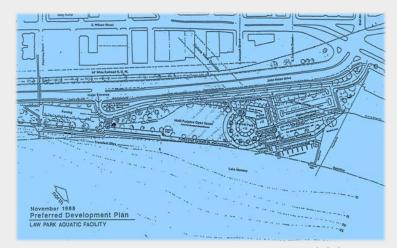


Image source: 1988 Law Park Proposal U.S. Army Corps of Engineers Permit

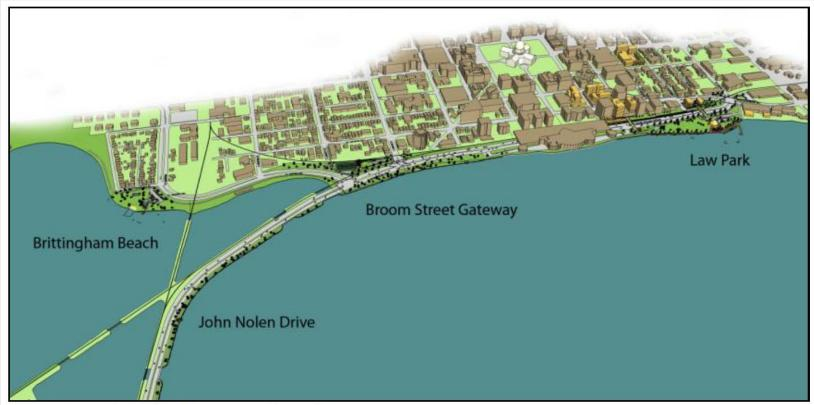
Image source: 1990 Law Park Proposal

- Recent Plans
  - Parks and Open Space



Image source: Downtown Plan Excerpts (adopted 2012)

Recent Plans – Downtown Plan



Downtown's Lake Monona shoreline

Image source: Downtown Plan Excerpts (adopted 2012)

- Recent Plans
  - South Capitol Transit Oriented Development Plan



**Image source: SCTOD Plan Executive Summary** 

Ongoing Private Studies (Non-City)

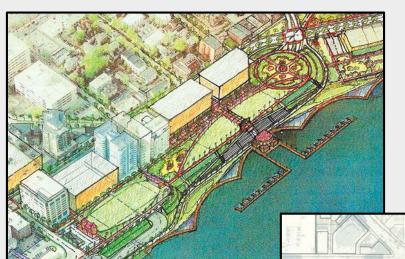


Image source: Isthmus



**Image source: Kenton Peters** 

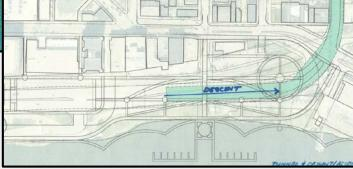


Image source: Madison Design Professionals Workgroup

### **Presentation Outline:**


- Study Corridor and Reasons for Study
  - Upcoming Projects
  - Previous Studies and Longer Term Opportunities
- Background and Current Conditions
- Study Process and Schedule
- Questions and Answers
- Goals Exercise







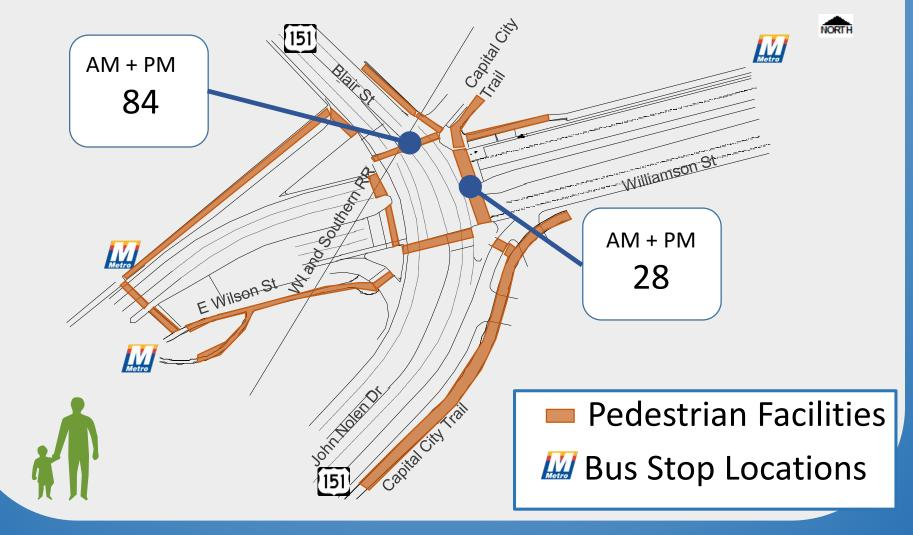




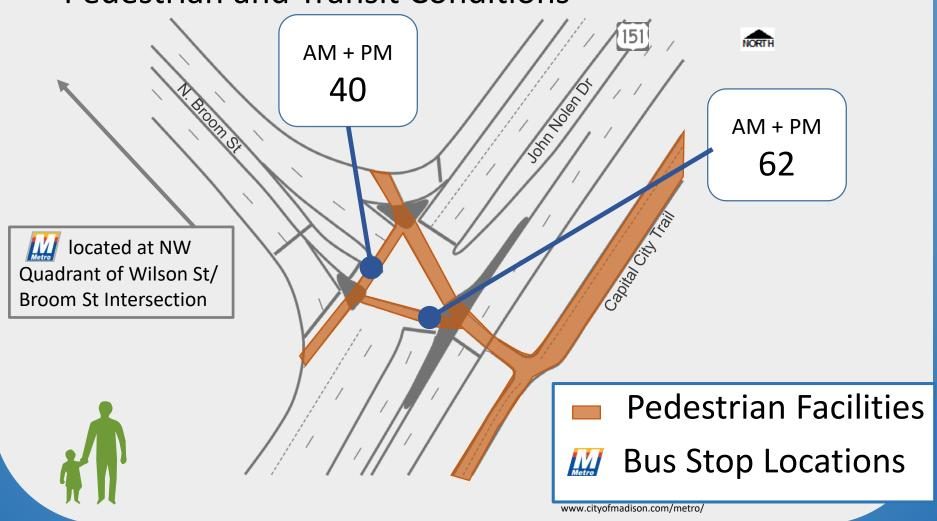
Transit Conditions



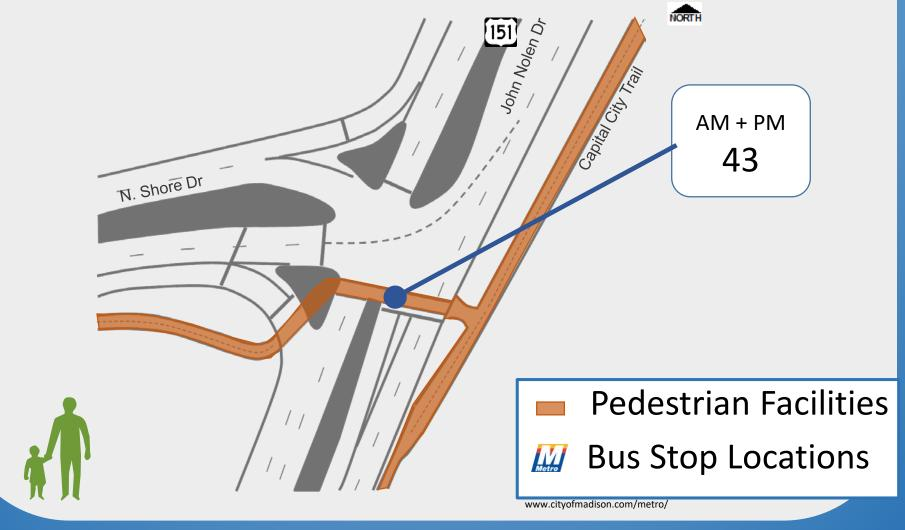
Pedestrian and Transit Conditions



Pedestrian and Transit Conditions



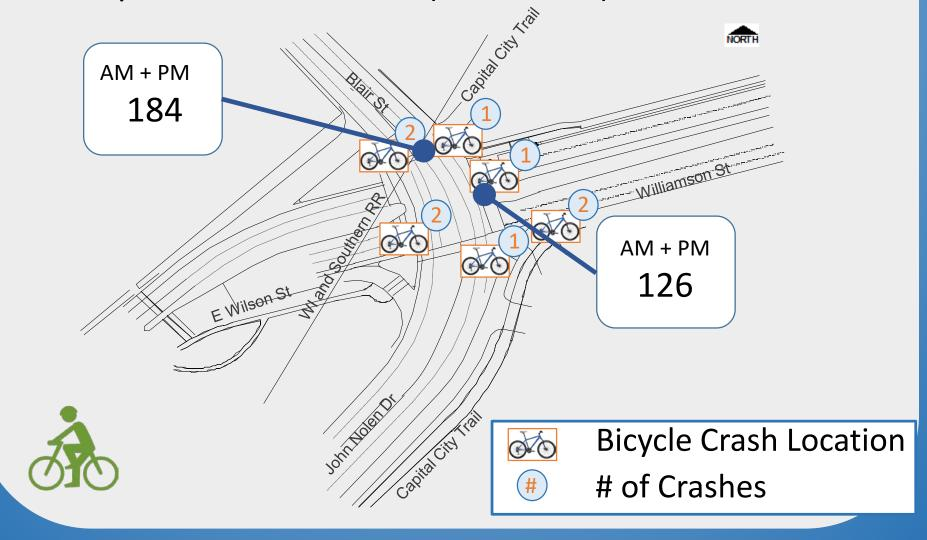
Pedestrian and Transit Conditions



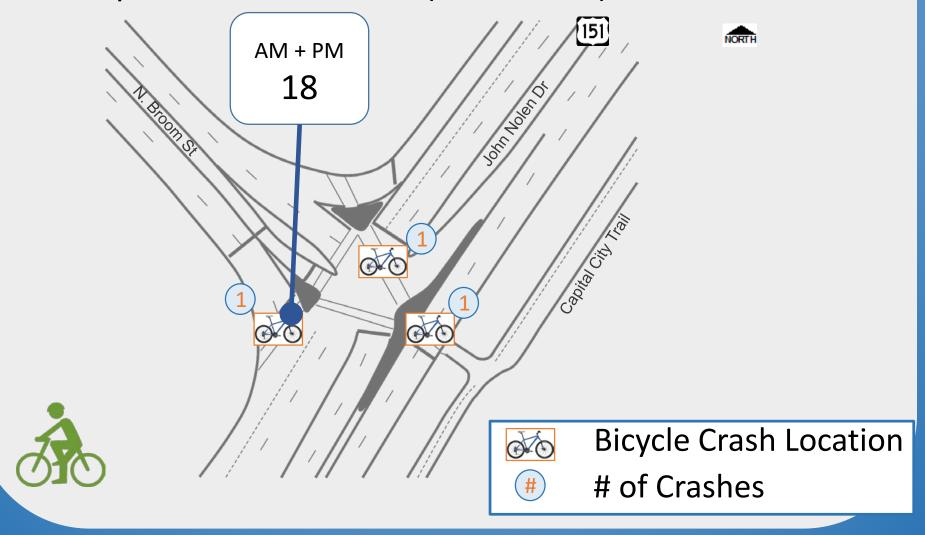
Bicycle Conditions



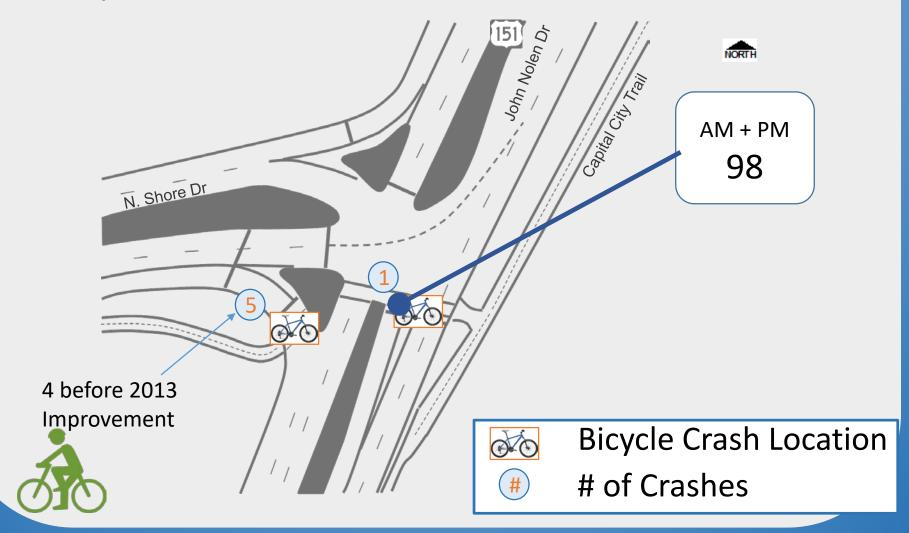
• 9 Reported Bike Crashes (2011-2015)



• 3 Reported Bike Crashes (2011-2015)

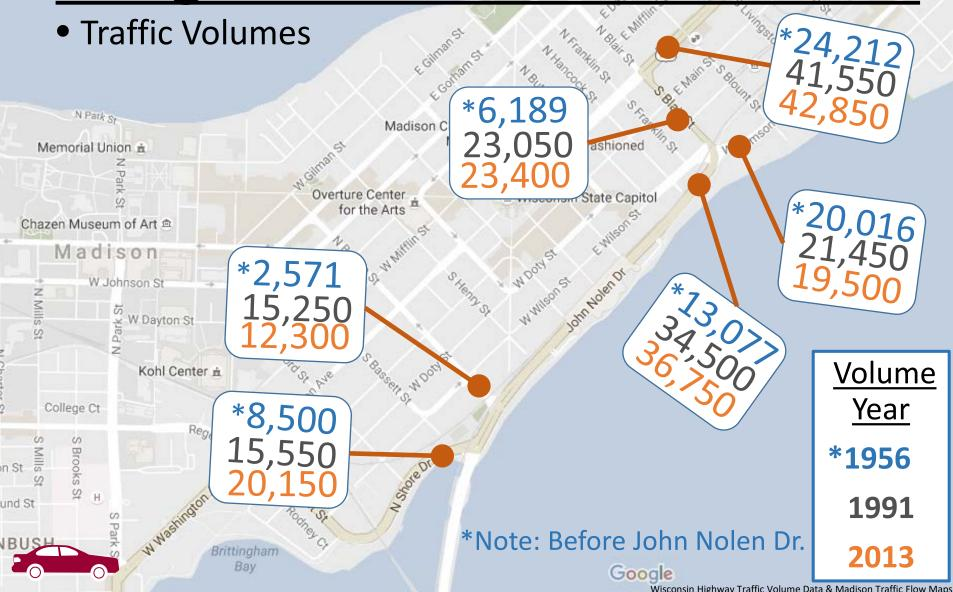


• 6 Reported Bike Crashes (2011-2015)



- Intersection Volume → increase by 200% since 1956
- Addition/Expansion of John Nolen Drive



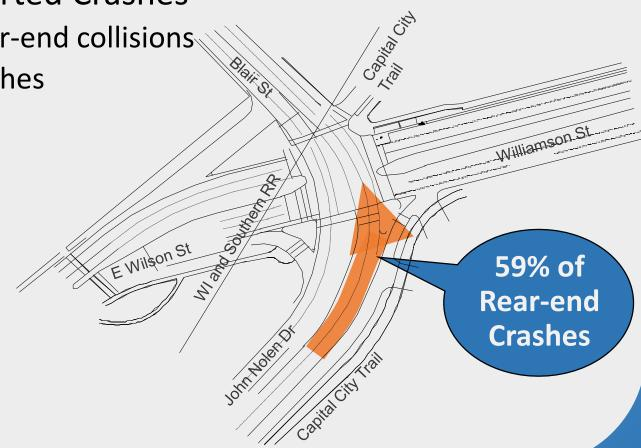


Crash History (2011-2015)

→ 92 Total Reported Crashes

46/92 → Rear-end collisions

• 9  $\rightarrow$  Bike Crashes





http://trust.dot.state.wi.us/roadrunner/ www.cityofmadison.com/trafficengineering/documents/Flowmaps/07 flowmap isthmus.pdf

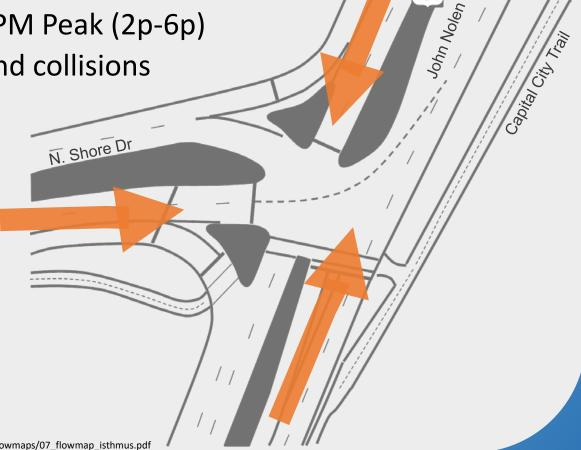
Crash History (2011-2015)

→ 119 Total Reported Crashes

• 40/119 → during PM Peak (2p-6p)

• 58/119 → Rear-end collisions

• 6 → Bike Crashes





http://trust.dot.state.wi.us/roadrunner/www.cityofmadison.com/trafficengineering/documents/Flowmaps/07\_flowmap\_isthmus.pdf

- Motor Vehicle Operations Blair/John Nolen & Wilson/Williamson Street
  - Northbound and Southbound Queueing and Congestion
    - Existing LOS F movements NB/SB through
    - Left turners block through movement





- Motor Vehicle Operations John Nolen Drive & Broom Street
  - Northbound and Southbound Queueing and Congestion
    - Existing LOS F movements –SB through

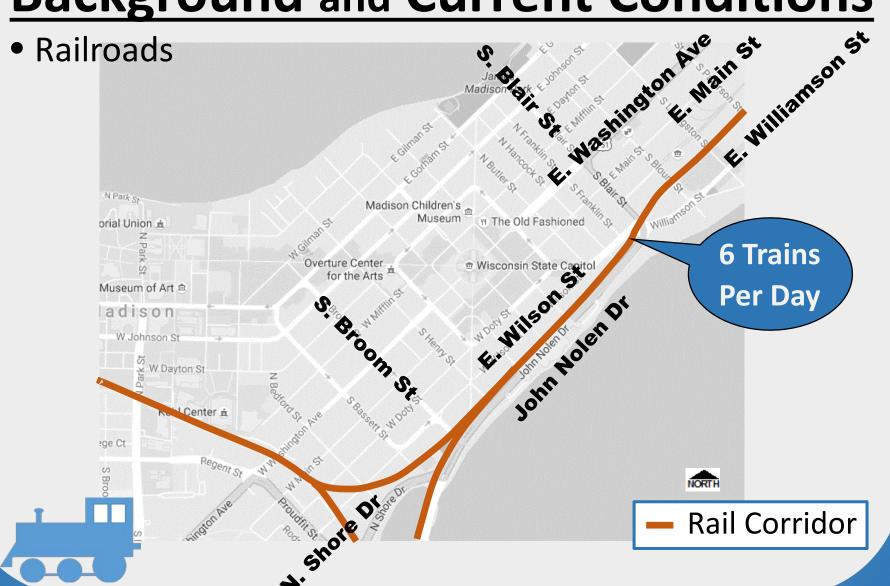




- Motor Vehicle Operations John Nolen Drive & North Shore Drive
  - Queueing and Congestion all approaches
    - Existing LOS F movements –NBL and EBL







### **Presentation Outline:**

- Study Corridor and Reasons for Study
  - Upcoming Projects
  - Previous Studies and Longer Term Opportunities
- Background and Current Conditions
- Study Process and Schedule
- Questions and Answers
- Goals Exercise

### **Study Process and Schedule**

### Phase 1 – Needs & Alts Development

- PIM # 1, Needs and Priorities
- Range of Alternatives
- Alternatives Pros and Cons

Oct.'16-Mar.'17

#### Phase 2 – Alternatives Refinement

- PIM # 2, Range of Alternatives
- Refined Alternatives
- Preferred Combinations

Mar.'17-Jun.'17

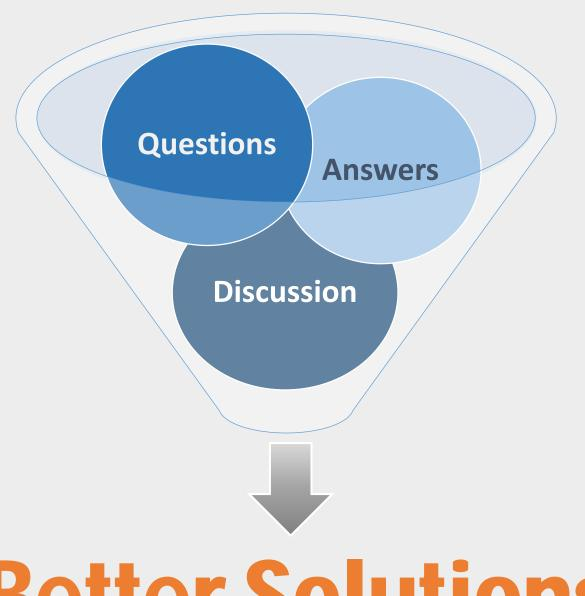
### Phase 3 - Recommendations

- PIM #3, Draft
   Recommendations
- Conceptual Layout,
   Range of Costs
- Layout Refinement
- Finalize Recommendations

Jun.'17-Jul.'17

### **Presentation Outline:**

- Study Corridor and Reasons for Study
  - Upcoming Projects
  - Previous Studies and Longer Term Opportunities
- Background and Current Conditions
- Study Process and Schedule
- Questions and Answers
- Goals Exercise



# **Better Solutions**

### **Presentation Outline:**

- Study Corridor and Reasons for Study
  - Upcoming Projects
  - Previous Studies and Longer Term Opportunities
- Background and Current Conditions
- Study Process and Schedule
- Questions and Answers
- Goals Exercise

### **Goals Exercise**

- 1. Discuss top goals (concerns/problems) at your tables.
- 2. Designate a reporter at your table to present your top 3 goals to the group after ~15-minutes.
- 3. Add notes to Sticky Notes and then place on the maps.



### **How to Get More Information?**

#### **City of Madison:**

Chris Petykowski, P.E.

cpetykowski@cityofmadison.com

#### **Strand Associates, Inc.:**

Jeff Held, P.E.

608-251-4843

jeff.held@strand.com

# City of Madison Blair Street Corridor Study

