

E. Gorham Street Resurfacing 2021

Public Informational Meeting by City of Madison Engineering Division 11-9-2020

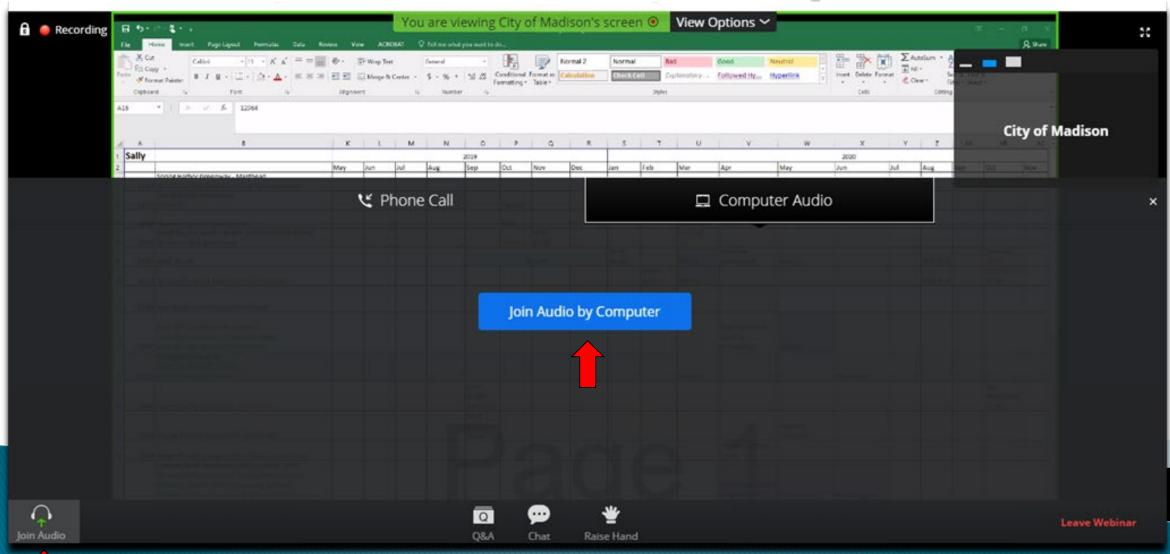
- ✓ This meeting will be <u>recorded</u> and posted to the City's project page.
- ✓ All attendees should stay be <u>muted</u> to keep background noise to a minimum.
- ✓ You may use the <u>"raise hand"</u> option at the bottom if you have something that required immediate clarification.
- ✓ Use "<u>chat</u>" option if you are having technical issues and a staff person can try to assist.
- ✓ Please use the "Q&A" option at the bottom of the screen to type your question. Questions will be answered at the end of the presentation. Inappropriate questions may be dismissed.



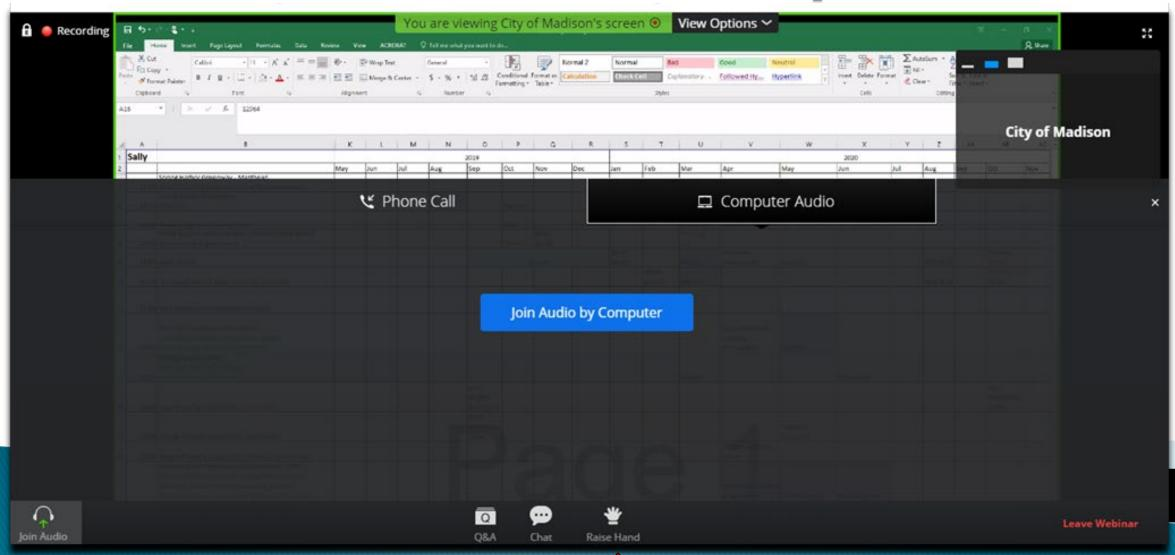
This meeting is being recorded. It is a public record subject to disclosure.

By continuing to be in the meeting, you are consenting to being recorded and consenting to this record being released to public record requestors.

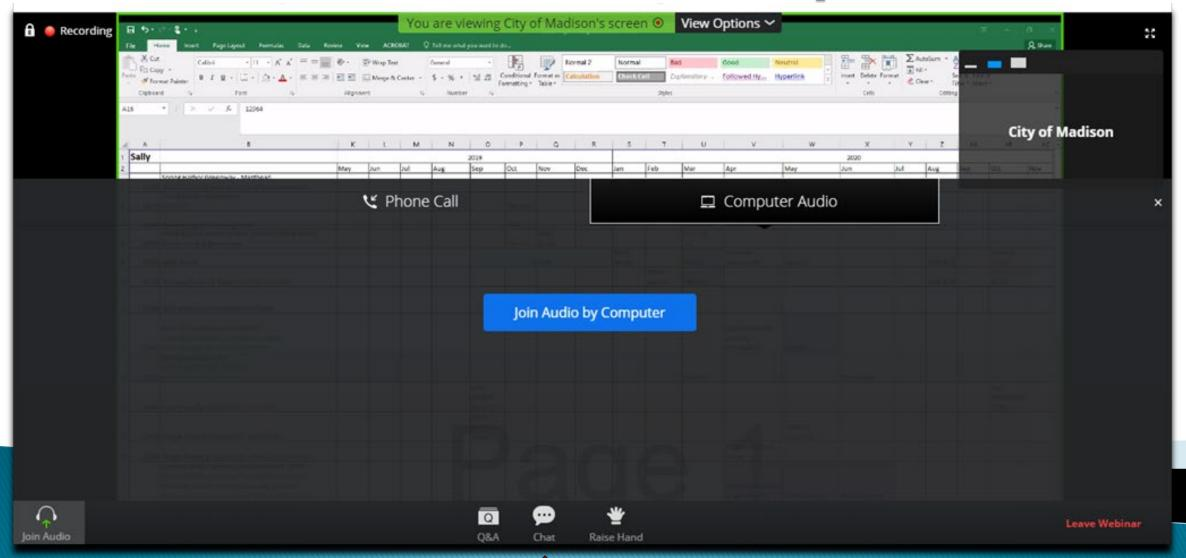






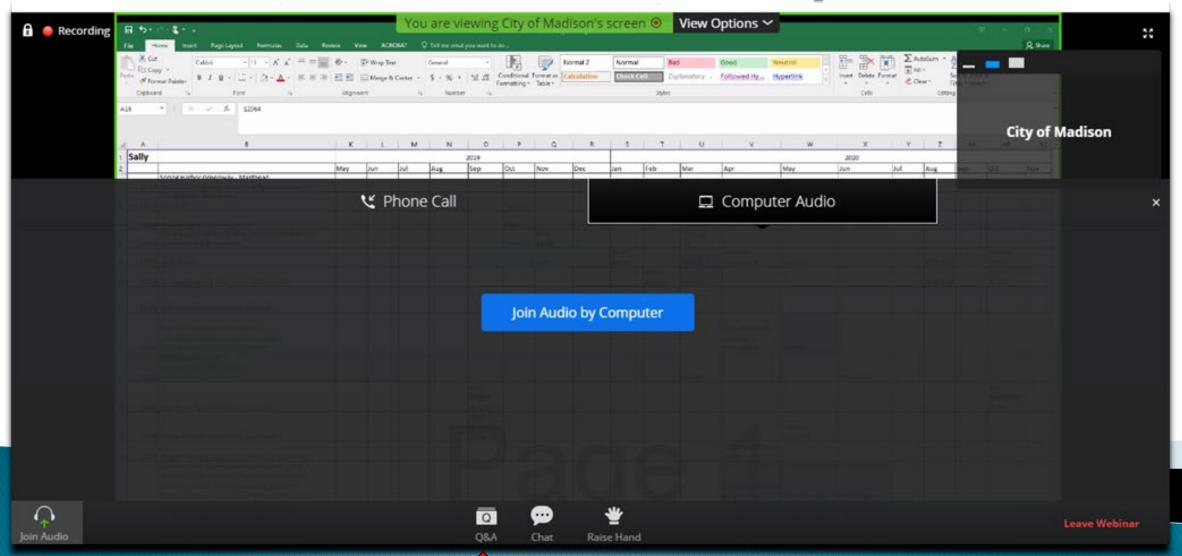


Raise your hand to be unmuted For comments or ask additional questions.

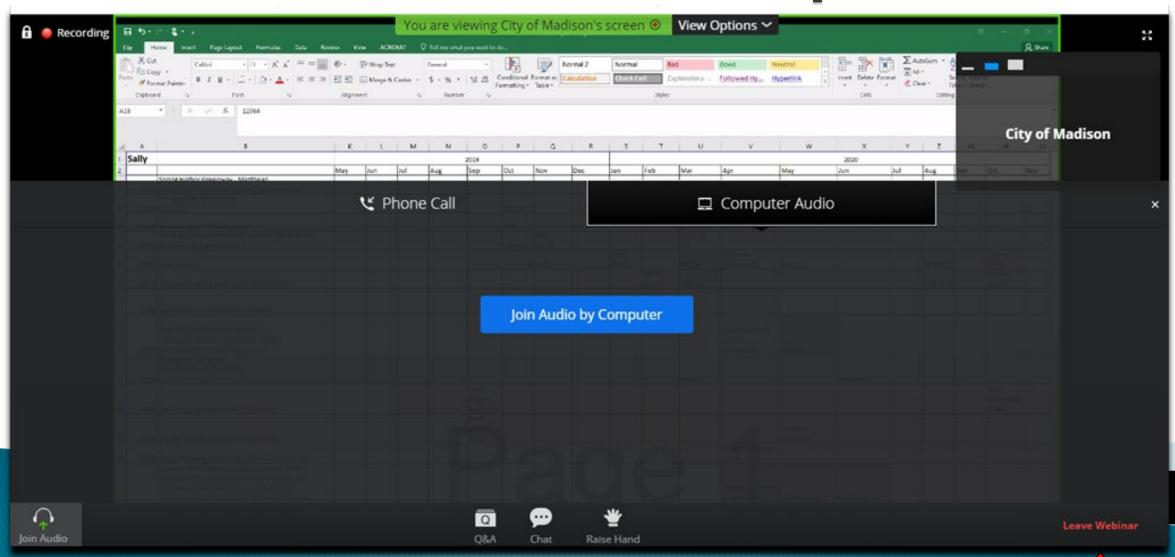




Use chat if you have technical issues or a question for the panelists



Use Q/A if you have questions.
We will answer after the presentation



To leave the meeting click here

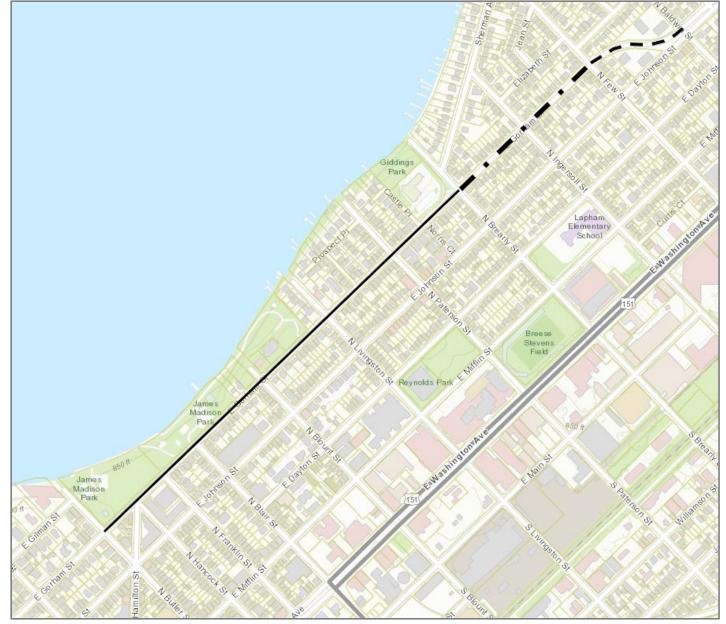


Meeting Outline

- Project limits & scope
- > Existing roadway conditions and data
- > Planned work & street design options
- Construction Info
- > Schedule



Project Location





Proposed Scope of Work

- Resurface asphalt pavement
- New pavement markings
- Small curb changes in select locations



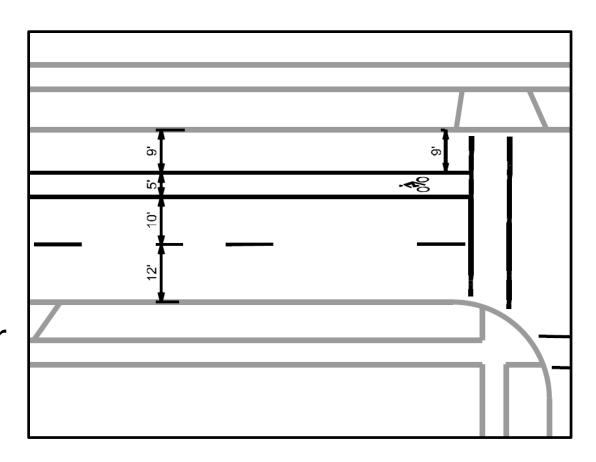


Existing Conditions

- Existing pavement rated a 4/10
 - >Some patching completed with sanitary sewer work in 2020
- Existing curb in good condition
- Existing lanes
 - >Most areas have parking lane, bike lane & 2 travel lanes
 - >Gap in bike lane network on east end

Proposed work

- Mill & overlay asphalt pavement for length of project
 - ➤ Grind off 2" of existing pavement
 - ➤ Overlay with 2" of new asphalt Replace pavement markings
 - Narrow travel lane to provide extra space between bikes & parked cars
 - >Fully mark bike lane
- Ped Crossing Improvements near James Madison Park
 - Consistent with park master plan
- New bus boarding pads

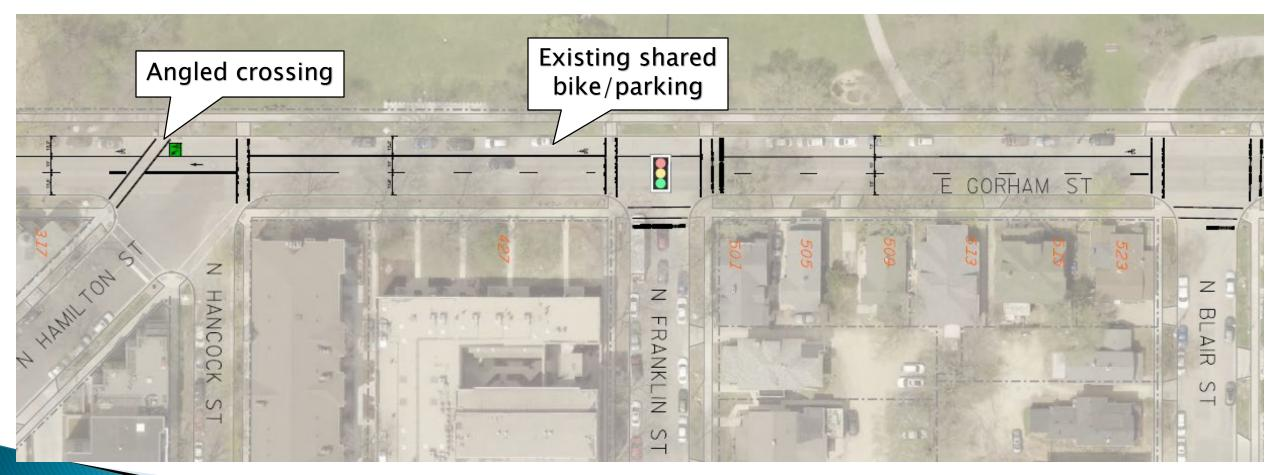




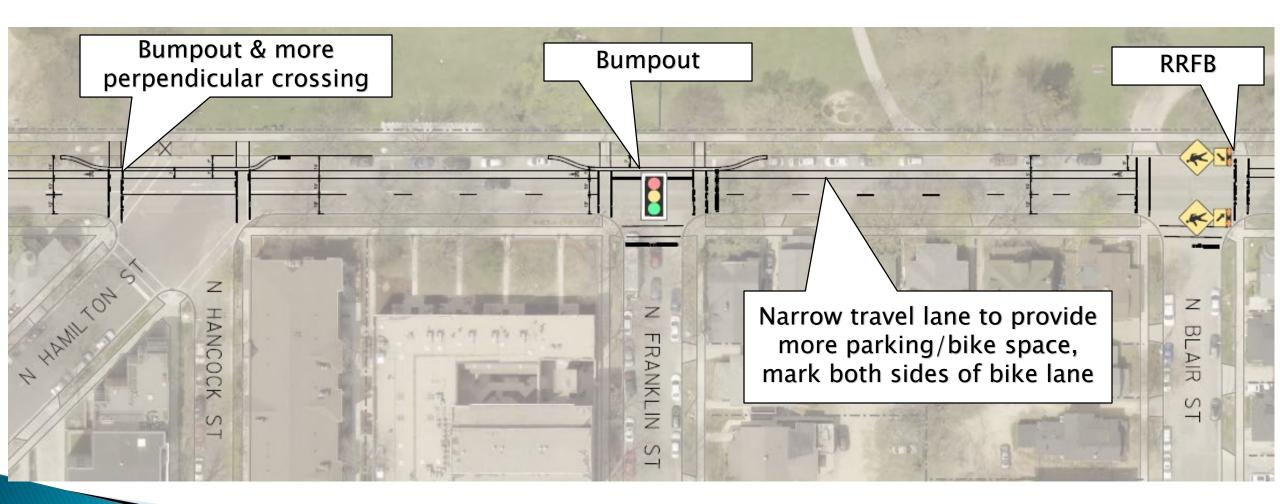
Pedestrian Crossing Improvements

- Bumpouts at Hamilton & Franklin
 - >Shorter pedestrian crossing distance
- > Rectangular Rapid Flashing Beacon (RRFB) at Blair St.
- Consistent with James Madison Park Plan

Existing Pedestrian Crossings



Pedestrian Crossing Improvements – Proposed Work



Bus Stop Improvements

- The City has adopted a plan to install ADA compliant bus stops throughout the City with concrete boarding pads
- Most stops along Gorham have already been improved
- Locations to be improved with the project:
 - >At Butler St., on the easterly side of the intersection
 - Near Blair St., just west of the driveway to the Boathouse in James Madison Park



Tenney Park Madison

Bicycle Facilities

- Bike lanes
 - Continue to west through campus
- Paths
 - Continue to the east to Demetral Field
- No bike facilities
 - Significant gap in network

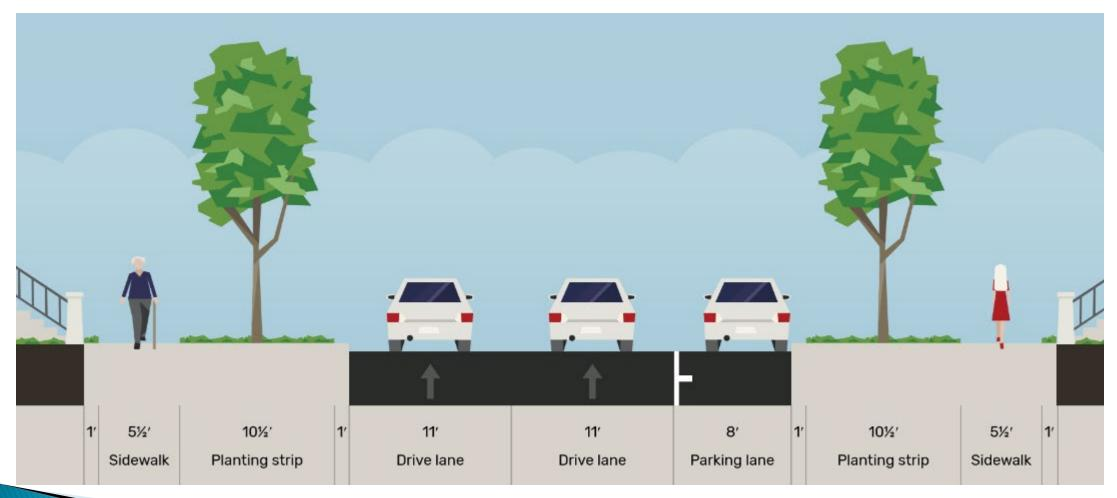


Blocks Without Bike Facilities

- > Existing street width is 30 ft., rest of Gorham is 36 ft.
- > Few St. to Baldwin St. block
 - ➤ No existing parking
 - >Re-mark travel lanes to be narrower, and add bike lane
- Brearly St. to Few St. blocks
 - Existing condition: 2 travel lanes and a parking
 - > Not a viable alternative since this leaves gap in bike facility
 - > Remove parking and marking a bike lane
 - > Curb remains, no tree removals
 - Parking pull-outs in select locations
 - Move curb back, results in some tree removals

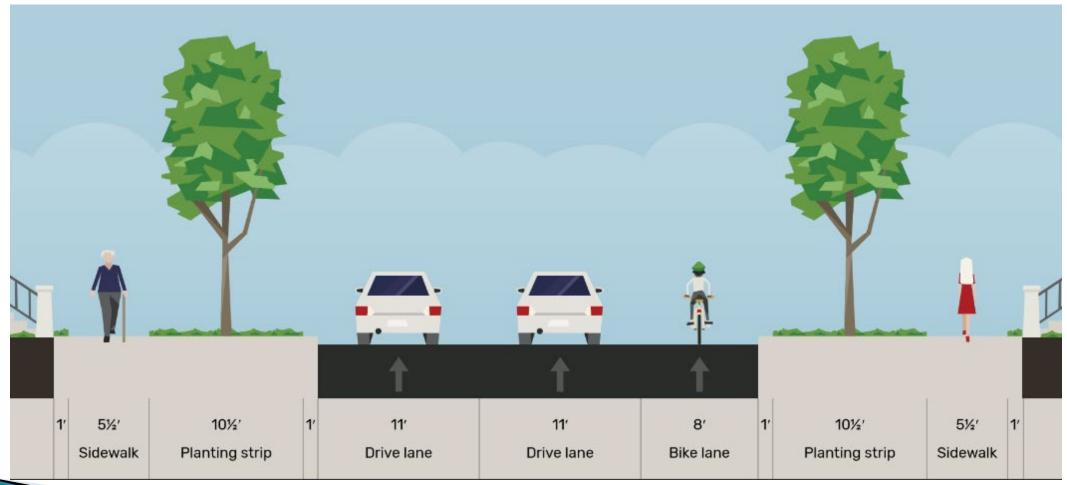


Existing Cross Section of Brearly to Few Blocks

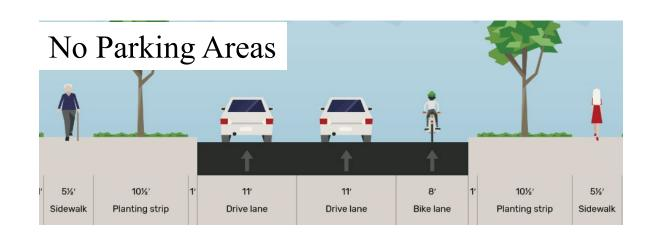




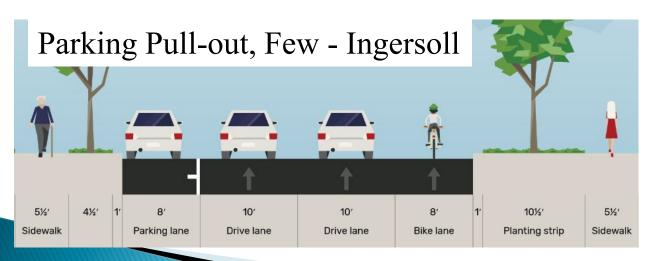
Option to Remove Parking & Install Bike Lane

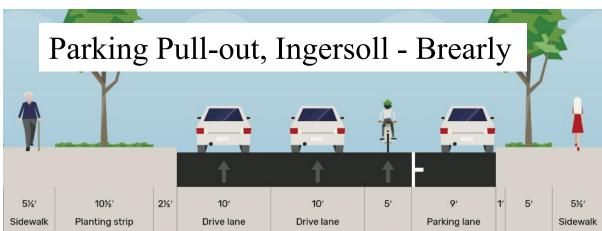


Option to Install Bike Lane with Parking Pull-outs

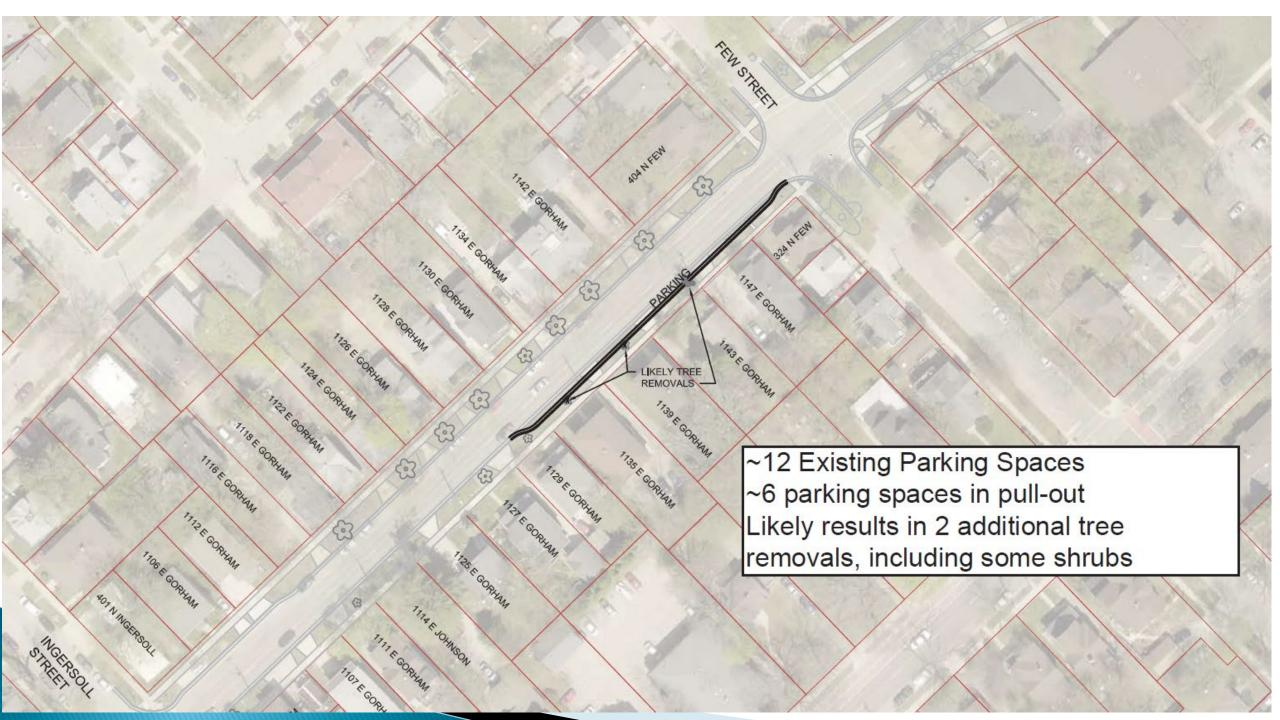


- Add pull-outs in locations where tree impacts limited
- Left side on Few-Ingersoll
- Right side on Ingersoll-Brearly













Construction, Access, and Impacts

- Construction likely to take place in May, 2021
- Work likely to take place over approximately 3 weeks
 - >Approx. 2 weeks to complete concrete work for pedestrian crossings & potential parking pull-outs
 - >Approx. 1 week to complete resurfacing
- Standard work hours 7AM-7PM Mon-Sat, 10AM-7PM Sun
- Traffic Impacts & Work Progression
 - > Parking and potentially single lane closure during concrete work
 - > Parking and single lane closures during milling & paving prep
 - Full closure to pave on a Saturday (local access only)
 - >Single lane closures to install new pavement markings



Anticipated Project Schedule

- > 11/18/2020: Transportation Commission
- > 12/16/2020: BPW Public Hearing (held virtually)
- > 1/5/2021: Common Council Hearing (held virtually)
- > 1/21/2021: Advertise for Bids
- > 5/9/2021: Tentatively Begin Construction
- > 6/5/2021: Tentatively End Construction

Contact Information & Resources

- City Staff
 - John Fahrney, Construction Engineer, 608-266-9091, jfahrney@cityofmadison.com
 - Jim Wolfe, Design Engineer, 608-266-4099, jwolfe@cityofmadison.com
 - Tom Mohr, Traffic Engineering, 608-267-8725, tmohr@cityofmadison.com
- Project Website: www.cityofmadison.com/engineering/projects/gorham-streetresurfacing
 - Sign-up for project email updates on the website
 - Updates on closures & work progress will be posted to the project website
- Facebook & Twitter City of Madison Engineering
- Discussion & Questions
 - ➤ Input on options to add bike lanes between Brearly & Baldwin

