

Excellence in Engineering Since 1946

#### **City of Madison**


### E. JOHNSON STREET PROJECT

(North Baldwin Street to First Street)

April 28, 2016







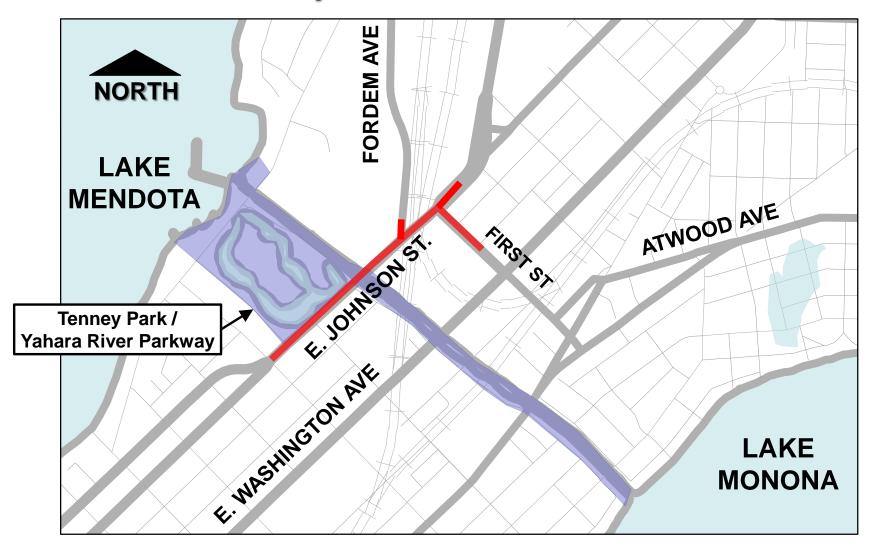
#### **Overview**

- Project Location & Limits
- Need for Project
- Tentative Schedule
- Overview of Preliminary Design
- Impacts to Historical Properties & Park Spaces
- Anticipated Costs
- Project Website





#### **Project Location and Limits**





Why Improve E. Johnson Street?

Incomplete Bicycle Accommodations

Poor Pavement Condition -

Address Long-Term Operational Needs

Underground Utilities










- Incomplete Bicycle Accommodations
  - No on-street bike accommodations present.
  - Multi-use path provides accommodation on north side of roadway adjacent to Tenney Park.



- Poor Pavement Condition
  - Constructed in 1967
  - Pavement rated a 4/5 out of 10
  - Curb & Gutter rated 6 out of 10



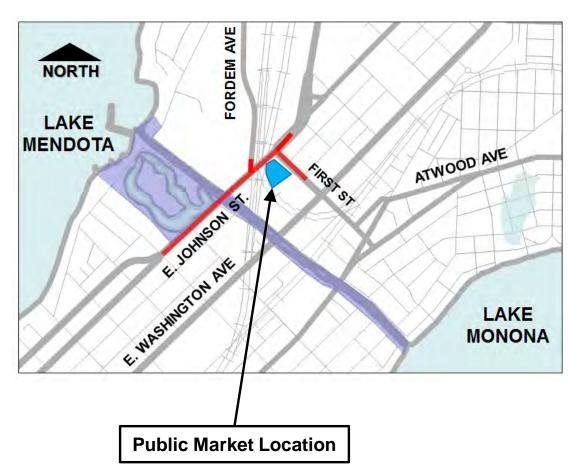
- Underground Utilities
  - Water Main
    - Mix of 4-inch and 12-inch built in 1912 and 1928
  - Sanitary Sewer
    - Ranges from 8 to 12-inches built in 1909, 1958, and 1975
  - Storm Sewer
    - 5 x 4-foot box built 1957
    - 10 x 4-foot box built 1951





#### **Additional Considerations**

- Long-term Planning for Future Public Market
  - Site design and planning work to begin this year.
  - Public meetings anticipated this fall.
  - In budget for 2018 construction and open in 2019.





#### **Tentative Schedule:**

- 30 Percent Design Summer 2015 to Spring 2016
- Public Meeting No.1 April 28, 2016
- Complete Preliminary Design Fall 2016
- Public Meeting No.2 Fall 2016
- Final Design Fall 2016 to Summer 2017
- Public Meeting No.3 (if needed) Summer 2017
- Public Meeting Prior to Construction Spring 2018
- Construction 2018



#### **Project Scope:**

- New Pavement
- Curb and Gutter
- Widening of First Street
- Sidewalk Repairs and New Multi-Use Path
- Storm Sewer

- Lighting
- Sanitary Sewer
- Water Main
- Pavement Marking
- Signing



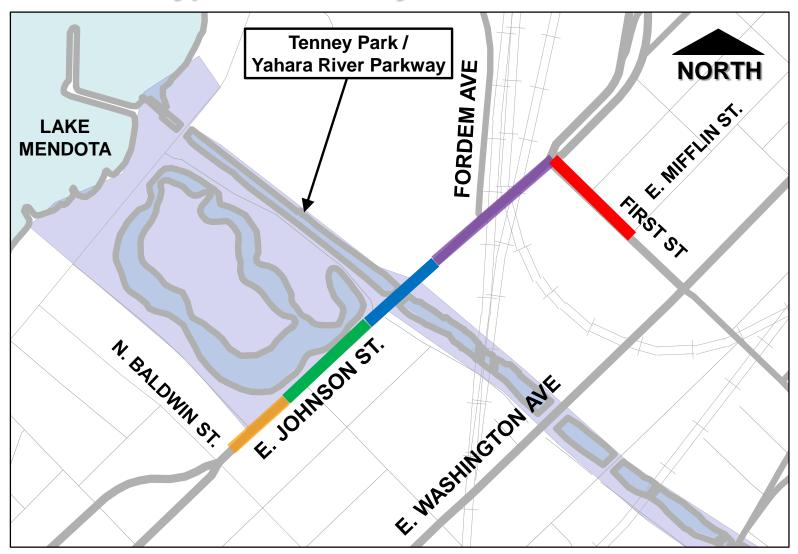
#### **Overview of Preliminary Design**

- Typical Cross Sections
- First Street Intersection Improvements
- Sidewalk Improvements
- Crossing Improvements
- RR Crossing Improvements
- Construction Staging
- Lighting



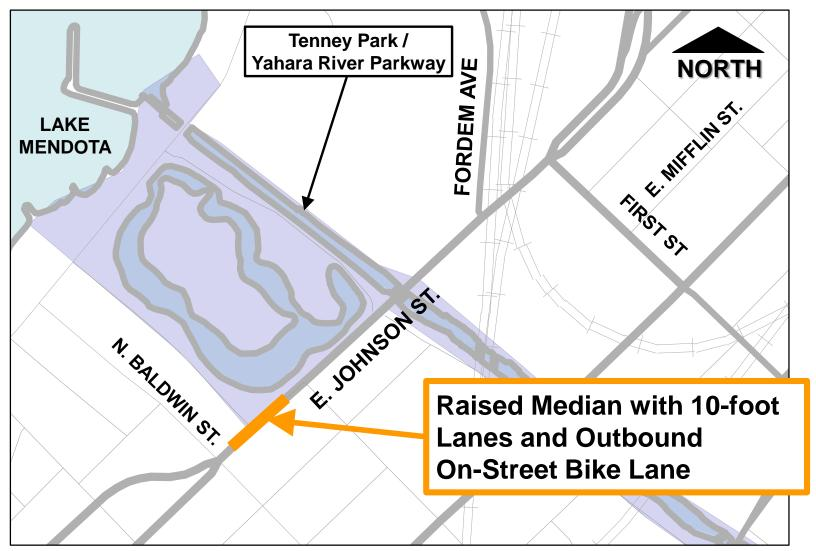


#### **Typical Roadway Cross Sections**



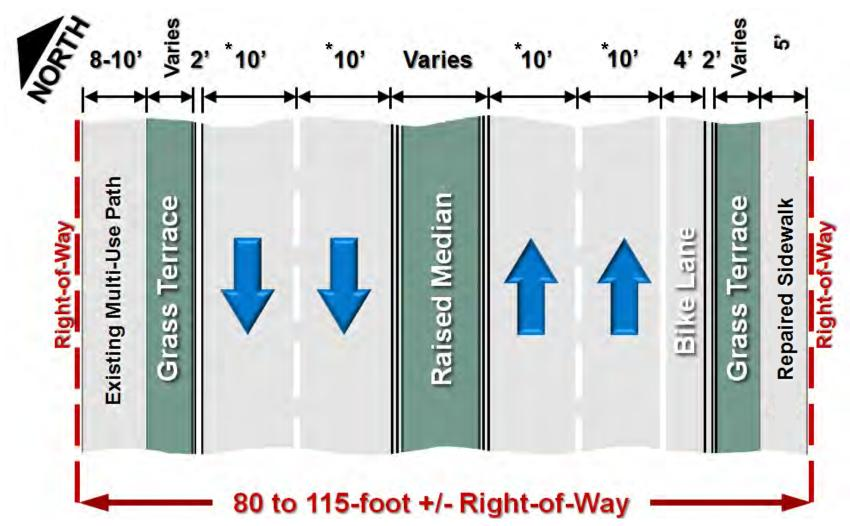


#### **Typical Roadway Cross Sections**



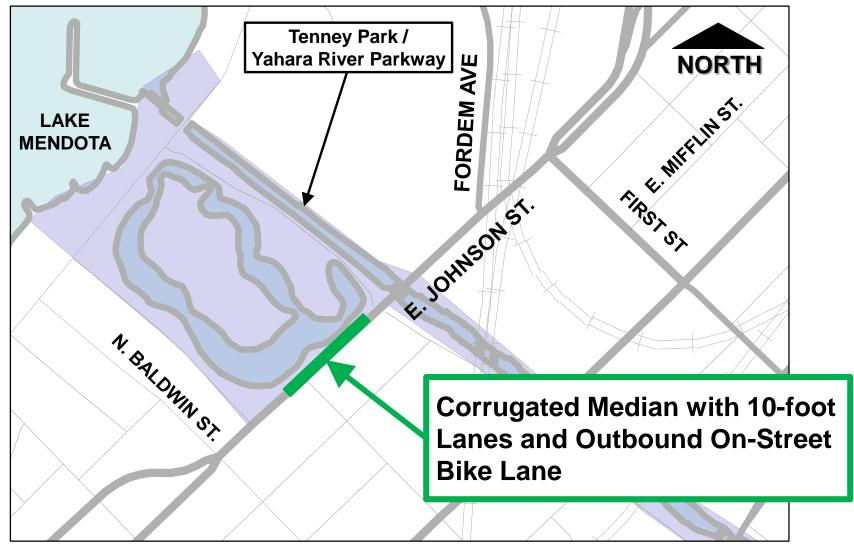


### Typical Roadway Cross Section -Raised Median with 10-foot Travel Lanes & Outbound Bike Lane-



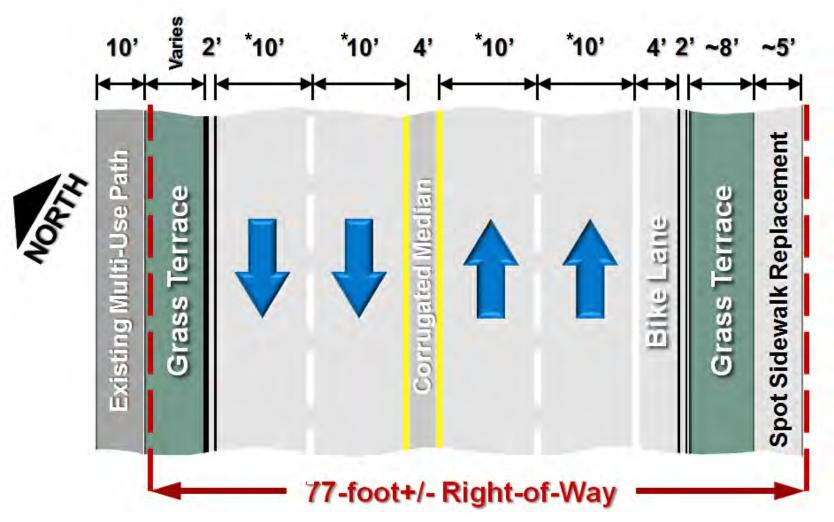


#### **Typical Roadway Cross Sections**



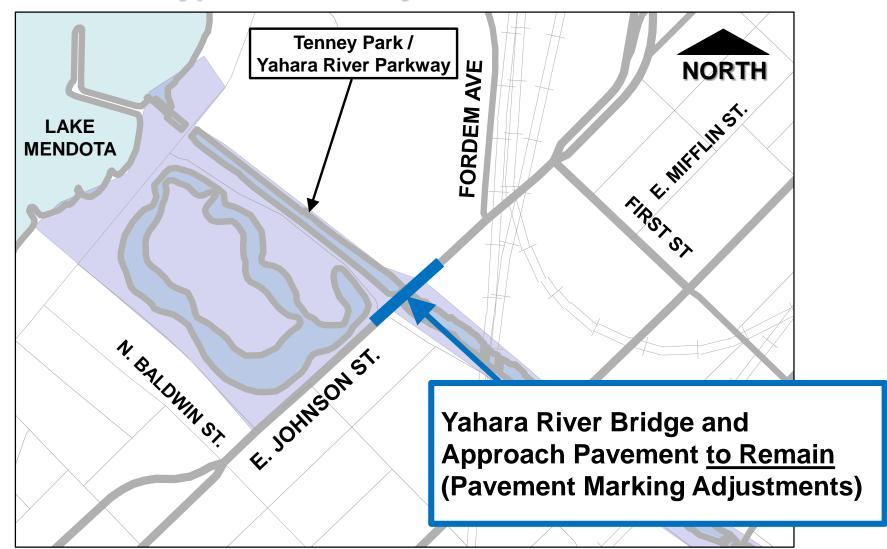


# Typical Roadway Cross Section -10-foot Travel lanes with Outbound Bike Lane-



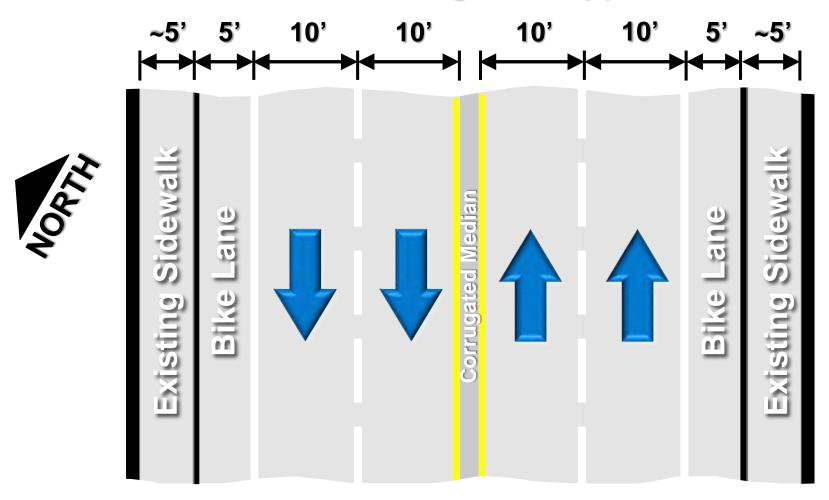


#### **Typical Roadway Cross Sections**





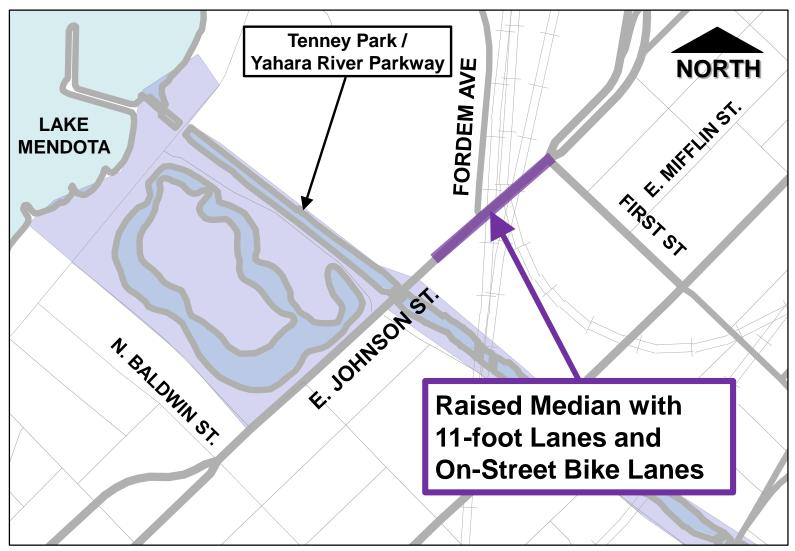
# Typical Roadway Cross Section -Yahara River Bridge and Approaches-





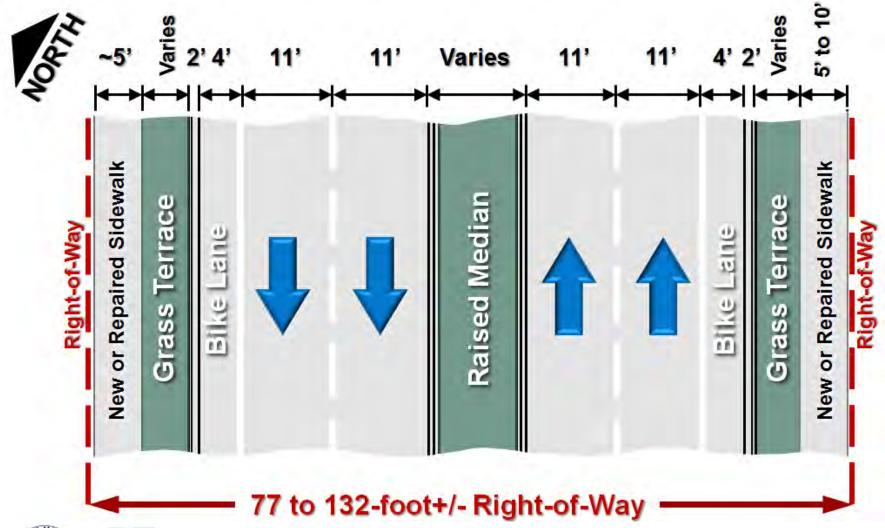
-Existing Yahara River Bridge Pavement and Sidewalk to Remain-

#### **Typical Roadway Cross Sections**



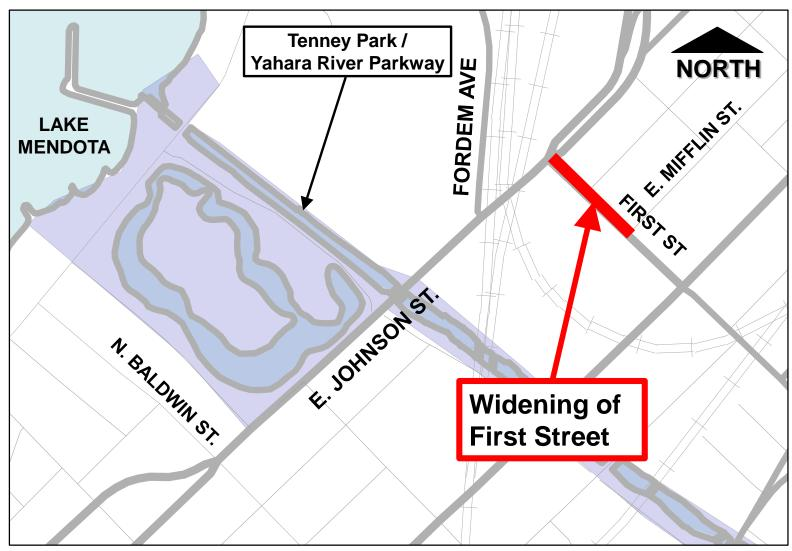


### Typical Roadway Cross Section - Raised Median with On-Street Bike Lanes-

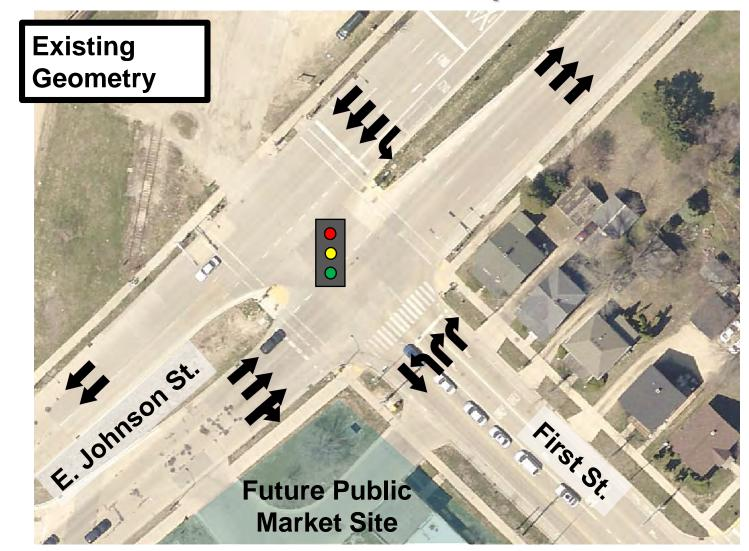




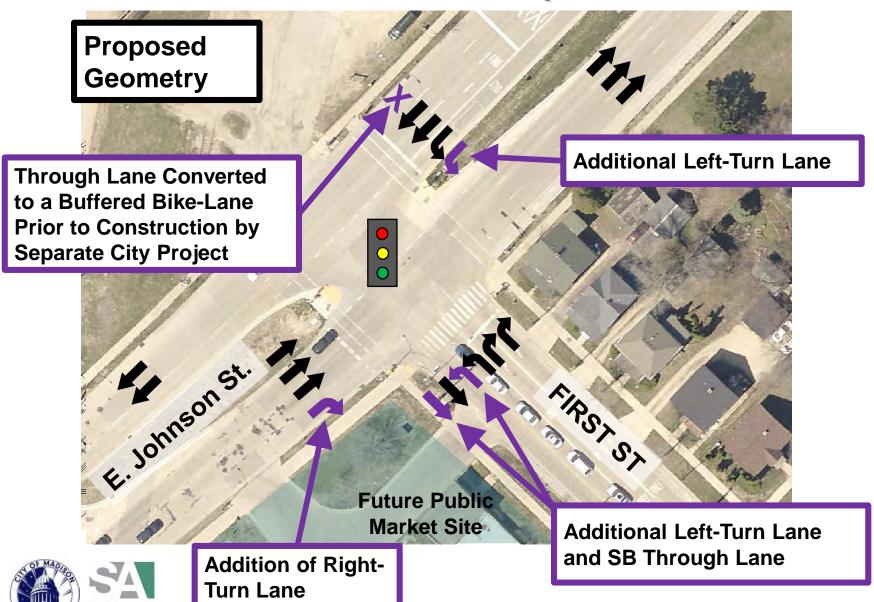
#### **Typical Roadway Cross Sections**





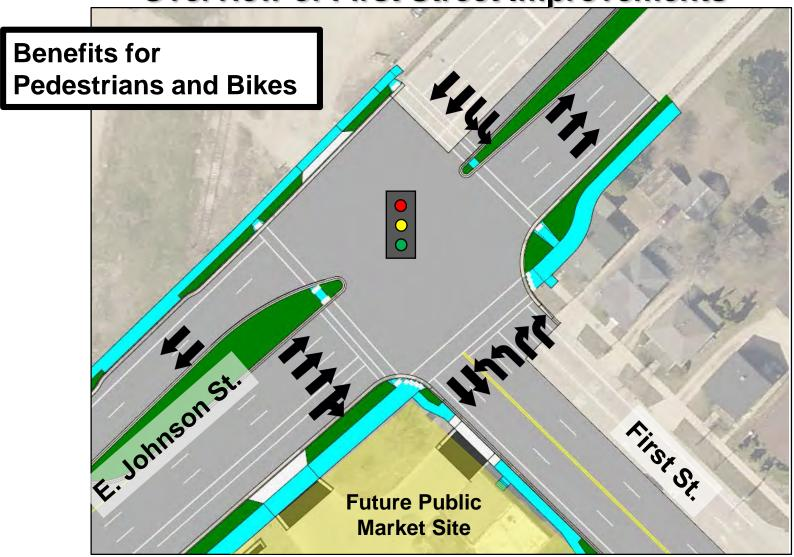




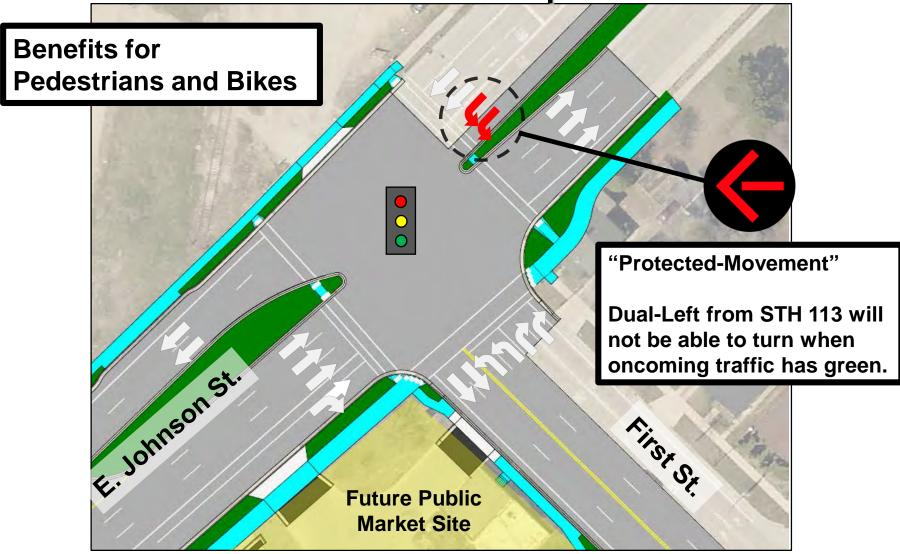




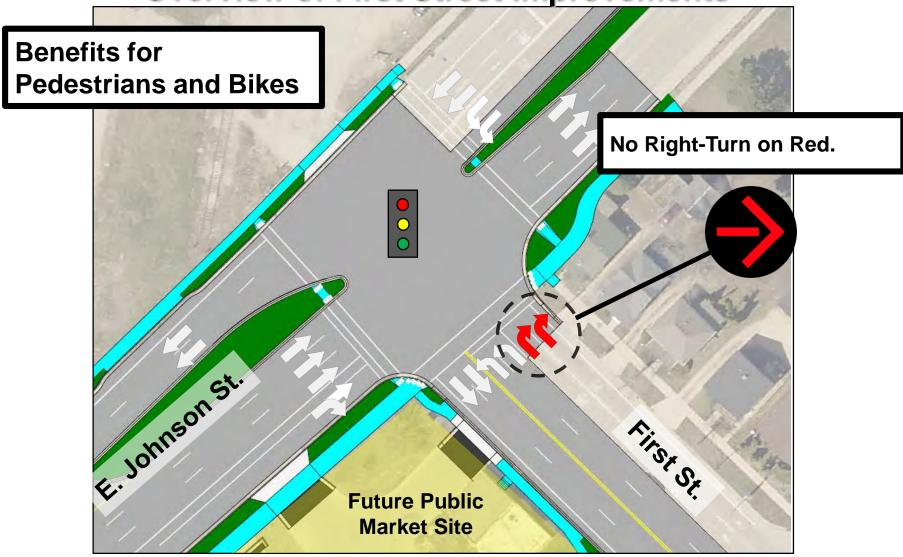




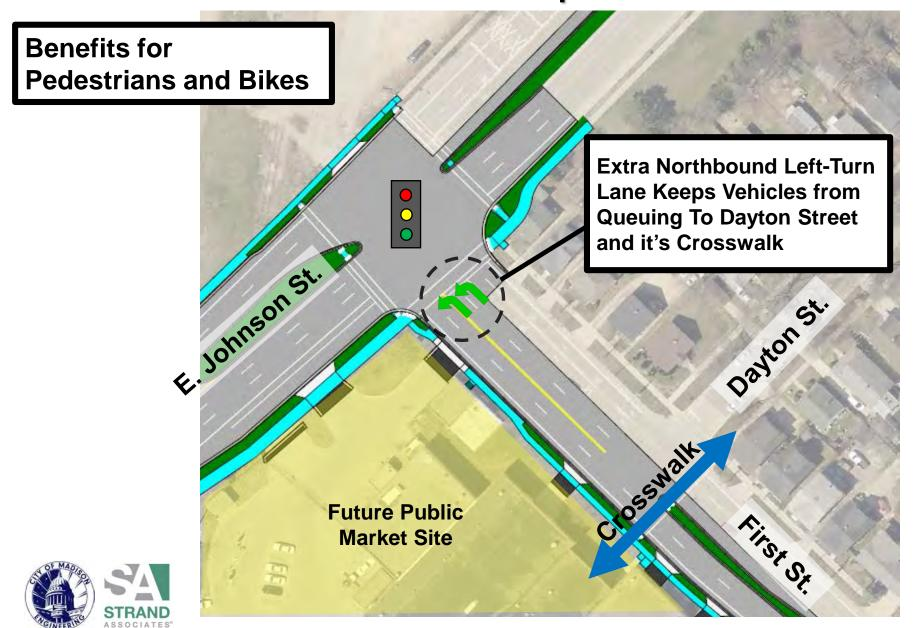




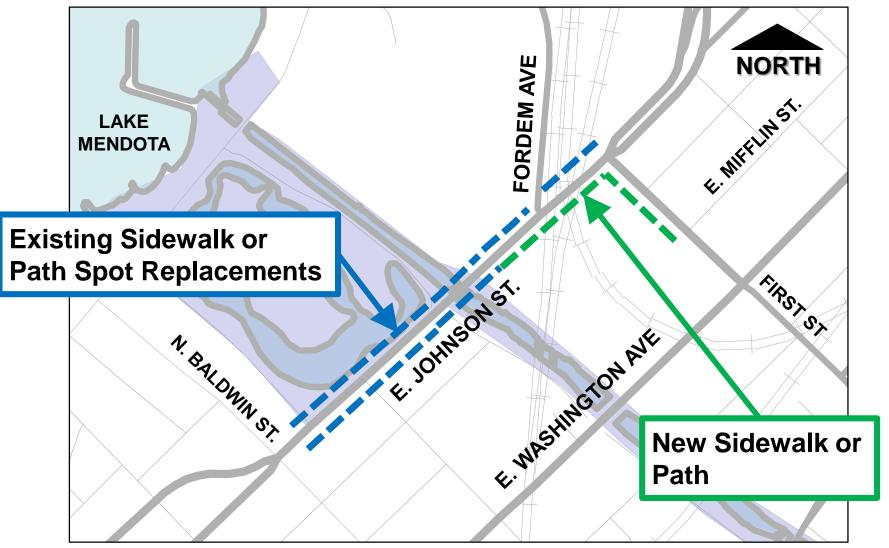








#### **Sidewalk Improvements**





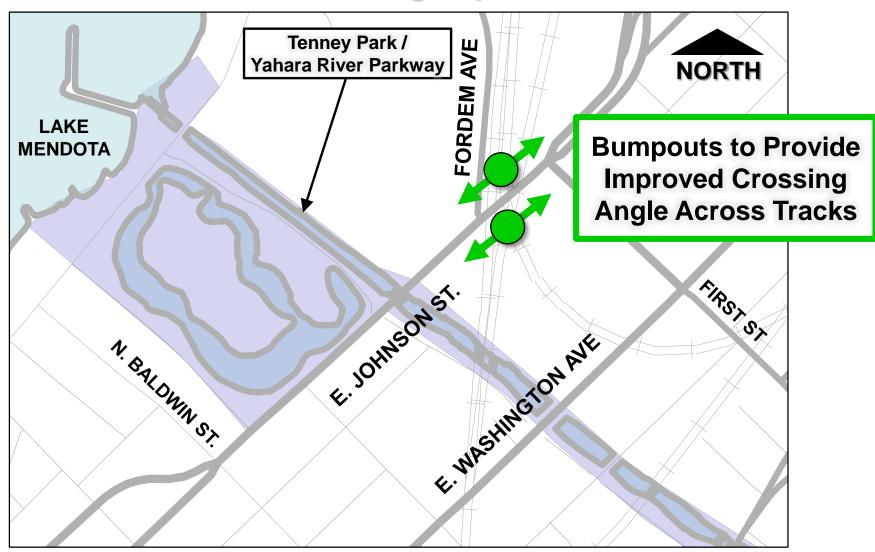
#### **Crossing Improvements**

- ADA Compliant curb ramps will be provided.
- Crosswalks will be marked.
- Will look at similar colored crosswalk markings (shown in picture) as needed.





#### **Railroad Crossing Improvements**



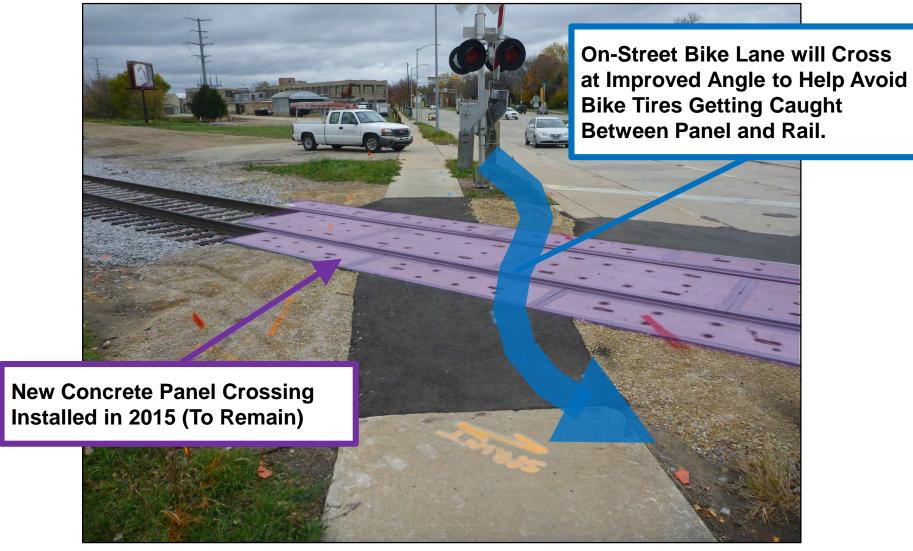


#### **Railroad Crossing Improvements**

- Reconstructed roadway will match the new crossing surface installed in 2015.
- Improvements will be made to the angle of crossing for on-street bike lanes and sidewalk.

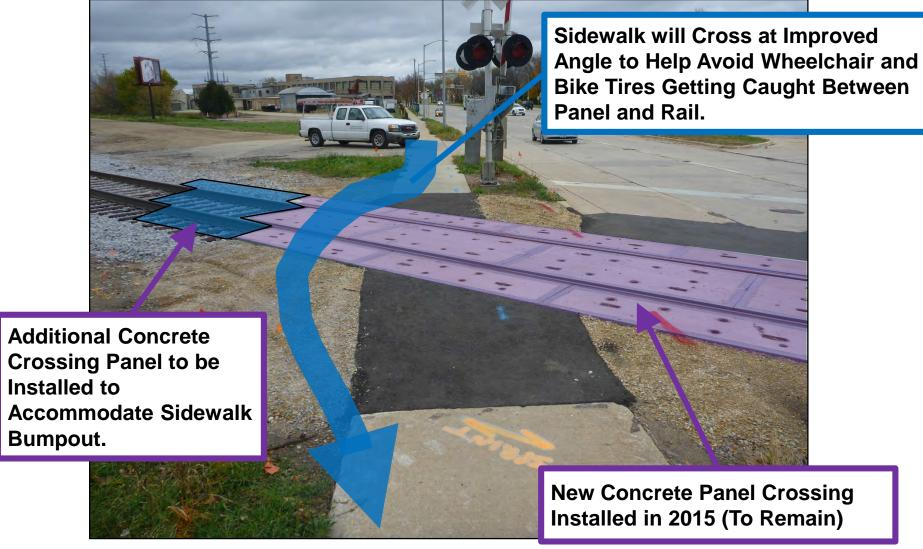


#### Railroad Crossing Improvements (Bikes)



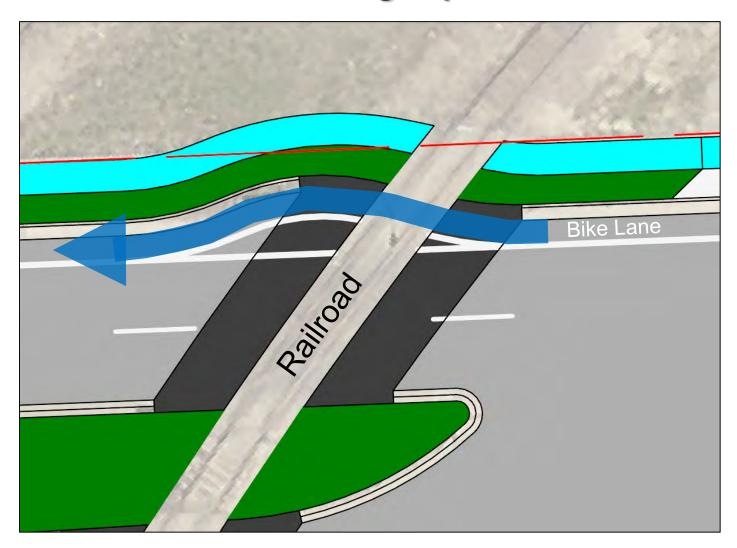


### Railroad Crossing Improvements (Sidewalk)





### **Railroad Crossing Improvements**





#### **Staging of Traffic During Construction**

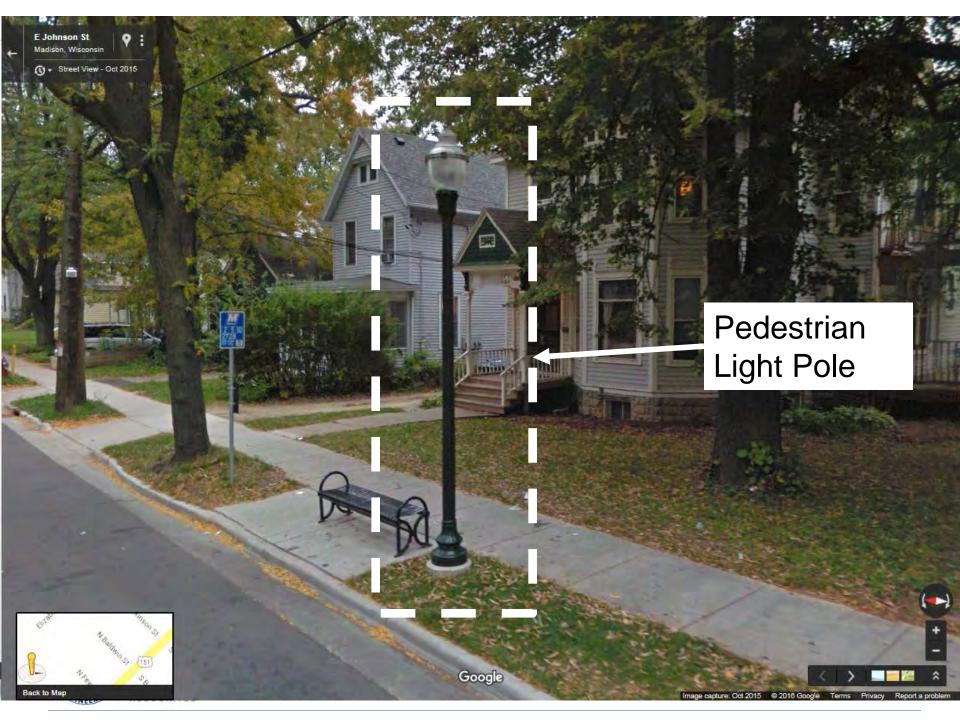
- E. Johnson Street will remain open to traffic during construction:
  - One travel lane in each direction.
  - Left-turn lanes at intersections (if space allows)
  - Sidewalk on one side of the roadway open at any given time.



### Lighting

 Combination of shorter pedestrian lights with taller "standard" light poles.





# Impacts to Park Spaces / Section 4(f) Resources & Historic Properties

- Tenney Park/Yahara River Parkway
  - Public Park Space
  - On National Register of Historical Places
  - City of Madison Landmarks





# Impacts to Park Spaces / Section 4(f) Resources & Historic Properties

- Scope of Impacts Anticipated:
  - Not anticipating impacts however may need temporary easements adjacent to Tenney Park to match in construction.
  - Grading limited to grass areas (no trees, equipment or other fixtures anticipated to be impacted).
  - The Yahara River Bridge will <u>not</u> be reconstructed.



#### **Anticipated Costs**

- Preliminary Roadway Cost of about \$4.9 Million.
  - Roadway partially funded with Federal funds.
  - Property owners will be assessed for the local share per City policy.
- Preliminary Sanitary and Water Cost of about \$0.9 Million.
  - No Federal funds.
- Total Cost for Project is about \$5.8 Million.



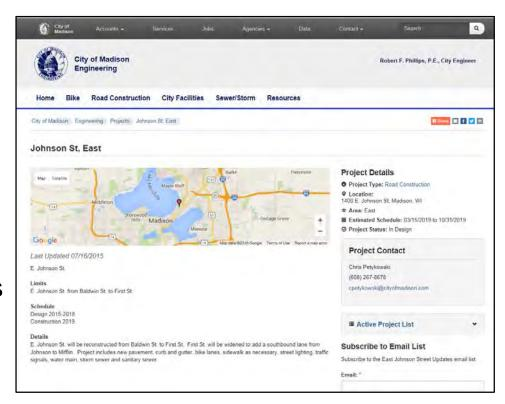
# Standard Assessment Policy for Projects with Federal Funding

- Assessment policy applies to all projects.
- Existing concrete curb & gutter, existing sidewalk & driveway aprons: Federal 60%, Owners 20%, City 20%
- Water, storm sewer and sanitary sewer main paid for be City, except:
  - Private storm connection 50% assessable
  - Sanitary lateral 75% City / 25% Property Owner
- Street lighting 60% Federal and 40% Property Owner.



#### **Additional Information/Stay Up-to-Date**

- Project Website
  - Project Contact Info.
  - PDF of this Presentation
  - PDF of Preliminary Plans
  - Sign-Up for Project Updates



http://www.cityofmadison.com/engineering/projects/johnson-st-east



# Questions





Excellence in Engineering Since 1946