Public Information Meeting

May 24, 2012

County Highway M Cross Country Road to Prairie Hill Road



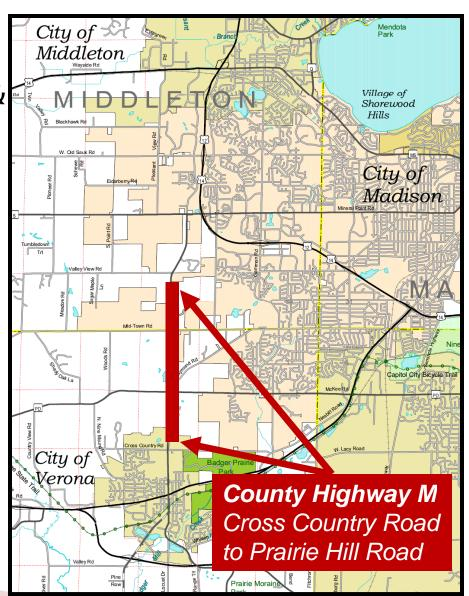




Meeting Agenda

Purpose

- Review project scope & goals
- Present preferred design
- Gather feedback
- Answer questions
- Format
 - Open house
 - Presentation
 - Q&A
 - Open house



Presentation Outline

- Project introduction
 - Project team
 - Project location & limits
 - Project scope & goals
- Preferred preliminary design alternative
 - Environmental review
 - Typical roadway sections
 - Intersection alternatives
 - Bike & pedestrian accommodations
- Updated project schedule
- Questions



Project Team



- City of Madison
 - Rob Phillips, P.E. City Engineer
 - · Chris Petykowski, P.E. Principal Engineer
 - Brian Smith, P.E. Traffic Engineer



- City of Verona
 - Ron Rieder, Director of Public Works
 - Bruce Sylvester, AICP, Director of Planning & Development



- Dane County
 - Pam Dunphy, P.E. Assistant Highway Commissioner
 - Matt Rice, P.E. Highway Engineer

Project Team



- MSA Professional Services
 - Jason DiPiazza, P.E.
 - Mike Statz, P.E.
 - Chase Kieler, E.I.T.



- SRF Consulting Group
 - Bill Dunlop, P.E.
 - Paul Chellevold, GISP



- Ourston Roundabout Engineers
 - Kevin Kuhlow, P.E.



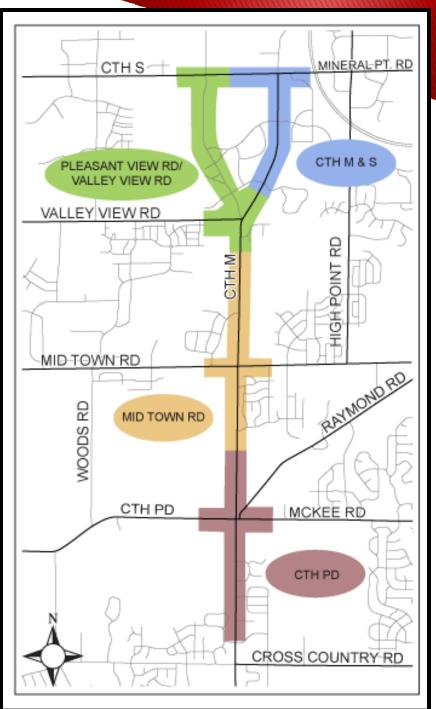
- Great Lakes Archaeological Research Center
 - Jennifer Haas, President
 - Katherine Shillinglaw, M.S., RPA



Project Location

- 2016 Construction
 - Flagstone Drive to Prairie Hill Road

- > 2015 Construction
 - Prairie Oaks Drive to Flagstone Drive



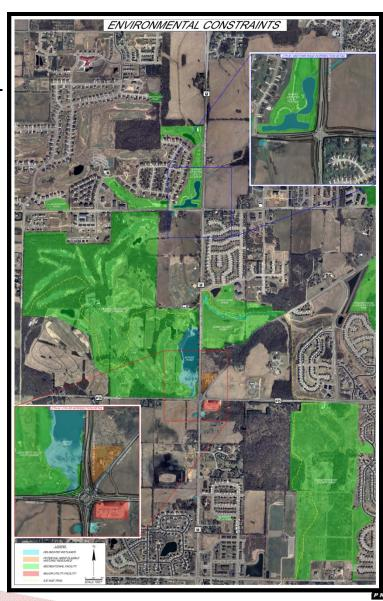
Project Goals

- Provide a safe and convenient corridor for all users, including:
 - Pedestrians
 - Bicyclists
 - Motor vehicles
 - > Transit
- Provide acceptable operating conditions for existing and future traffic volumes
- > Accommodate planned growth in the area
- Provide well designed intersections that minimize impacts



Environmental Review

- Historical Resources
 - Schroeder-Stickelberg-Thompson Farmstead
 - Archaeology sites
 - Gordon School
- Wetlands
 - Morse Pond
 - Badger Mill Creek
- Parks & Recreation
 - Golf courses
 - Dane County Park
 - Ice Age Trail
- Noise Analysis



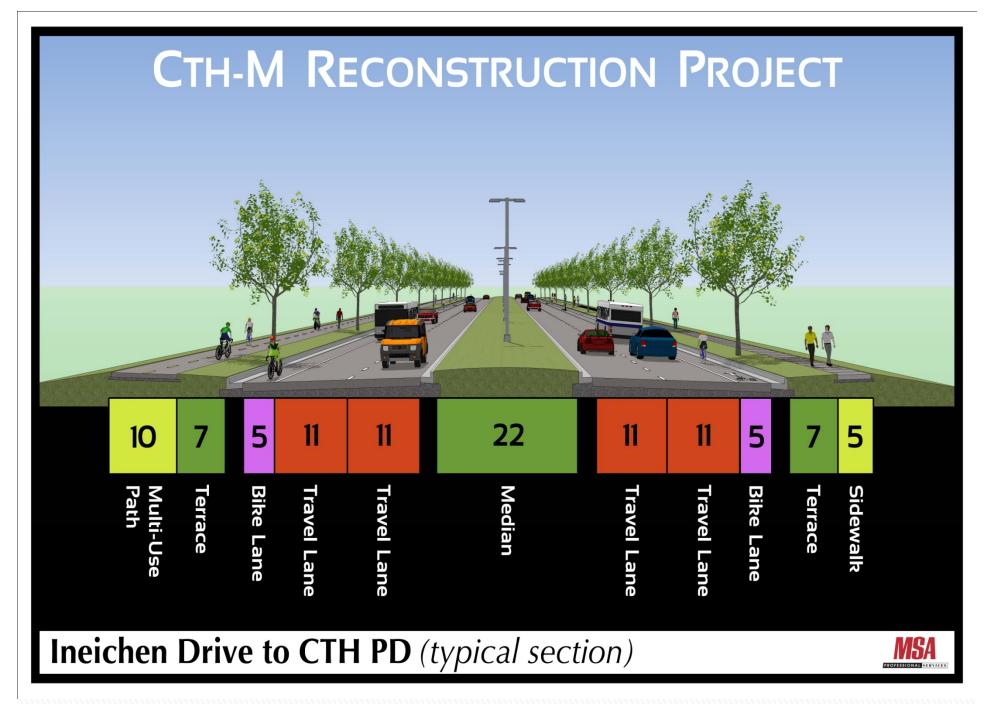


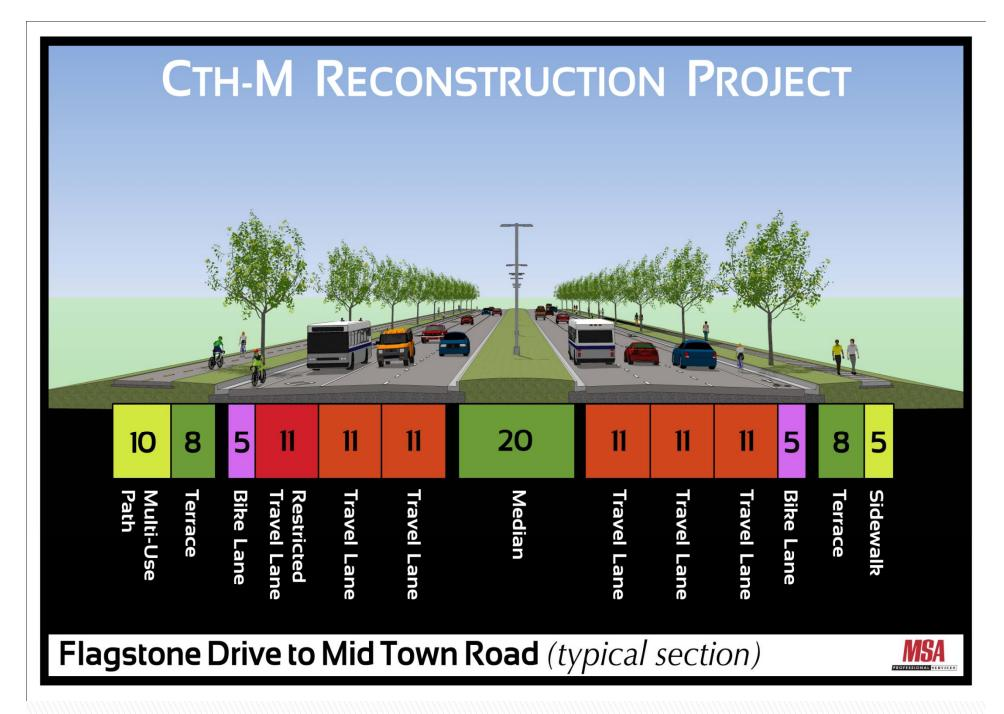
CTH M - Roadway section

Provide a safe and convenient corridor for all users

- Divided, urban roadway
 - Raised median with lighting
 - Curb and gutter
- 4 to 5 travel lanes
- Restricted use lanes (CTH PD to Valley View Road)
 - Buses & right turns
 - Allows for future capacity expansion
- Bike lanes through the entire corridor
- Multi-use paths
- Sidewalks
 - Constructed in developed areas
 - Grading for in undeveloped areas



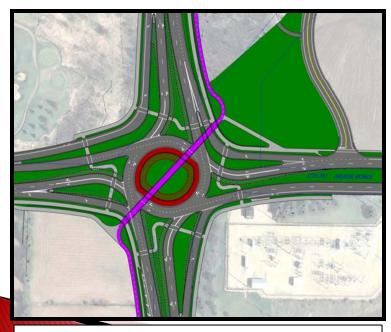




Intersection Improvements

Provide well designed intersections that minimize impacts

- CTH PD and Mid Town Road intersection design alternatives
 - Preferred alternatives selected after consideration of stated project goals and public comment.



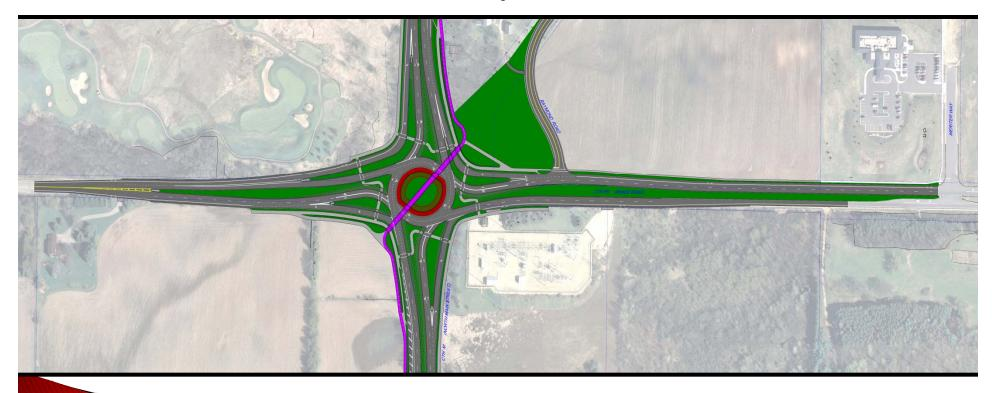
Roundabout Alternative - CTH PD



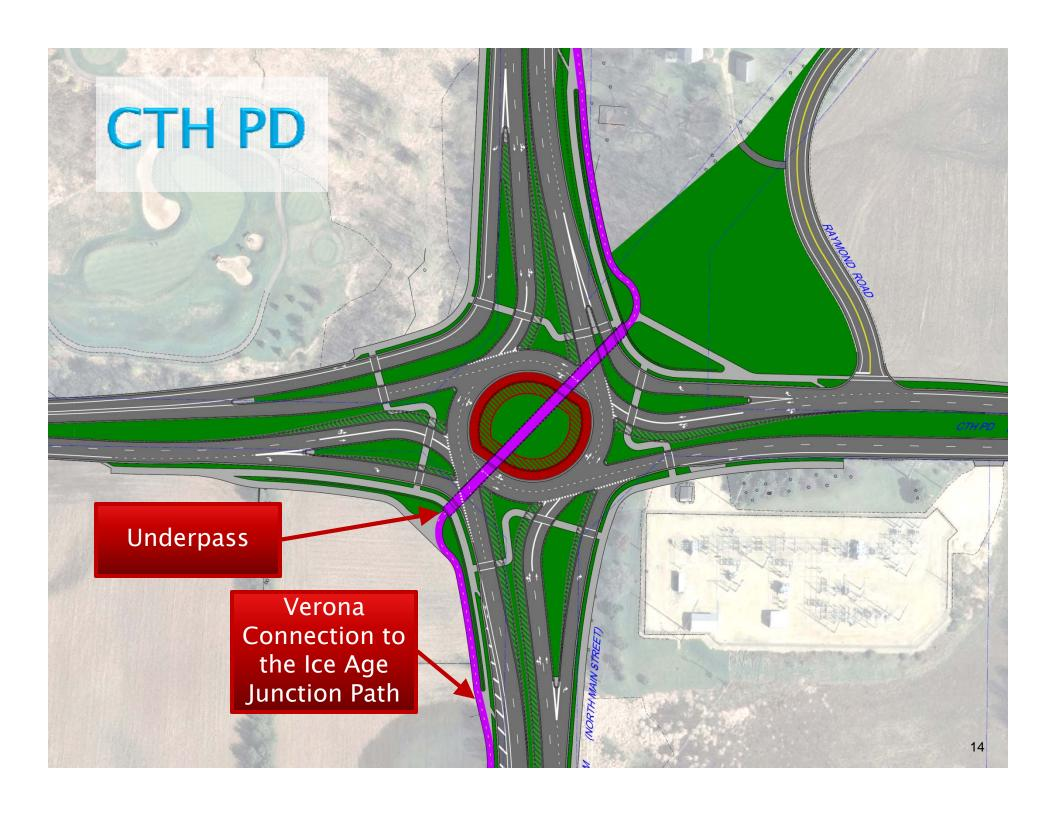
Traffic Signal Alternative - Mid Town Road

CTH PD

- Designed for 4 lane divided arterial
- East Limits at Meriter Way





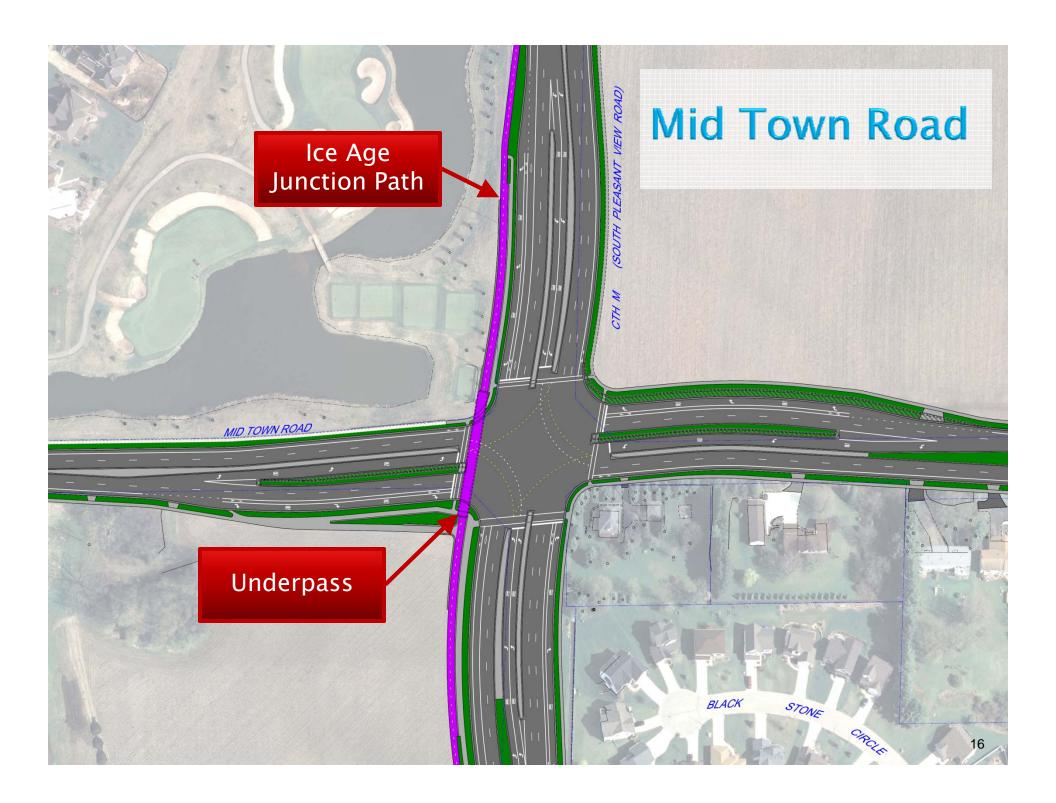


Mid Town Road

- Designed for 4 lane arterial
- ▶ Limits: Waterbend Drive to Waldorf Boulevard







Raymond Road

Accommodate planned growth in the area

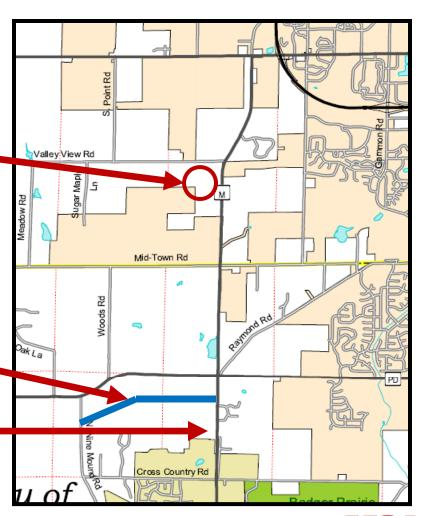
- CTH PD intersection
 - High traffic volume limits safe and efficient connection
- Neighborhood plan
 - Under review with planned revisions
 - New connections to CTH M and CTH PD considered
- Reconstruction to Hickory Ridge Road
 - New storm and sanitary sewer will follow Raymond Road



Future Streets

Accommodate planned growth in the area

- University Research Park
 - New street north of Waterbend Drive
- Verona North Neighborhood Plan
 - New East/West Collector
 - Individual parcel development





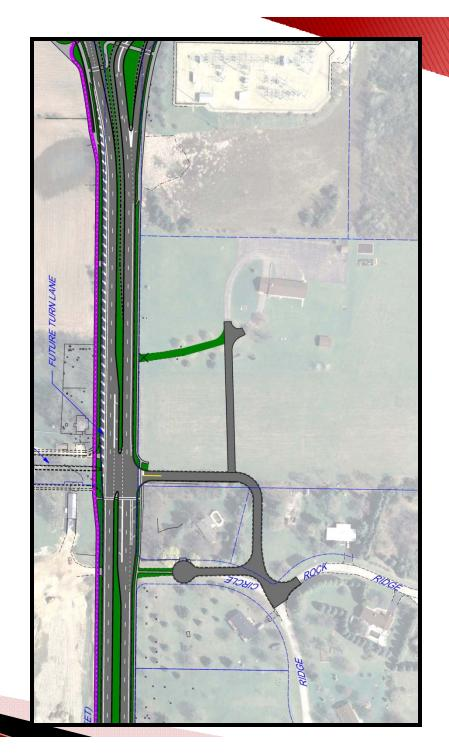
Existing Access

- Bering Drive/ Prairie Oaks Drive
 - Full access maintained
- Harmony Drive
 - Full access maintained (Left turn lane provided)
- Ineichen Drive
 - Full access maintained (Left turn lane provided)
- Stony Ridge Circle
 - Right in-right out only at south access
 - Full access relocated to new intersection location



Stony Ridge Circle

- New full accessconnection
- Ties into anticipated East/West collector





Existing Access

- Flagstone Drive
 - Full access maintained (Left turn lane provided)
- Shale Drive
 - Right-in/Right-out maintained
- Waterbend Drive
 - Full access maintained (Left turn lanes provided)
- Prairie Hill Road
 - Full access maintained (Left turn lane provided)
- Private Driveways
 - Right-in/Right-out is typical



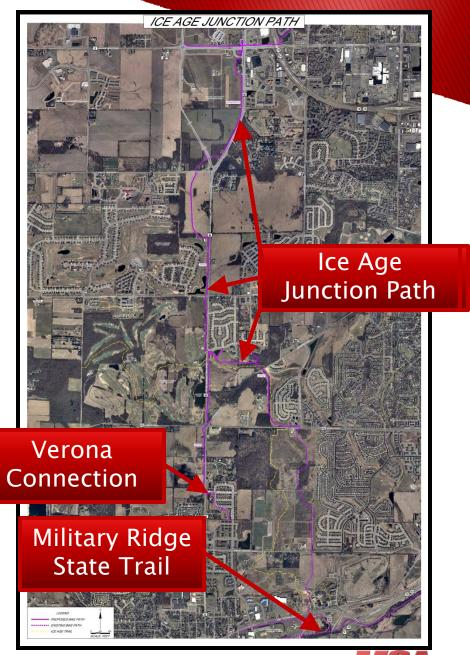
Design Updates

- Changes made since PIM #1 (December 8, 2011)
 - New southern limits of Verona Extension to the IAJ path (Ineichen Drive)
 - Full access for Harmony Drive
 - Raymond Road connection to CTH PD
 - Left in access at OJ Noer Turf Research Facility
 - Full access for Waterbend Drive at CTH M
 - Full access for University Research Park expansion



Bike Facilities

- Bike lanes
 - All arterials
- Bike Path
 - Ice Age Junction Path
 - Military Ridge Trail to West side of Madison
 - Verona Connection
 - Tie Verona North Neighorhood into Ice Age Junction Path





Grade Separated Crossings

Flagstone Drive

Mid Town Road

CTH PD



Existing underpasses for Ice Age Junction Path at Valley View Road



Project Schedule

- Current Status
 - Preliminary design
- Next Steps
 - Complete the environmental review
 - Develop final plans based on the preferred alternative
 - CTH PD Segment
 - Final plans complete: Summer 2014
 - Construction: Beginning 2015
 - Mid Town Road Segment
 - Final plans complete: Summer 2015
 - Construction: Beginning 2016



Feedback

- Sign in
- Review exhibits
- Ask questions
- Provide feedback& comments

on, South Pleasant \

City of Madison, South Pleasant View Road (Cross Country Road – Prairie Hill Road) CTH M Dane County Project I.D. 5992-09-81

The information in this document (including names, ad signatures) is not confidential, and may be subject to requirements of the Wisconsin open records law, sections.	disclosure upon request, pursuant to the
Use back page if more space is required.	
PLEASE PRINT	Send to: MSA Professional Services
Name:	2901 International Lane, Suite 300
Address:	Attn: Jason DiPiazza Madison, WI 53704
	Phone (800) 446-0679
	jdipiazza@msa-ps.com
Email/Phone:	



Questions?

Thank you!