#### **City of Madison**

# E. JOHNSON STREET PROJECT

(North Baldwin Street to First Street)

November 10, 2016









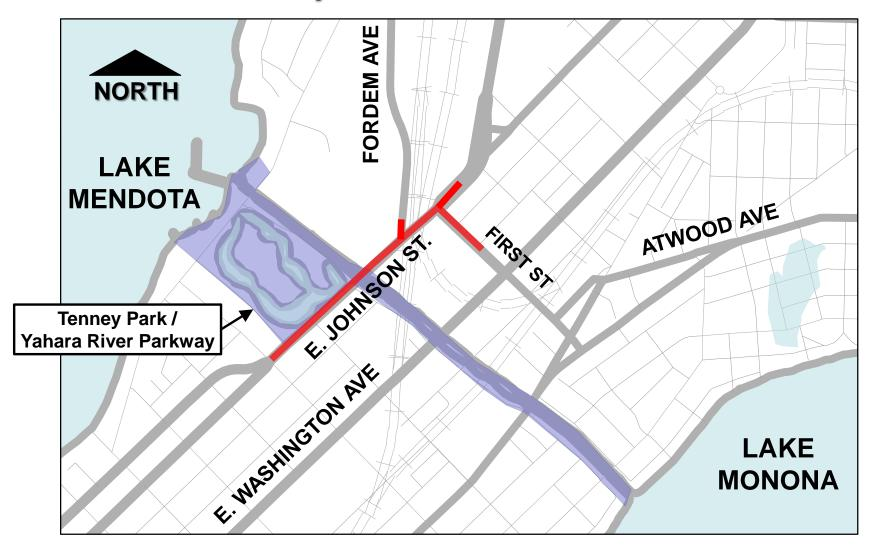
## **Overview**

- Project Location & Limits
- Need for Project
- Tentative Schedule
- Overview of Preliminary Design
- Impacts to Historical Properties & Park Spaces
- Anticipated Costs
- Project Website





## **Project Location and Limits**





Why Improve E. Johnson Street?

Incomplete Bicycle Accommodations

Poor Pavement Condition -

Address Long-Term Operational Needs

Underground Utilities










- Incomplete Bicycle Accommodations
  - Continuous bike accommodations not present.
  - Multi-use path provides accommodation on north side of roadway adjacent to Tenney Park.



- Poor Pavement Condition
  - Constructed in 1967
  - Pavement rated a 4/5 out of 10
  - Curb & Gutter rated 6 out of 10



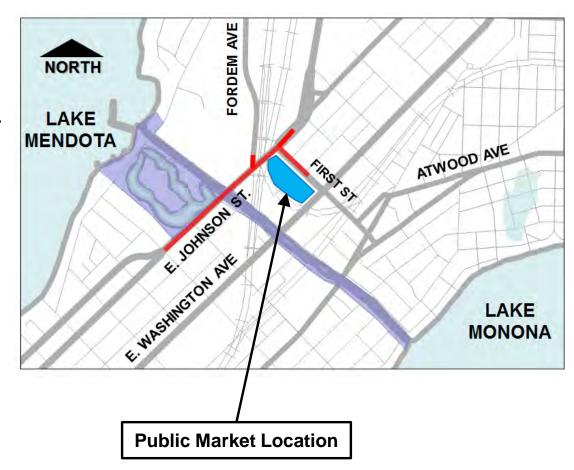
- Underground Utilities
  - Water Main
    - Mix of 4-inch and 12-inch built in 1912 and 1928
  - Sanitary Sewer
    - Ranges from 8 to 12-inches built in 1909, 1958, and 1975
  - Storm Sewer
    - 5 x 4-foot box built 1957
    - 10 x 4-foot box built 1951





#### **Additional Considerations**

- Long-term Planning for Future Public Market
  - Public meetings anticipated 2017.





#### **Tentative Schedule:**

- 30 Percent Design Summer 2015 to Spring 2016
- Public Meeting No.1 April 28, 2016
- Revise Design based on Public Meeting No. 1 Comments Summer/Fall 2016
- Public Meeting No.2 November 10, 2016
- Complete Preliminary Design Spring 2017
- Final Design Spring 2017 to Summer 2018
- Public Meeting No.3 (if needed) Summer 2018
- Public Meeting Prior to Construction Spring 2019
- Construction 2019



## **Project Scope:**

- New Pavement
- Curb and Gutter
- Widening of First Street
- Sidewalk Repairs and New Multi-Use Path
- Storm Sewer

- Lighting
- Sanitary Sewer
- Water Main
- Pavement Marking
- Signing



## **Overview of Preliminary Design**


- Typical Cross Section
- First Street Intersection Improvements
- Multimodal Improvements
- Crossing Improvements
- RR Crossing Improvements
- Construction Staging
- Lighting

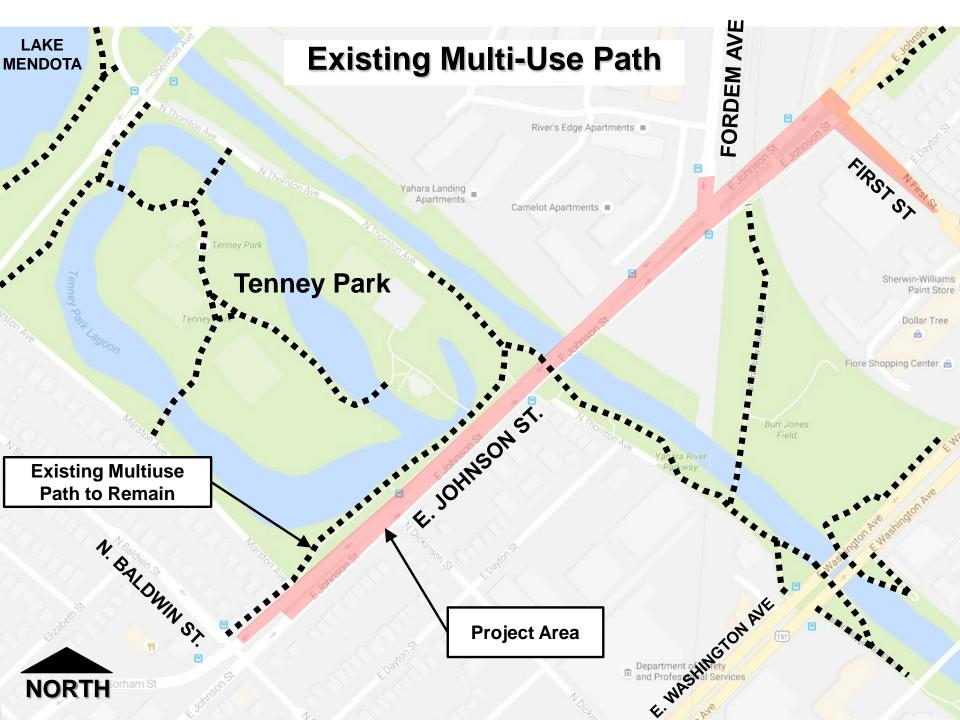




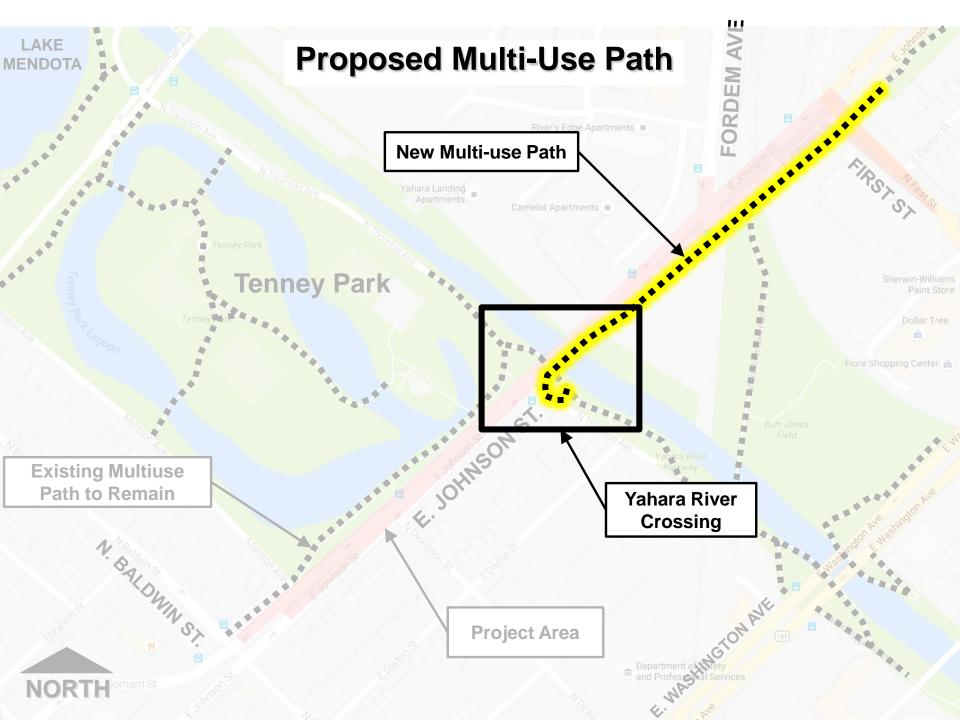
## Feedback at First Public Meeting in Spring 2016

- Bicycle Accommodations
  - On-street bike lanes not an acceptable option given high traffic volumes on E.
    Johnson Street
  - City's goal given the public feedback is to provide a continuous multi-use path along the length of the project.







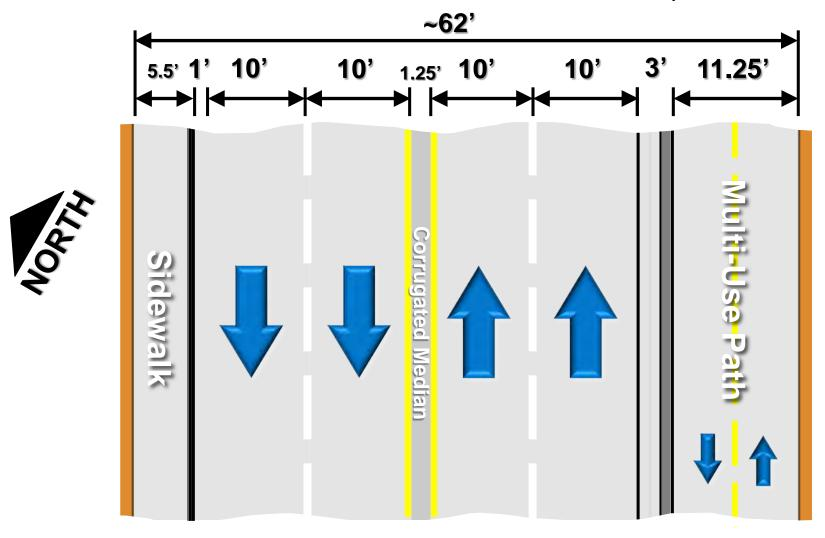


# **Existing Yahara River Bridge Looking East**




## Yahara River Bridge

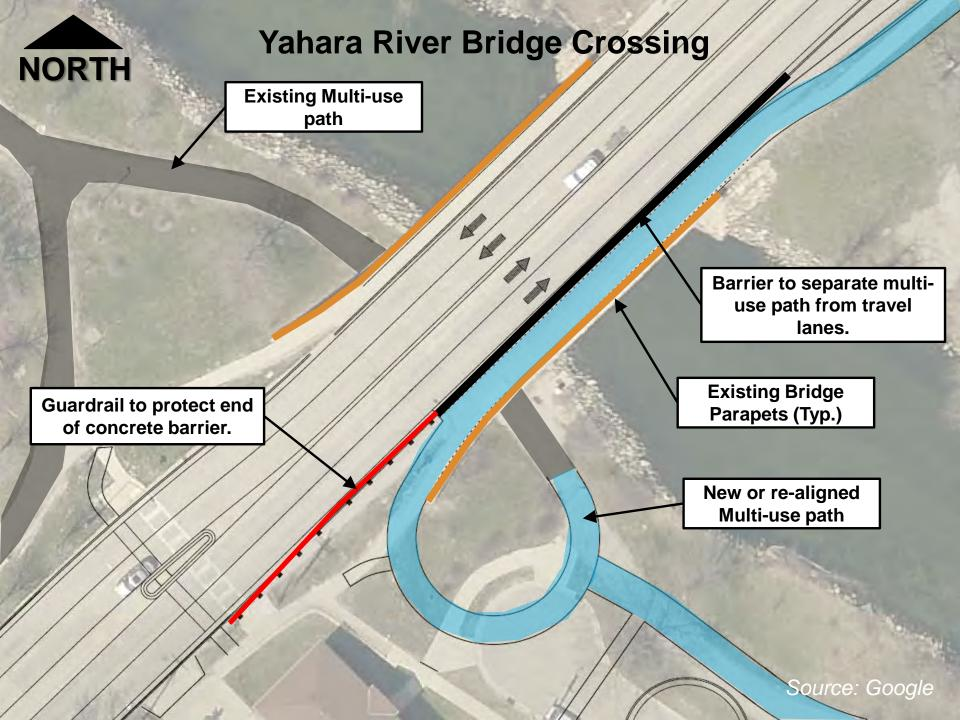
(Barrier-Separated Multi-Use on South Side w/ 10-foot Lanes and No On-Street Bike Lanes.)





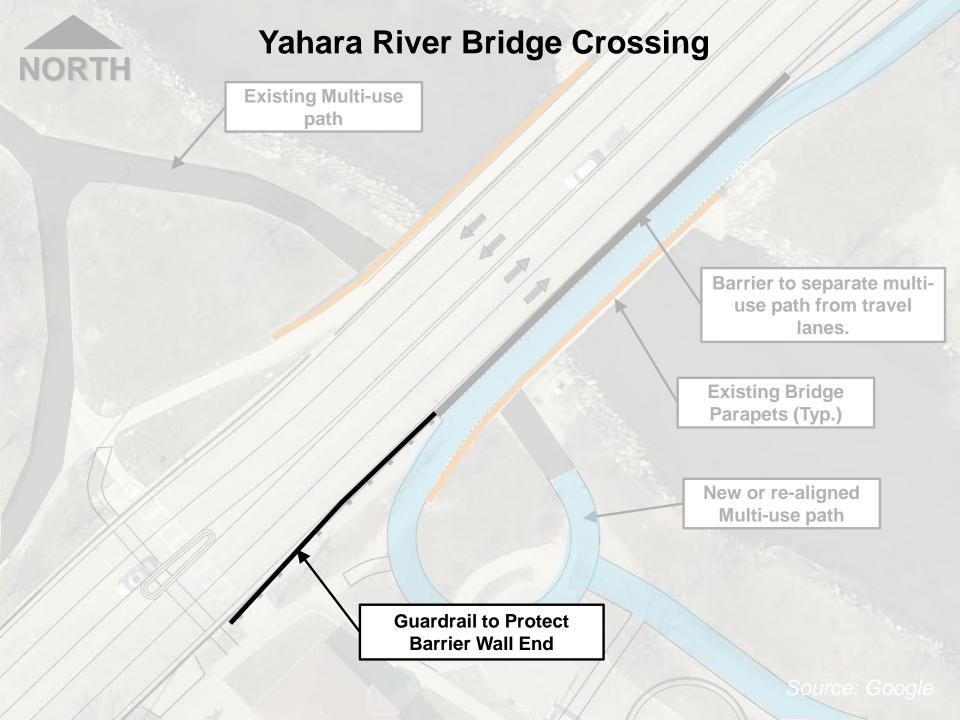
-Existing Yahara River Bridge Pavement Reconstructed-





## **Example of Barrier Separation on Bridge**

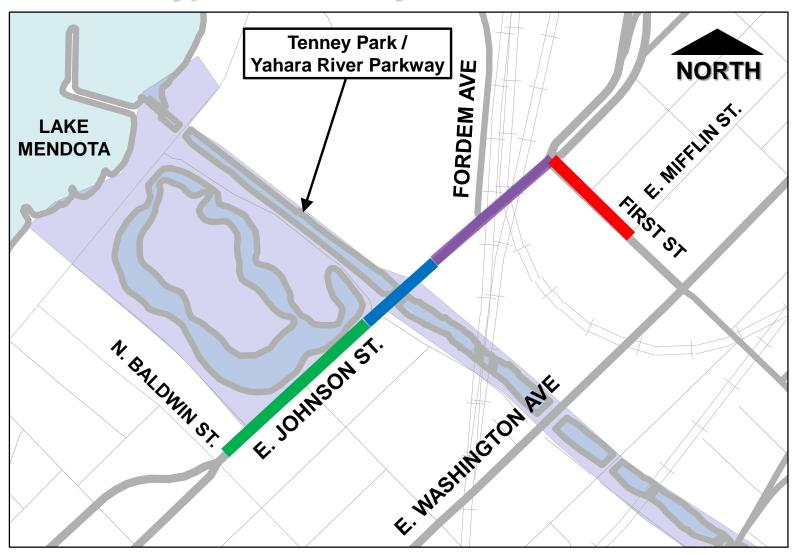




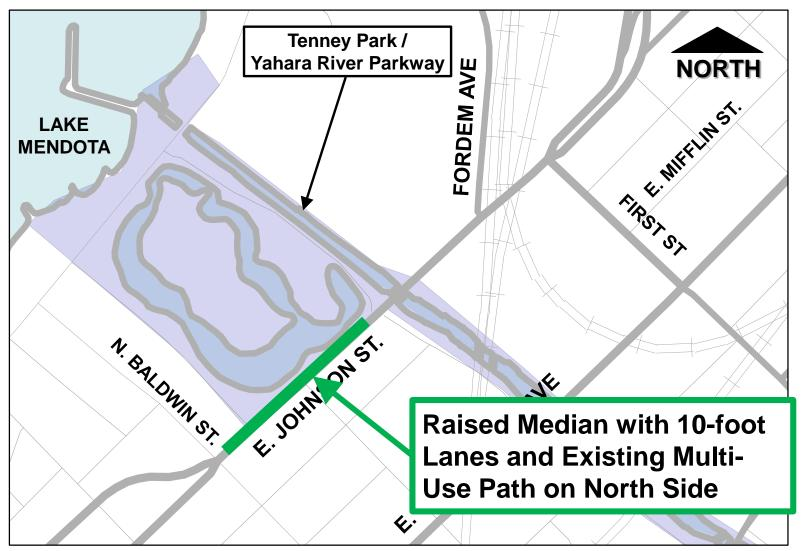


# **Example of Guardrail Protection on Barrier Separated Multi-Use Path**

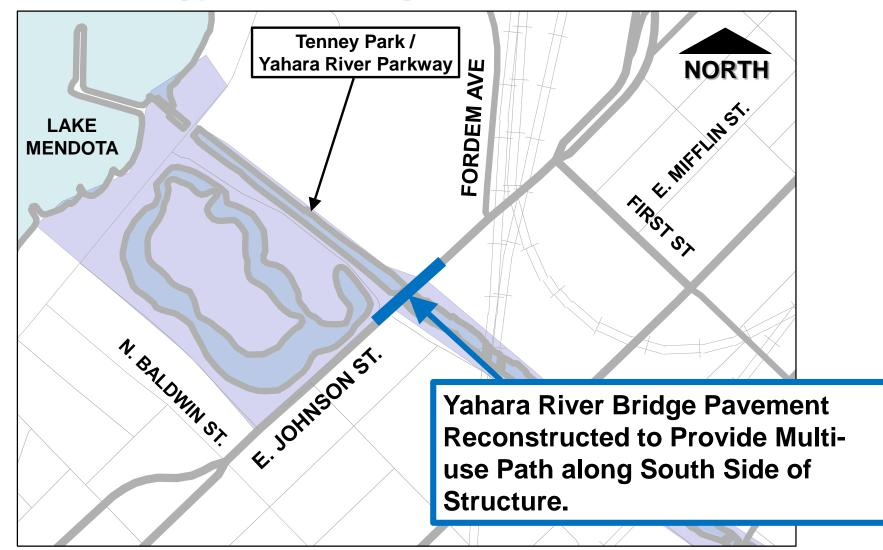




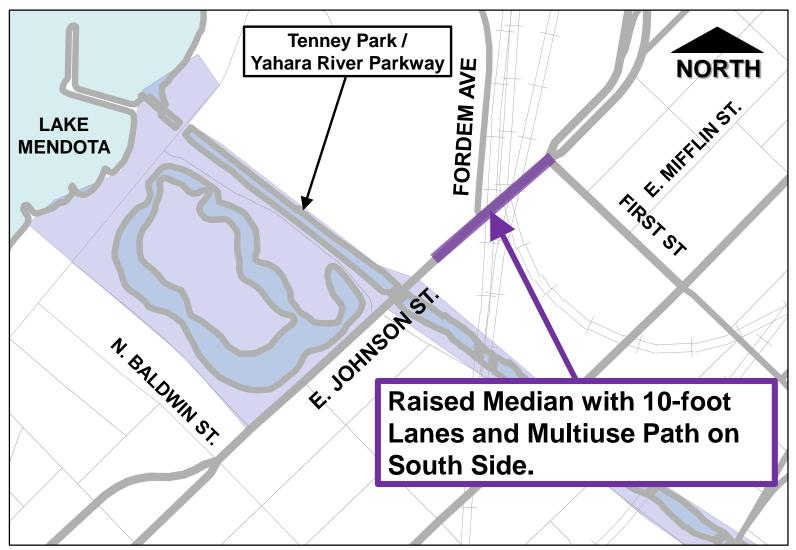




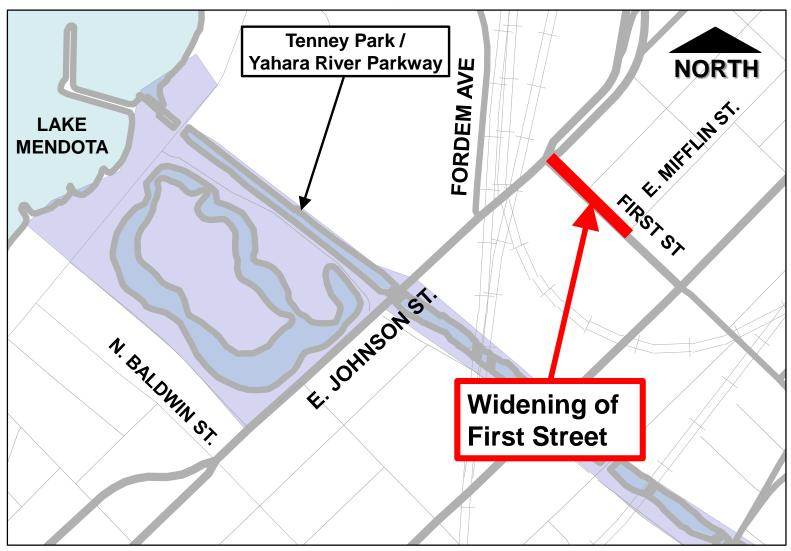






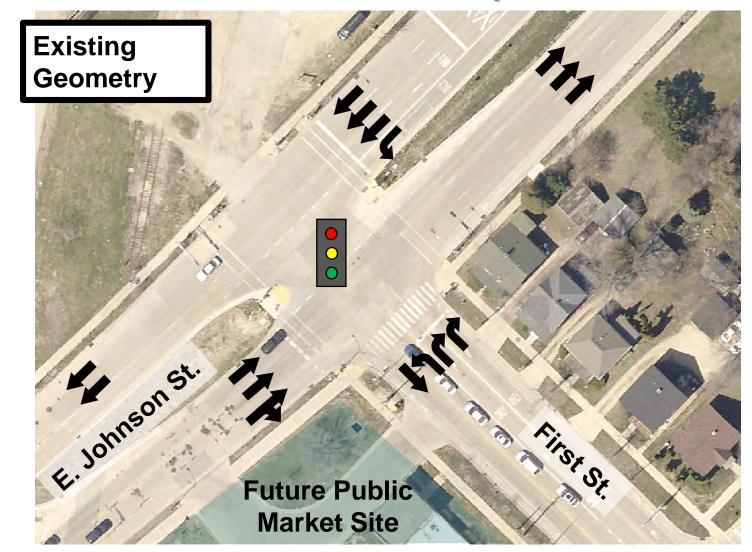






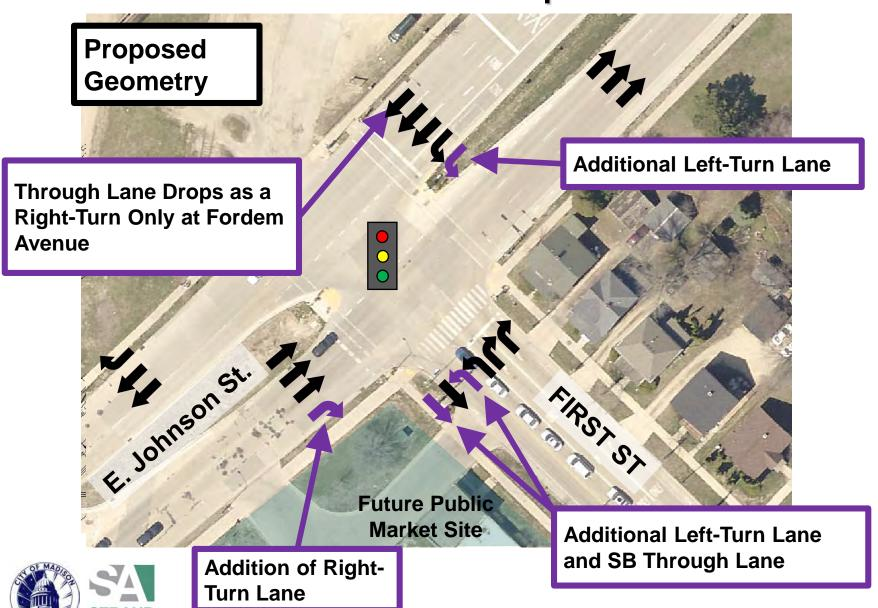


## **Overview of First Street Improvements**



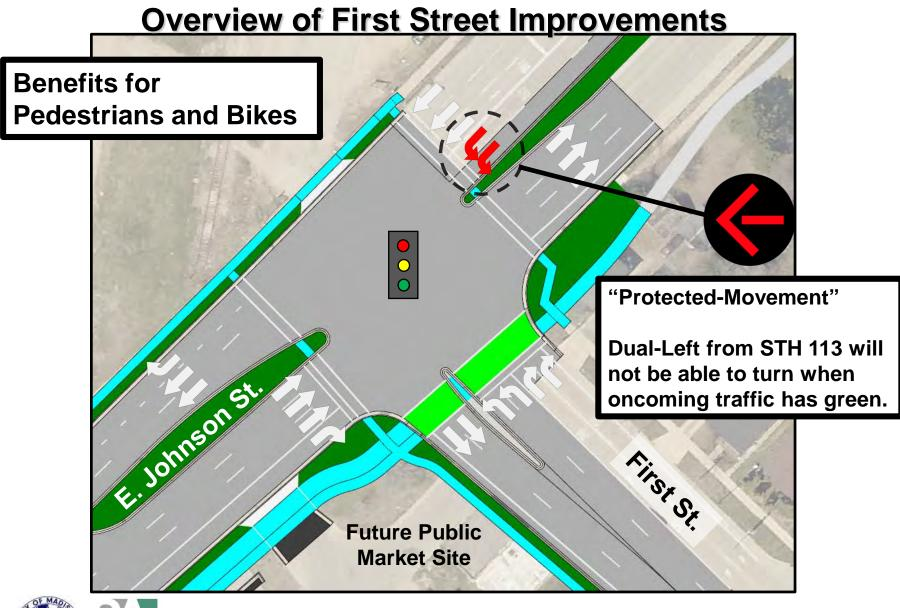


## **Overview of First Street Improvements**



Overview of First Street Improvements **Benefits for Pedestrians and Bikes** VII ST ST. **Future Public Market Site** 

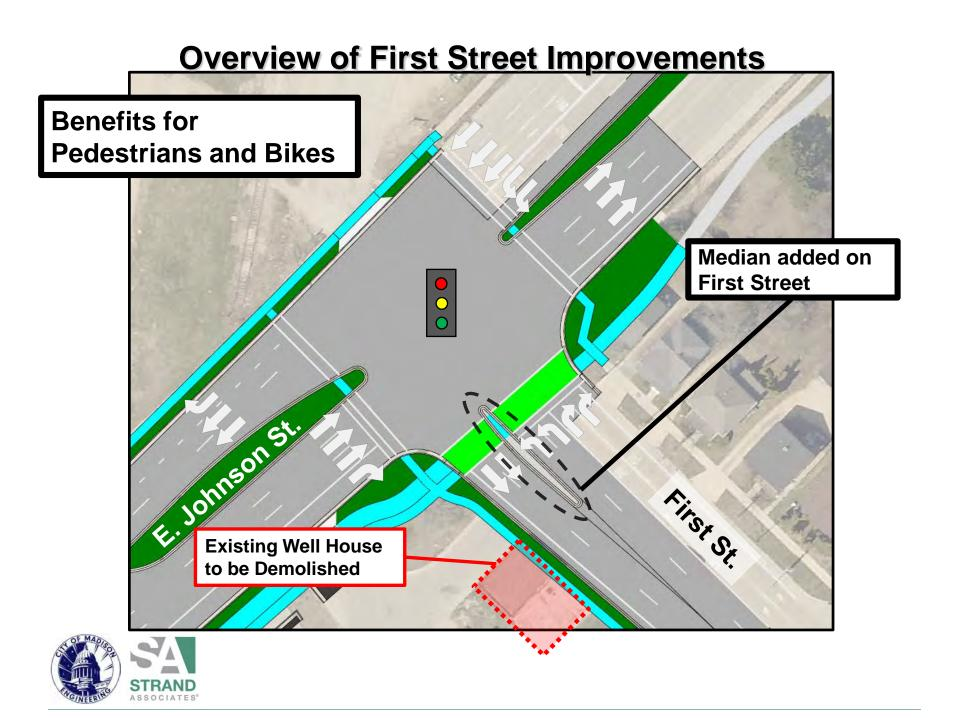




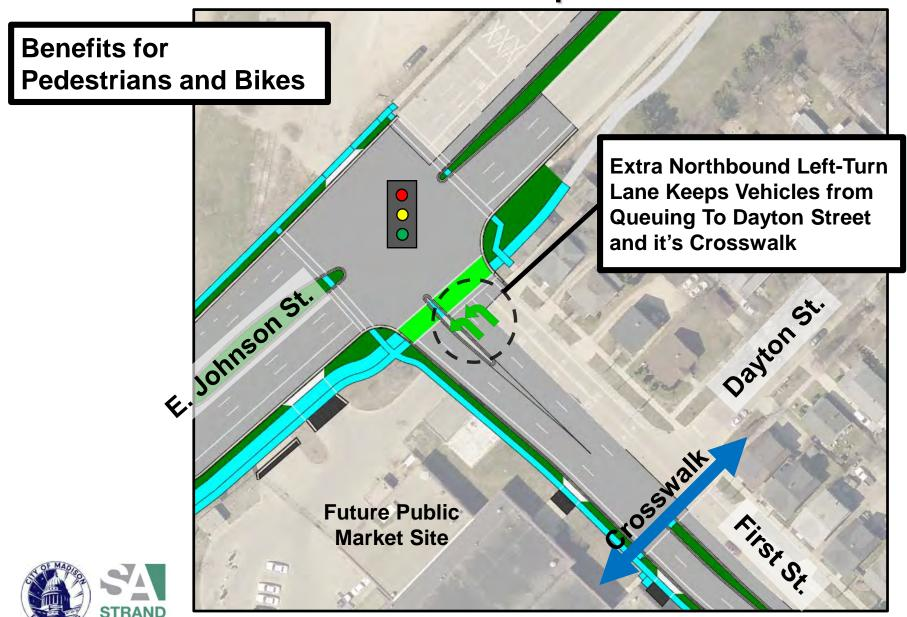


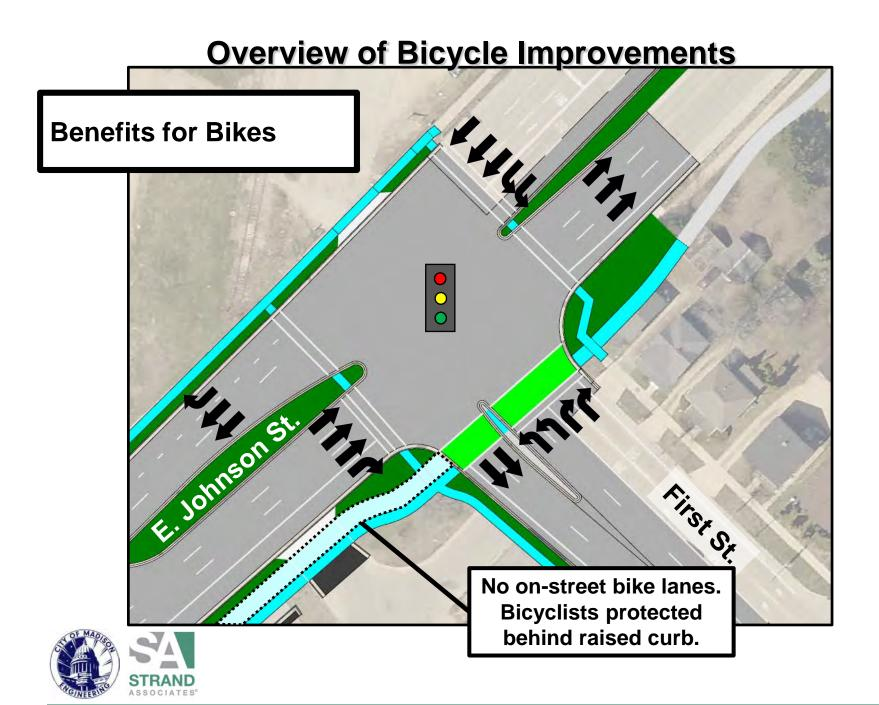
Overview of First Street Improvements **Benefits for Pedestrians and Bikes** No Right-Turn on Red. **Future Public Market Site** 





## **Overview of First Street Improvements**





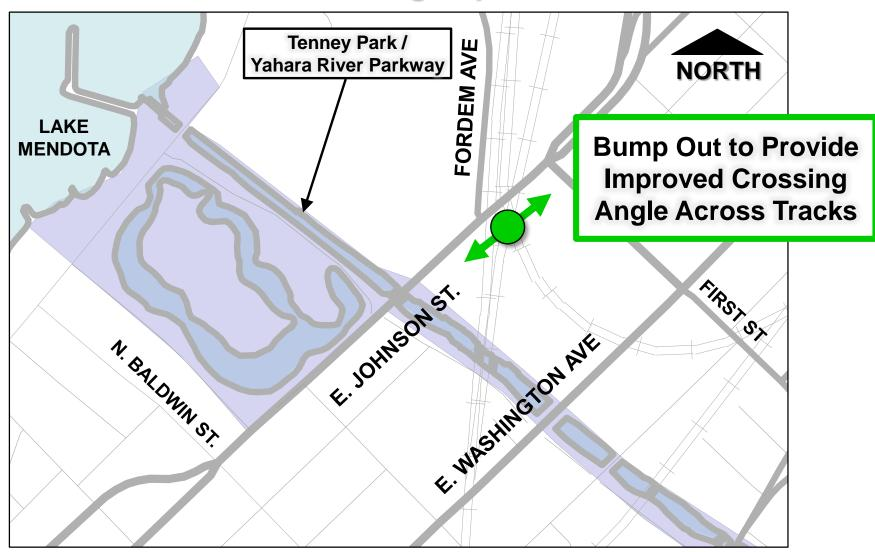
### **Crossing Improvements**

- ADA Compliant curb ramps will be provided.
- Crosswalks will be marked.
- Will look at similar colored crosswalk markings (shown in picture) as needed.





### **Railroad Crossing Improvements**



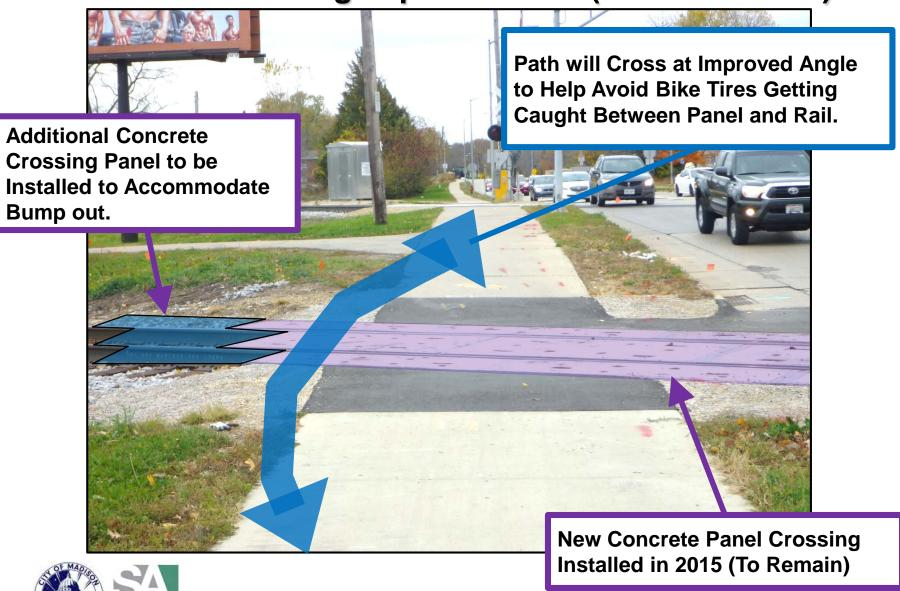


### **Railroad Crossing Improvements**

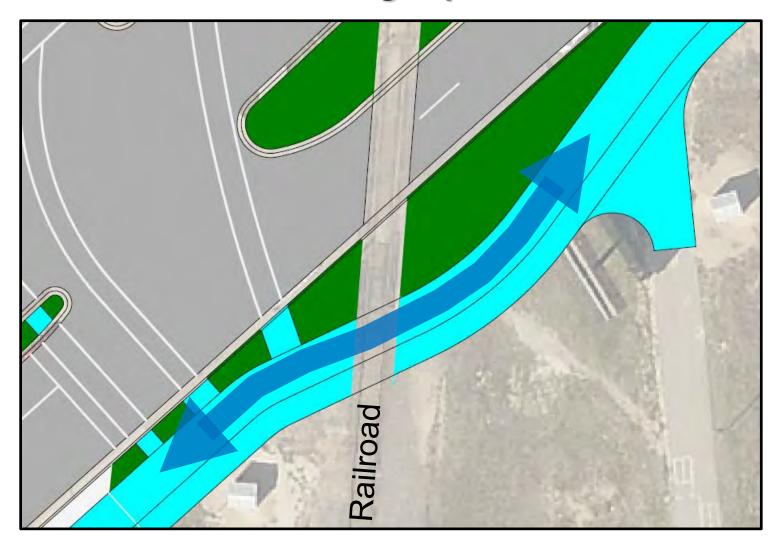
- Reconstructed roadway will match the new crossing surface installed in 2015.
- Improvements will be made to the angle of crossing for multi-use path.



### Railroad Crossing Improvements (Multi-Use Path)



### **Railroad Crossing Improvements**





#### **Design Trade-Offs with Current Layout**

- WisDOT standards apply because the project is using Federal funding.
- Design Trade-Offs:
  - Using minimum 10-foot wide travel lanes.
  - Less than minimum path width over bridge (11.25 feet vs. 12 feet)
  - Yahara River Bridge width substandard as a 4-lane undivided roadway.
- The above will require WisDOT approval.



### **Staging of Traffic During Construction**

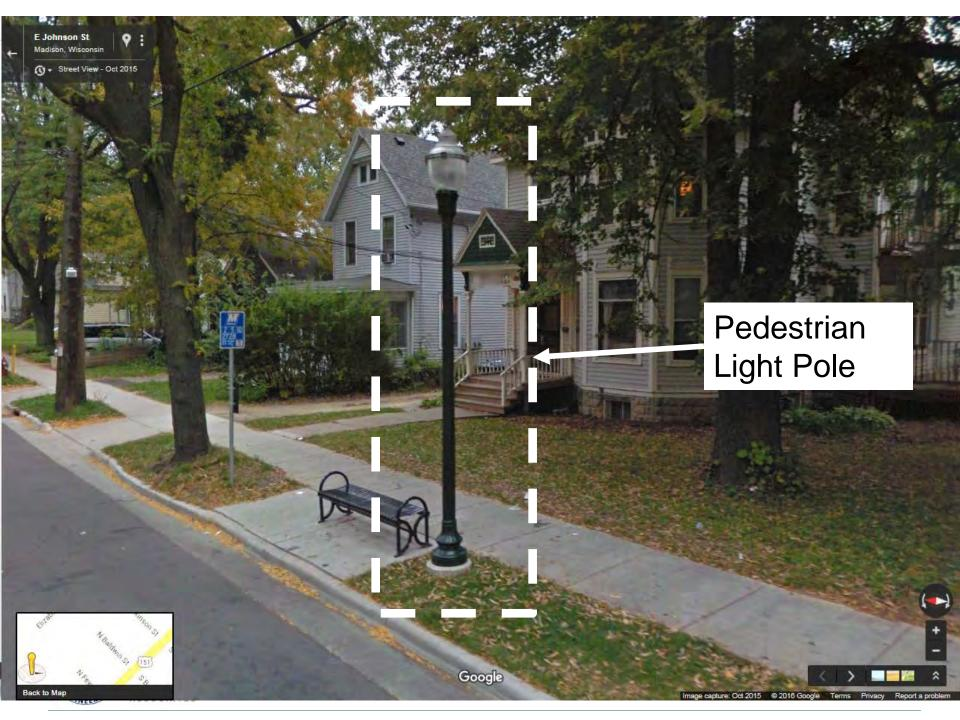
- E. Johnson Street will remain open to traffic during construction:
  - One travel lane in each direction.
  - Left-turn lanes at intersections (if space allows)
  - Sidewalk on one side of the roadway open at any given time.



### Lighting

 Combination of shorter pedestrian lights with taller "standard" light poles.





### Impacts to Park Spaces / Section 4(f) Resources & Historic Properties

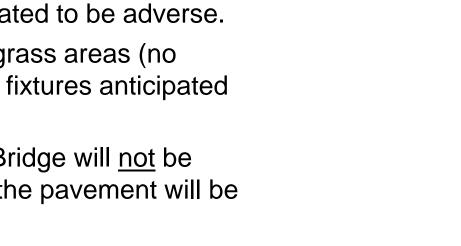
- Tenney Park/Yahara River Parkway
  - Public Park Space
  - On National Register of Historical Places
  - City of Madison Landmarks





# Impacts to Park Spaces / Section 4(f) Resources & Historic Properties

- Scope of Impacts Anticipated:
  - Anticipating impacts with temporary easements adjacent to Tenney Park and the Yahara River Parkway for path work and to match in construction.
    Impacts not anticipated to be adverse.
  - Grading limited to grass areas (no equipment or other fixtures anticipated to be impacted).
  - The Yahara River Bridge will not be reconstructed, but the pavement will be replaced.





### **Impacts to Historic Properties**

- 1429-1433 East Johnson Street
  - Eligible for National Register of Historical Places
  - No impacts anticipated.





#### **Anticipated Costs**

- Preliminary Roadway Cost of about \$5 Million.
  - Roadway partially funded with Federal funds.
  - Property owners adjacent to the project will be assessed for the local share per City policy.
- Preliminary Sanitary and Water Cost of about \$1 Million.
  - No Federal funds.
- Total Cost for Project is about \$6 Million.



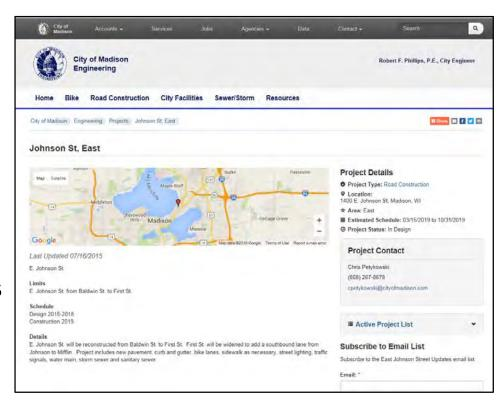
# Standard Assessment Policy for Projects with Federal Funding

- Assessment policy applies to all projects.
- Existing concrete curb & gutter, existing sidewalk & driveway aprons: Federal 60%, Owners 20%, City 20%
- Water, storm sewer and sanitary sewer main paid for by City, except:
  - Private storm connection 50% assessable
  - Sanitary lateral 75% City / 25% Property Owner
- Street lighting 60% Federal and 40% Property Owner.



#### Additional Information/Stay Up-to-Date

- Project Website
  - Project Contact Info.
  - PDF of this Presentation
  - PDF of Preliminary Plans
  - Sign-Up for Project Updates



http://www.cityofmadison.com/engineering/projects/johnson-st-east



# Questions

