

Bay Creek Improvements

Public Information Meeting
City of Madison Engineering Division
June 28, 2022 @ 6pm

Thank you for attending. We will begin shortly...



Meeting Technical Housekeeping

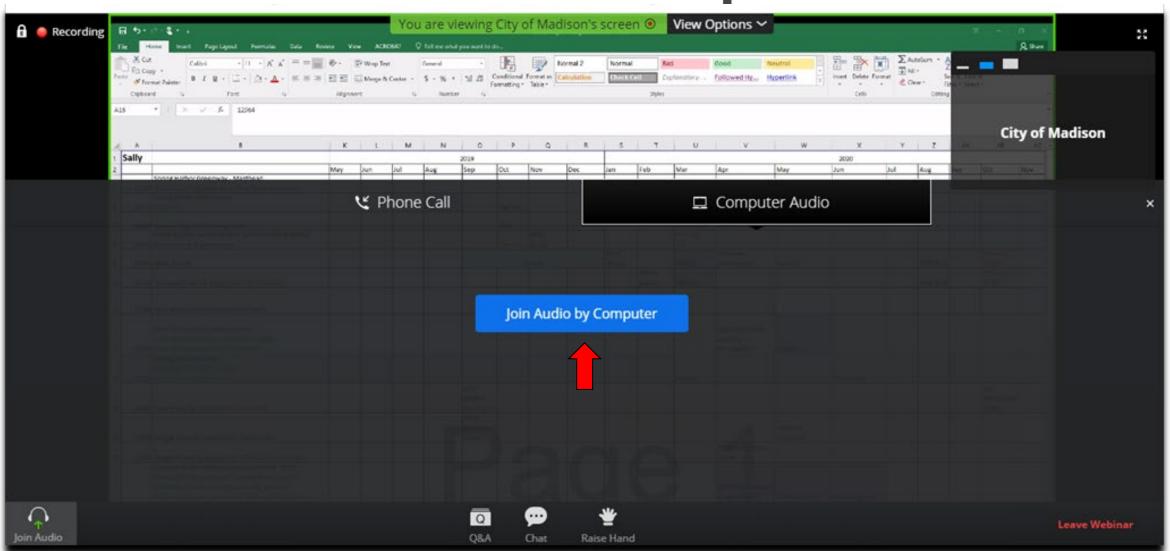
- This meeting will be <u>recorded</u> and posted to the project page.
- All attendees should be <u>muted</u> to keep background noise to a minimum.
- Use the <u>"chat"</u> button for technical issues with meeting to troubleshoot with staff to assist.
- Use the "Q and A" button to type questions about presentation. Questions will be answered live after the presentation.
- Inappropriate questions may be dismissed.
- Use the "raise your hand" button to verbally ask your question. You will be prompted to unmute when it is your turn.

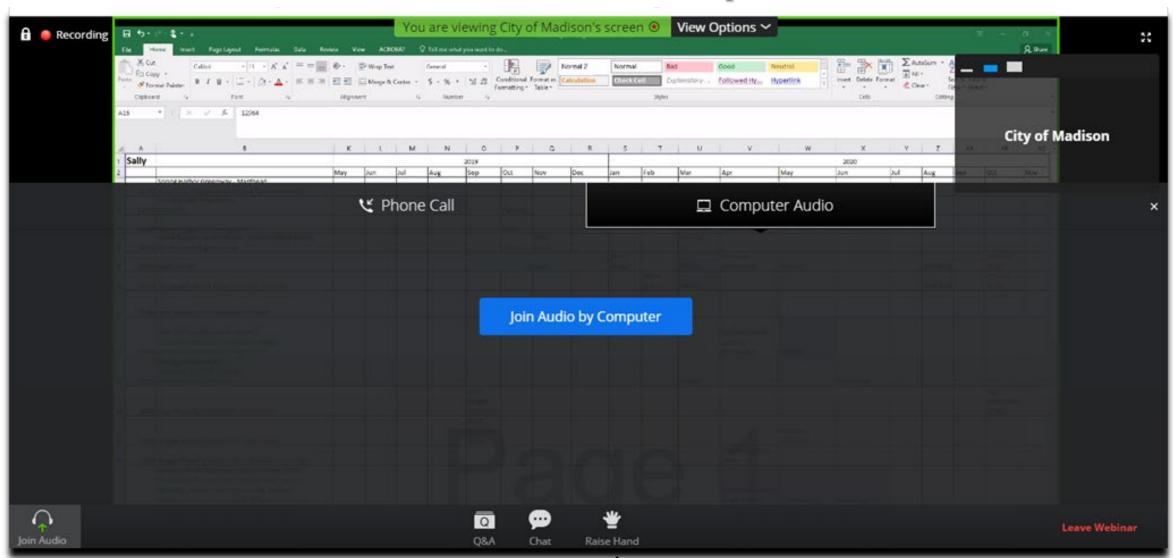


This meeting is being recorded. It is a public record subject to disclosure.

By continuing to be in the meeting, you are consenting to being recorded and consenting to this record being released to public record requestors.

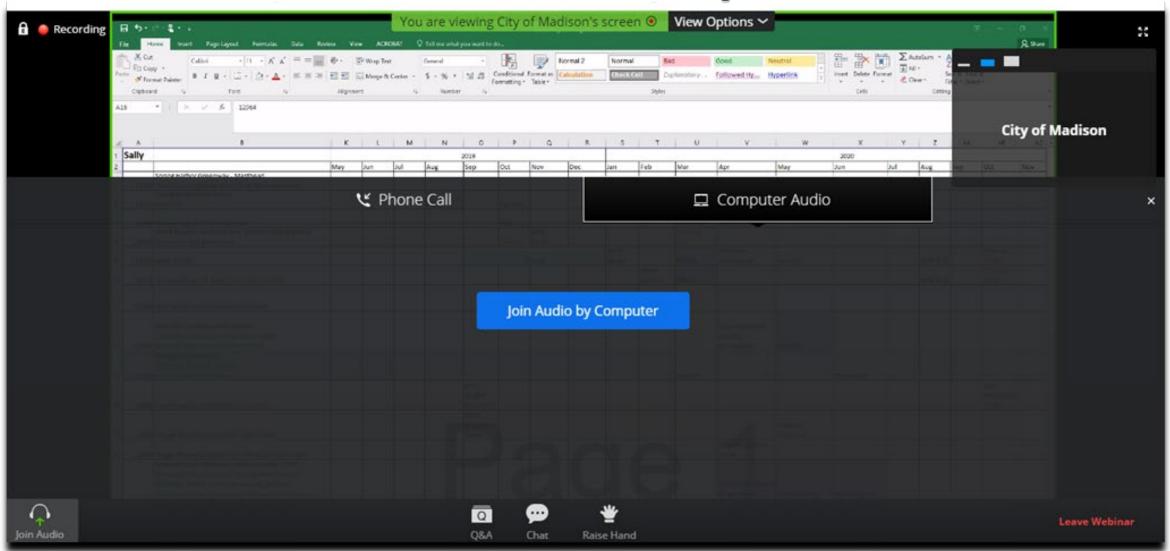






Raise your hand to be unmuted For comments or ask additional questions.

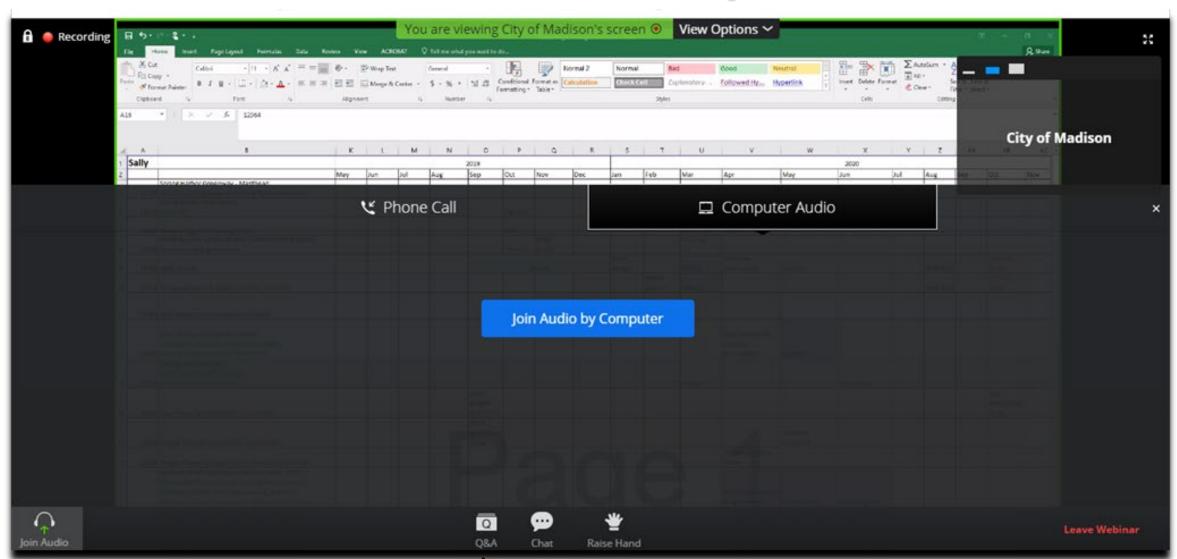




Use chat if you have technical issues or a question for the panelists

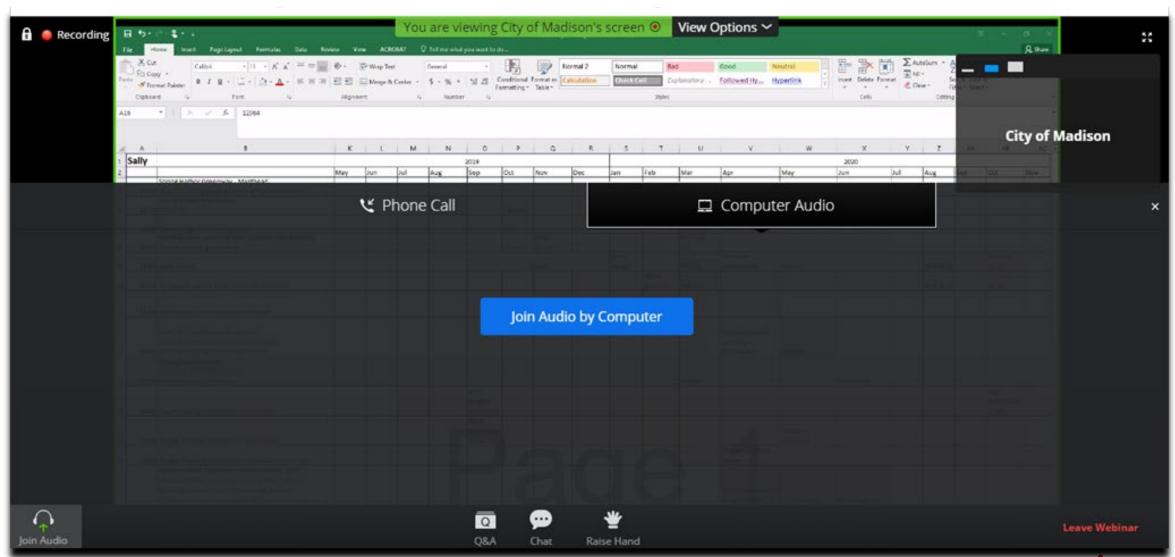






Use Q/A if you have questions. We will answer after the presentation





To leave the meeting click here



Presentation Outline

- South/West Shore Drive Bike Boulevard
 - Review Survey Results
 - Traffic Data
 - Potential Infrastructure Tests
- Bike Boulevard Extension
 - Van Deusen
 - Rowell
 - Lakeside Cycletrack Option & Impacts
- Lakeside Traffic Calming Review
- Q&A



South Shore & West Shore

- No longer have seasonal Shared Streets signs
- Ensure streets continues to be a safe bicycle route for all ages & abilities
 - The City is making improvements to our older bike boulevards as they are key links in the bike network
- Continue to build a well connected network for biking
 - W Main St Bike Boulevard will be connected across Proudfit to Brittingham Park Path
 - Proposed Lakeside to Rowell to Van Deusen Bike Boulevard connection to JND underpasses
 - Planned South Madison bike connections



Selecting an All Ages, Abilities Bike Facility

		R	oadway Context		All Ages & Abilities
	Target Motor Vehicle Speed	Target Motor Vehicle Volume (ADT)	Motor Vehicle Lanes	Key Operational Considerations	Bicycle Facility
	Any	Any		Any of the following: high curbside activity, frequent buses, motor vehicle congestion, or turning conflicts [‡]	Protected Bicycle Lane
	< 10 mph	Less relevant		Pedestrians share the roadway	Shared Street
			No centerline, or		
ı	≤ 20 mph	≤ 1,000 - 2,000	single lane one-way	< 50 motor vehicles per hour in the	Bicycle Boulevard
ı		≤ 500 − 1,500		peak direction at peak hour	
		≤ 1 ,500 − 3 ,000	Single lane each		Conventional or Buffered Bicycle Lane, or Protected Bicycle Lane
	≤ 25 mph	≤ 3,000 − 6,000	direction, or single lane one-way	Low curbside activity, or low congestion pressure	Buffered or Protected Bicycle Lane
		Greater than 6,000		oongostion pressure	
		Any	Multiple lanes per direction		Protected Bicycle Lane
			Single lane each direction	Low curbside activity, or low	Protected Bicycle Lane, or Reduce Speed
	Greater than 26 mph [†]	≤ 6,000	Multiple lanes per direction	congestion pressure	Protected Bicycle Lane, or Reduce to Single Lane & Reduce Speed
		Greater than 6,000	Any	Any	Protected Bicycle Lane
	natural corridors,	d access roadways, or geographic edge	Any	High pedestrian volume	Bike Path with Separate Walkway or Protected Bicycle Lane
	conditions with lir	mited conflicts		Low pedestrian volume	Shared-Use Path or Protected Bicycle Lane

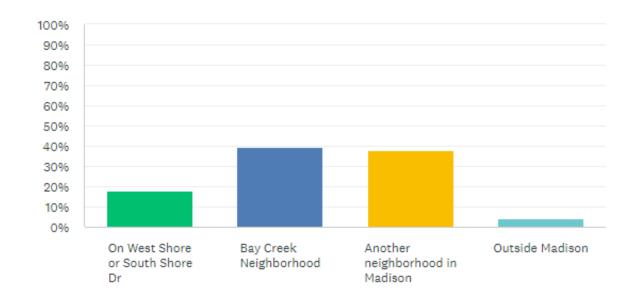
LESS COMFORTABLE MORE COMFORTABLE FAINTED BIKE LANE PAINT BUFFERED BIKE LANE MORE COMFORTABLE FOR COMFORTABLE FOR COMFORTABLE LOCAL STREET BIKE LANE PATHWAY PATHWAY



West Shore/South Shore Drive Survey

Where do you live? Please choose one.

Answered: 139 Skipped: 0

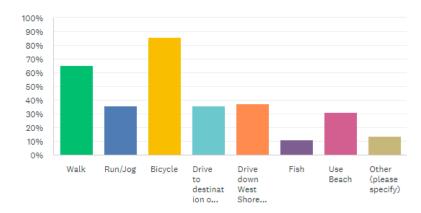




West Shore/South Shore Survey

How have you used West Shore and South Shore Dr in the last 2 years?

Answered: 139 Skipped: 0



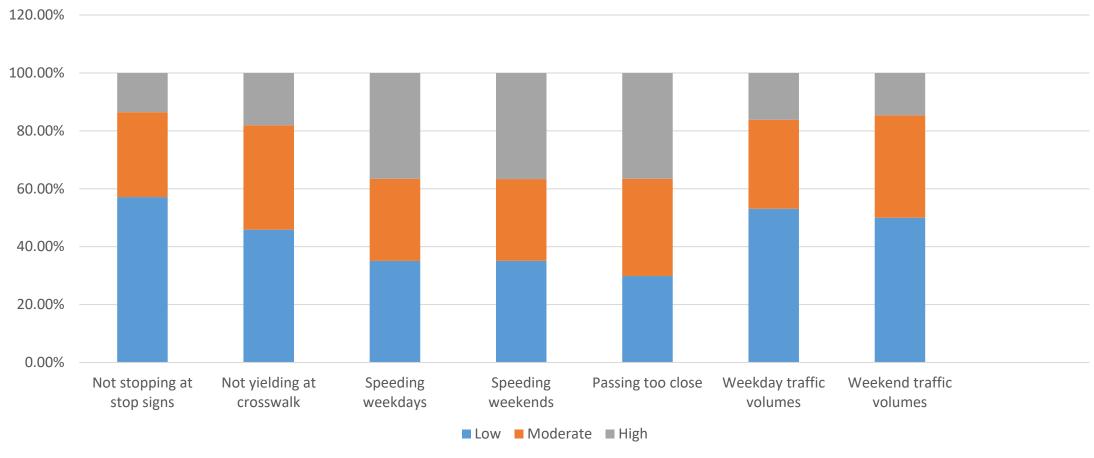
ANSWER CHOICES	▼ RESPONSES	•
▼ Walk	65.47%	91
▼ Run/Jog	35.97%	50
▼ Bicycle	85.61%	119
▼ Drive to destination on West Shore or South Shore Blvd	35.97%	50
▼ Drive down West Shore and South Shore without stopping	37.41%	52
▼ Fish	10.79%	15
▼ Use Beach	30.94%	43
▼ Other (please specify) Respons	es 13.67%	19
Total Respondents: 139		

Other

- Ice Skate
- Watersports
- Sit on benches
- For reaching Park St businesses
- Passenger in car
- Bird watching
- Enjoy the bay
- Live along bay



Traffic Safety Concerns





Additional Traffic Concerns

- Commuter traffic turning on via Hickory/Whittier to avoid Park St signals
- Parked cars can obscure oncoming bikes, make pulling out of driveways challenging
- Parked cars make road narrow/easier for bikes to be hit by people opening car door
- Concerns with traffic coming off Drake, Emerald, Erin
- People driving too often ignore signs/diverter on Gilson

- Closing road is an equity issue
- Reduced the number of people coming to fish & made street exclusionary
- Attention to W/S Shore is misplaced; other streets with bigger safety issues
- People don't understand how traffic calming works



Suggestions

- Restrict turns from 7-9 am on some streets
- Add a traffic diverter so can't drive entire length of street
- Remove parking restrictions
- Remove some parking to improve intersection/driveway visibility
- Seasonal curb bumpouts at intersections to slow traffic
- Improve connection to Park & W Washington
- Add sidewalk or path
- Add bike parking so easier to stop & enjoy area

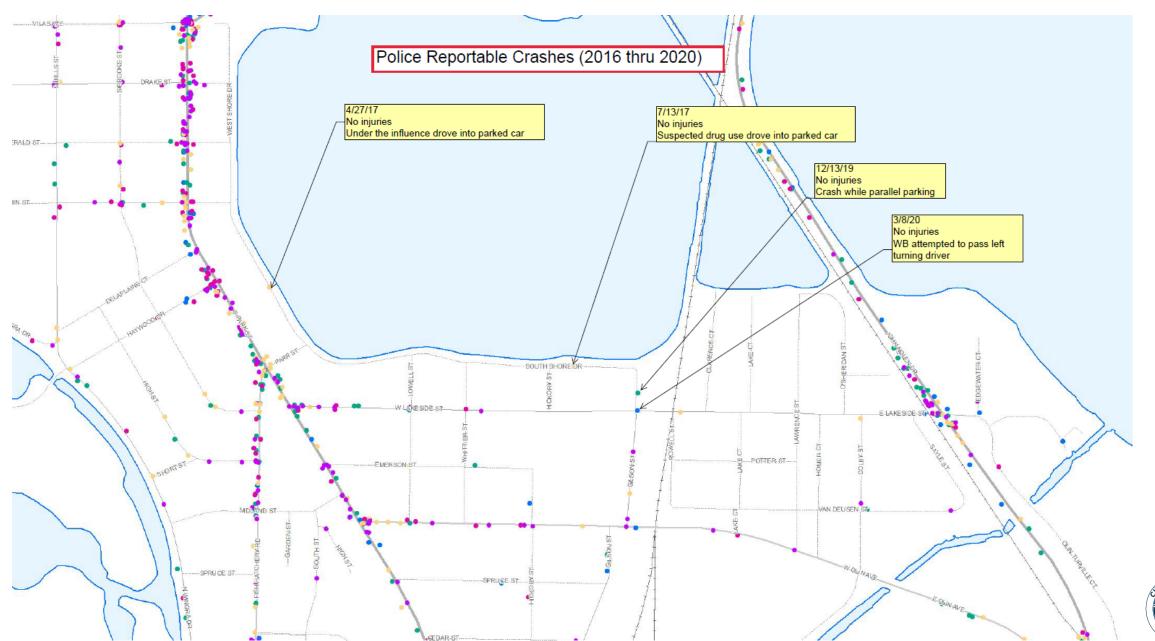
- More traffic calming such as speed humps, traffic circles or narrow one lane sections
- Improvements needed to Parr St as intersection is too busy—remove signal for Parr St and make it right turns only onto Park
- Improve crossing of Park at Haywood for walking/biking
- More stop signs
- Make street one-way for motor vehicles
- Have permanent Shared Street signs year round
- No Shared Streets signs
- Ask people to minimize walking in street
- No changes needed



Brittingham Park @ Monona Bay Bike Count Data

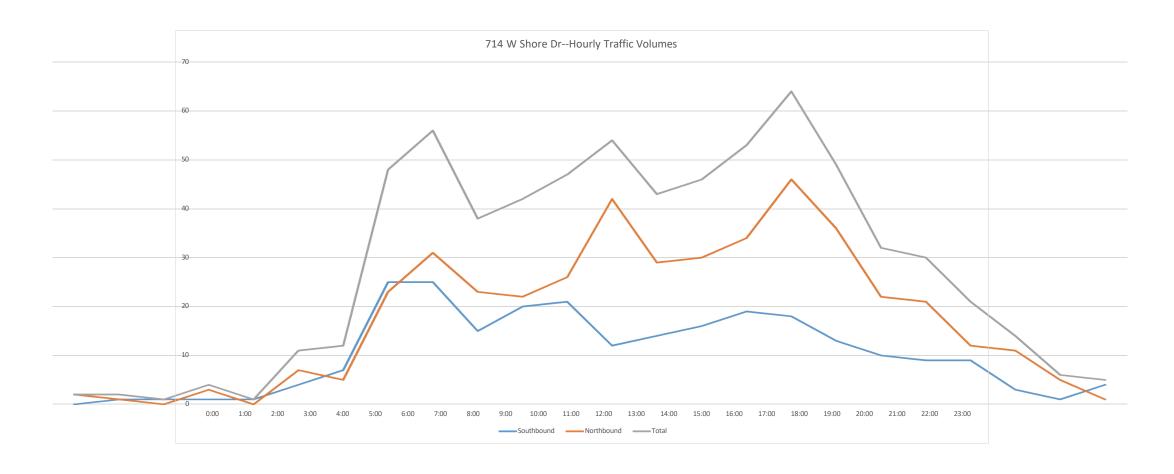
	Highest Ridership Day	Total Ridership for Week
April 5-11, 2021	677	2,654
May 3-9, 2021	531	2,621
June 21-27, 2021	804	3,750
July 12-18, 2021	862	4,626
Aug 9-15, 2021	865	4,115
Sept 6-12, 2021	988	5,060
Oct 4-10, 2021	761	3,378
Nov 1-6, 2021	443	2,174
Dec 6-12, 2021	146	738
Jan 10-16, 2022	100	422
Feb 7-13, 2022	106	518
March 14-20, 2022	613	1,923

West & South Shore Drive Crash Data





Hourly Traffic Volumes – 714 W Shore Dr



Speed Study Summary

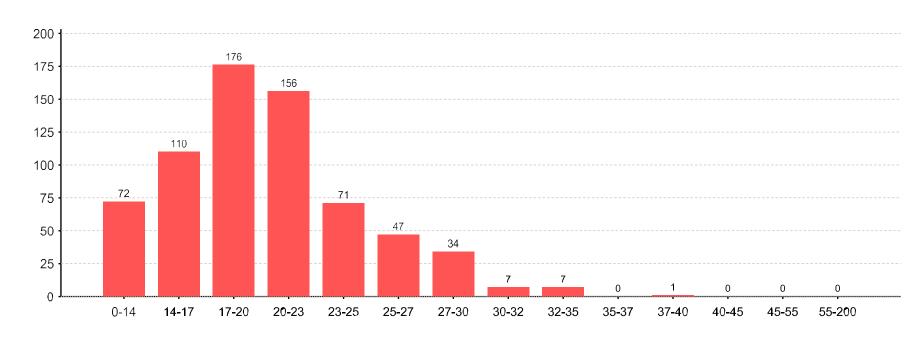
Site names: County: Funct Class: 9430

Urban

Location: WEST SHORE DR (ERIN ST & PARR ST)

Start Time Wednesday 22 June 2022 End Time Thursday 23 June 2022

Direction Road



Perce	entile S	Speed		Percent Above				
15th	15	MPH	Posted Speed	25	MPH	25 MPH	14.1	
50th	20	MPH	Average Speed	19	MPH	30 MPH	2.2	
85th	25	MPH	Pace		MPH	35 MPH	0.15	
95th	28	MPH				40 MPH	0	

Speed Study Summary

Site names: County: Funct Class:

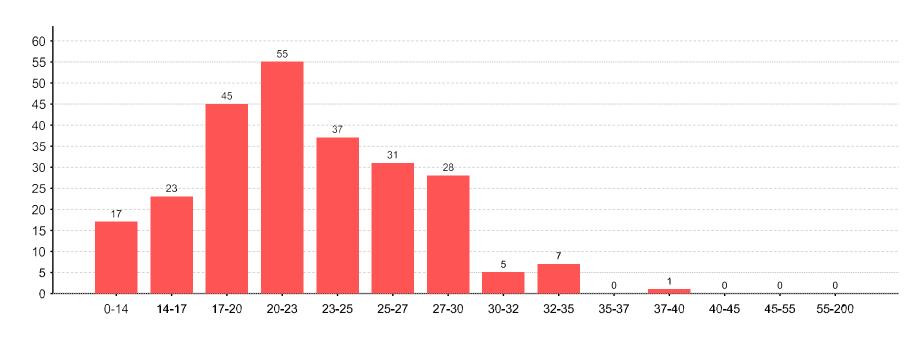
Location:

9430

Urban WEST SHORE DR (ERIN ST & PARR ST)

Start Time Wednesday 22 June 2022 End Time Thursday 23 June 2022

Direction East



Perce	entile S	Speed		Percent Above				
15th	17	MPH	Posted Speed	25	MPH	25 MPH	28.92	
50th	22	MPH	Average Speed	22	MPH	30 MPH	5.22	
85th	27	MPH	Pace		MPH	35 MPH	0.4	
95th	30	MPH				40 MPH	0	

Speed Study Summary

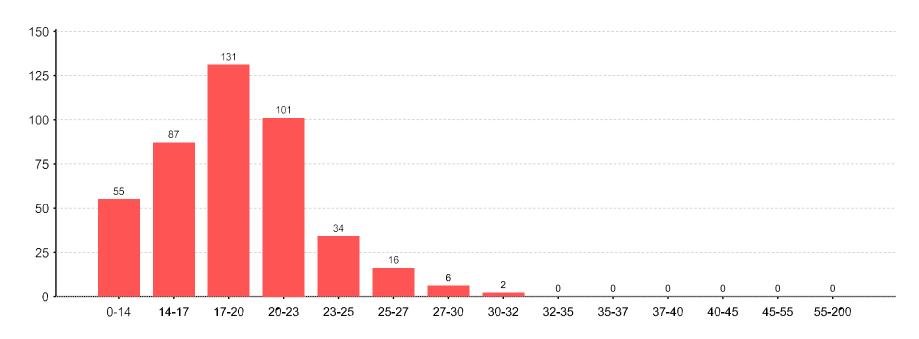
Site names: County: Funct Class: 9430

Urban

Location: WEST SHORE DR (ERIN ST & PARR ST)

Start Time Wednesday 22 June 2022 End Time Thursday 23 June 2022

Direction West



Perce	entile S	peed		Percent Above				
15th	14	MPH	Posted Speed	25	MPH	25 MPH	5.56	
50th	19	MPH	Average Speed	18	MPH	30 MPH	0.46	
85th	23	MPH	Pace		MPH	35 MPH	0	
95th	25	MPH				40 MPH	0	

Selecting an All Ages, Abilities Bike Facility

		R	oadway Context		All Ages & Abilities	
	Target Motor Vehicle Speed*	Target Motor Vehicle Volume (ADT)	Motor Vehicle Lanes	Key Operational Considerations	Bicycle Facility	
	Any	Any		Any of the following: high curbside activity, frequent buses, motor vehicle congestion, or turning conflicts [‡]	Protected Bicycle Lane	
	< 10 mph	Less relevant		Pedestrians share the roadway	Shared Street	
			No centerline, or			
	≤ 20 mph	≤ 1,000 – 2,000	single lane one-way	< 50 motor vehicles per hour in the	Bicycle Boulevard	
		≤ 500 – 1,500		peak direction at peak hour	Dioyolo Doulova, a	
		≤ 1,500 - 3,000	Single lane each		Conventional or Buffered Bicycle Lane, or Protected Bicycle Lane	
	≤ 25 mph	≤ 3,000 − 6,000	direction, or single lane one-way	Low curbside activity, or low congestion pressure	Buffered or Protected Bicycle Lane	
		Greater than 6,000		congestion pressure		
		Any	Multiple lanes per direction		Protected Bicycle Lane	
			Single lane each direction	Low curbside activity, or low	Protected Bicycle Lane, or Reduce Speed	
	Greater than 26 mph [†]	≤ 6,000	Multiple lanes per direction	congestion pressure	Protected Bicycle Lane, or Reduce to Single Lane & Reduce Speed	
		Greater than 6,000	Any	Any	Protected Bicycle Lane	
	natural corridors,	d access roadways, or geographic edge	Any	High pedestrian volume	Bike Path with Separate Walkway or Protected Bicycle Lane	
	conditions with lin	mited conflicts		Low pedestrian volume	Shared-Use Path or Protected Bicycle Lane	



Current Traffic Calming

Traffic Circle

• Emerald St

Speed Hump

- S of Erin St
- W of Lowell St
- Near Gilson St

Diverter

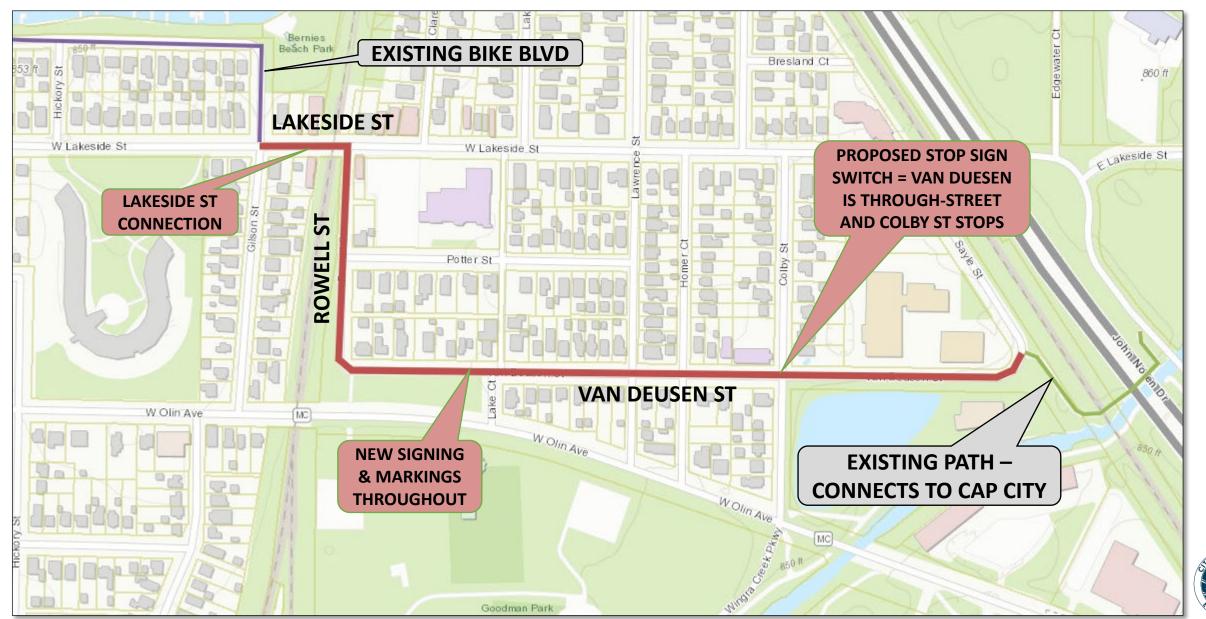
Gilson St at W Lakeside St



S Shore & W Shore Drive – Items for Discussion

- ➤ Mark 20 mph speed limit (coming soon)
- ➤ Other Options for Discussion
 - > Restrict parking further back from intersections to improve visibility
 - ➤ Additional Traffic Calming to support 20mph speed limit
 - > Erin St and/or Parr St to slow traffic entering from signalized intersections
 - ➤ Diverter at Parr: Continue to monitor traffic changes & revisit testing a diverter at Parr St if traffic increases above the 50 cars per hour in one direction

Proposed Bike Boulevard Extension Improvements





Van Deusen St – Recommendation/Discussion

- Change Stop Sign at Van Deusen & Colby to stop traffic on Colby
- Move signs at Sayle & Van Deusen to improve visibility of people exiting path
- Add crosswalk from path to sidewalk at Sayle & Van Deusen
- Potential to extend No Parking area near path
- Add typical bike boulevard signing and marking







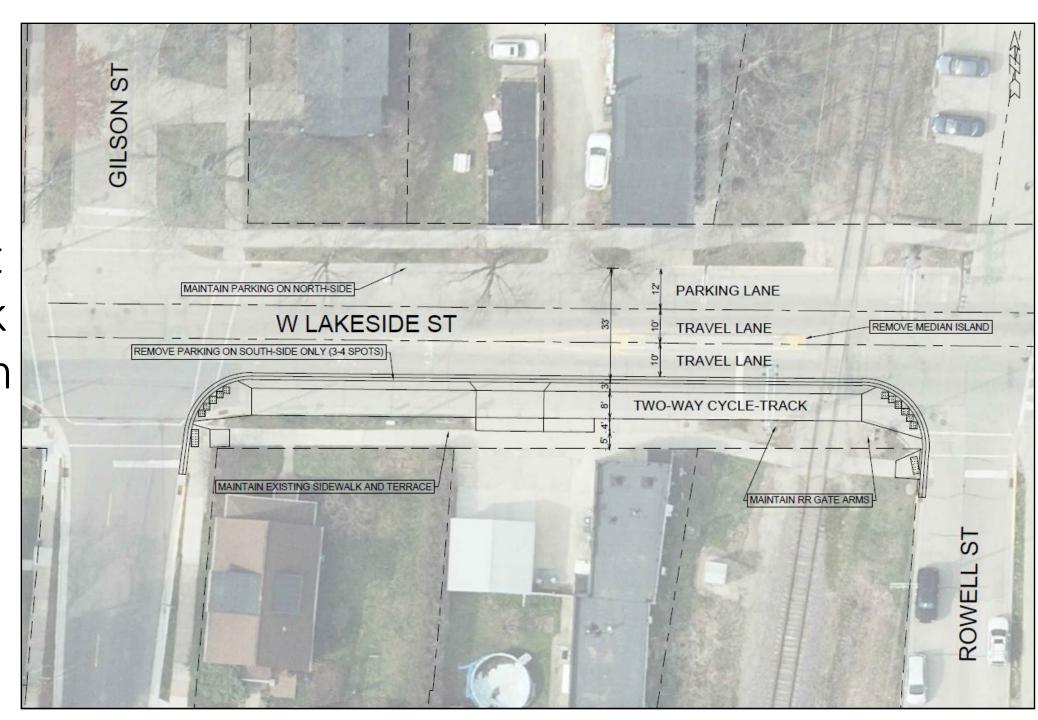




Rowell St – Recommendations/Discussion

- Improve crosswalk marking at Lakeside
- Add typical bike boulevard signing and marking
- Received suggestion to make changes to parking from Lakeside to Potter
 - Wednesdays has No Parking for part of day currently
 - Allow more room for cars passing people biking uphill
 - This segment has higher speeds already
 - Would need to review in Fall 2022 & work with school

Lakeside St Cycle-Track Connection

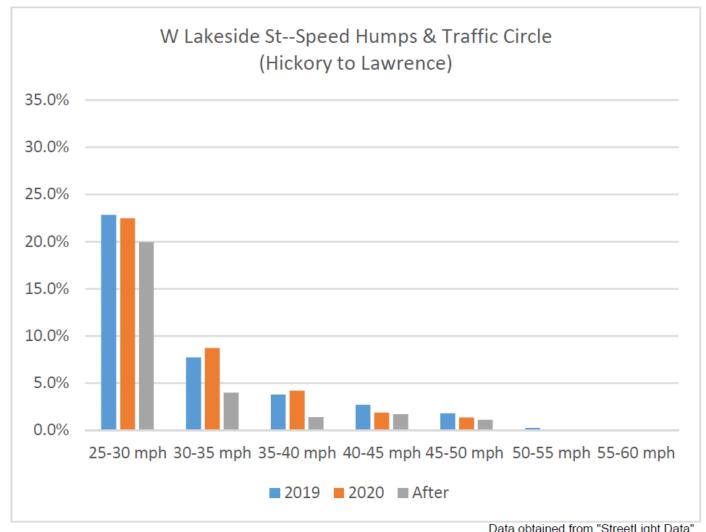


Lakeside Data - Before Traffic Calming project

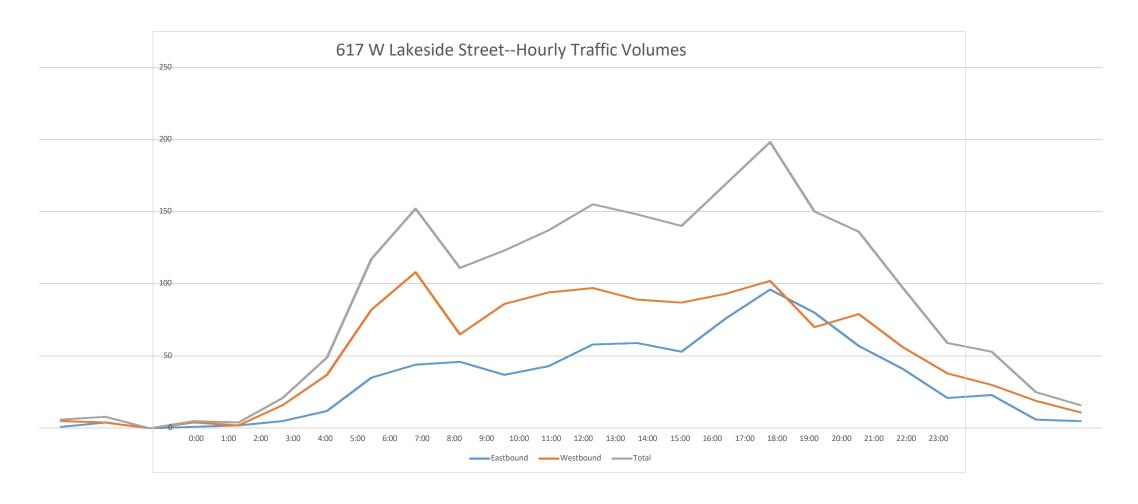
					Р	oints Crite	ria		
Rank			Study Location	Average Weekday Traffic	# over 30 mph	% over 30mph	# over 35 mph	# over 40 mph	
1	Wheeler Rd	2020	Sherman to Comanche	3,843	1,802	47%	1258	514	
2	Schroeder Rd	2020	Laurie to Rayovac	3,114	2,363	76%	1015	174	
3	N Sherman Ave	2020	Delaware to Mayfield	5,206	2,418	46%	1014	119	
4	Wheeler Rd	2020	School to Delaware	2,557	1,348	53%	883	437	
5	Williamsburg Way	2020	Danville	2,152	1,098	51%	660	269	
6	Troy Dr (E of 113)	2020	Gina Ct to Susan Ln	1,873	637	34%	406	178	
7	Swanton Rd	2019	Easley Ln to Hamlet Pl	6,532	2,200	34%	378	59	
8	Old Middleton Rd	2020	N Highlands to S Highlands	3,444	1,515	44%	269	35	
9	Hayes Rd	2020	4733 Hayes Rd (near Dawn Rd)	2,338	863	37%	265	69	
10	Forster Dr	2020	Novick Dr to Becker Dr	1,237	458	37%	257	100	
11	Piping Rock Rd	2020	Sunridge Park	844	320	38%	232	142	
12	Barton Rd	2020	Rae to Whitney	621	326	52%	204	125	
13	Rieder Rd	2020	Old Gate to Portage Rd	1,713	831	49%	172	27	
14	Walter St	2019	Dawes St to Richard St	4,325	1,026	24%	159	16	
15	Hammersley Rd	2020	Whitcomb to Reetz	2,218	909	41%	157	33	
16	W Lakeside St	2020	Hickory St to Gilson St	2,270	552	24%	140	32	Before Traffic C
			1						7



Lakeside St - Traffic Calming Review



Lakeside St – Hourly Traffic Volumes



Speed Study Summary

Site names: County: Funct Class:

End Time

Location:

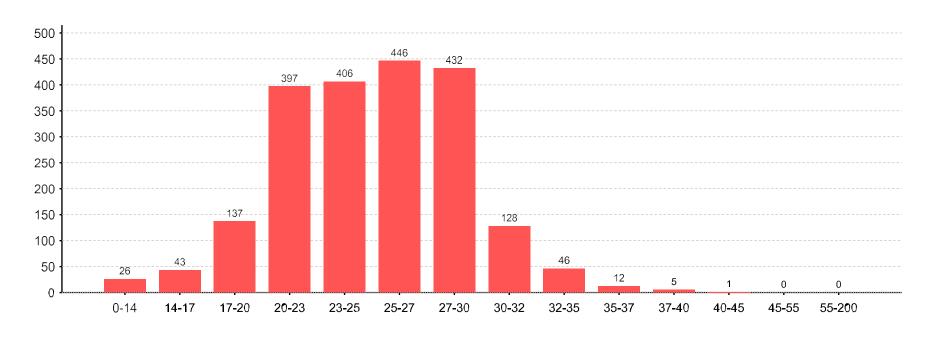
9431

Urban

W. LAKESIDE ST (WHITTIER ST & HICKORY ST)

Wednesday 22 June 2022 Thursday 23 June 2022

Direction Road



Perce	entile S	peed		Percent Above				
15th	21	MPH	Posted Speed	25	MPH	25 MPH	51.47	
50th	25	MPH	Average Speed	25	MPH	30 MPH	9.24	
85th	29	MPH	Pace		MPH	35 MPH	0.87	
95th	31	MPH				40 MPH	0.05	

Daily Factor Grp:

Axle Factor Grp:

Growth Factor Grp:

Speed Study Summary Seasonal Factor Grp:

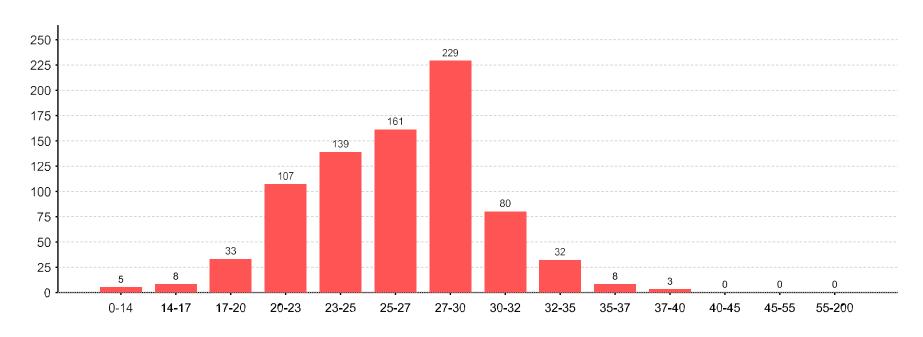
Site names: County: Funct Class: 9431

Urban

Location: W. LAKESIDE ST (WHITTIER ST & HICKORY ST)

Start Time Wednesday 22 June 2022 End Time Thursday 23 June 2022

Direction East



Perce	entile S	Speed		Percent Above				
15th	22	MPH	Posted Speed	25	MPH	25 MPH	63.73	
50th	26	MPH	Average Speed	26	MPH	30 MPH	15.28	
85th	30	MPH	Pace		MPH	35 MPH	1.37	
95th	32	MPH				40 MPH	0	

Created 06/28/2022 10:13 AM DS05S: Page 34 of 5

Speed Study Summary

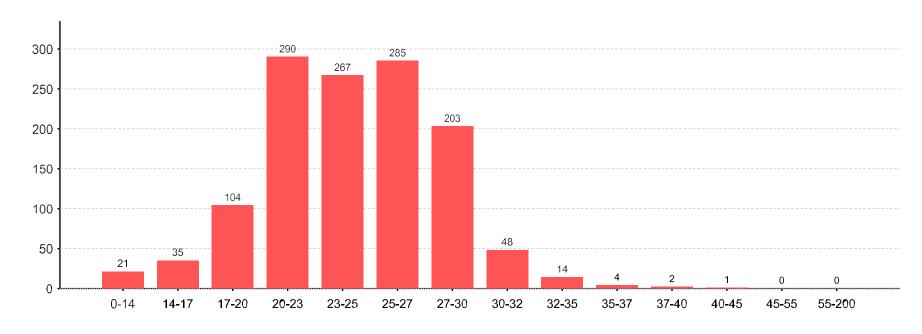
Site names: County: Funct Class: 9431

Urban

Location: W. LAKESIDE ST (WHITTIER ST & HICKORY ST)

Start Time Wednesday 22 June 2022 End Time Thursday 23 June 2022

Direction West



Perc	entile S	Speed		Percent Above				
15th	20	MPH	Posted Speed	25	MPH	25 MPH	43.72	
50th	24	MPH	Average Speed	24	MPH	30 MPH	5.42	
85th	28	MPH	Pace		MPH	35 MPH	0.55	
95th	30	MPH				40 MPH	0.08	

Project Schedule

- Van Deusen, Rowell, Lakeside
 - Tentatively planned for 2023
- West and South Shore
 - Speed limit reduction late 2023
 - Other To be determined based on input



Contact Information & Resources

- Engineering
 - Streets/Path Designer, Aaron Canton, 608-242-4763, acanton@cityofmadison.com
- Traffic Engineering
 - Pedestrian Bicycle Administrator, Renee Callaway, 608-266-6225, recallaway@cityofmadison.com
 - Traffic Engineer, Tom Mohr, 608-267-8725. tmohr@cityofmadison.com
- Project Website: https://www.cityofmadison.com/engineering/projects/bikeways-2022-path-resurfacings-bay-creek-bike-improvements
 - Sign-up for project email updates on the website
 - Updates on closures & work progress will be posted to the project website
 - Recording for this meeting will be posted on project webpage
- Facebook City of Madison Engineering
- Twitter @MadisonEngr
- Engineering Podcast: Everyday Engineering on iTunes, GooglePlay

